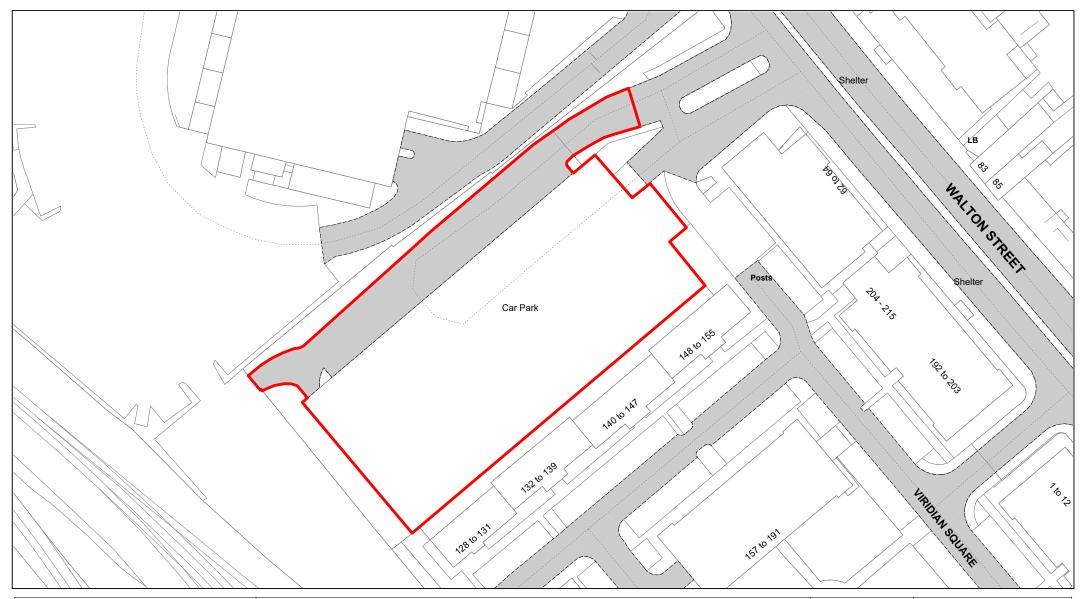




Upper Hundreds



| SCALE       | 1 : 750    |
|-------------|------------|
| DATE        | 19/02/2021 |
| DRAWING No. | 001        |
| DRAWN BY    | ВОМ        |
|             |            |

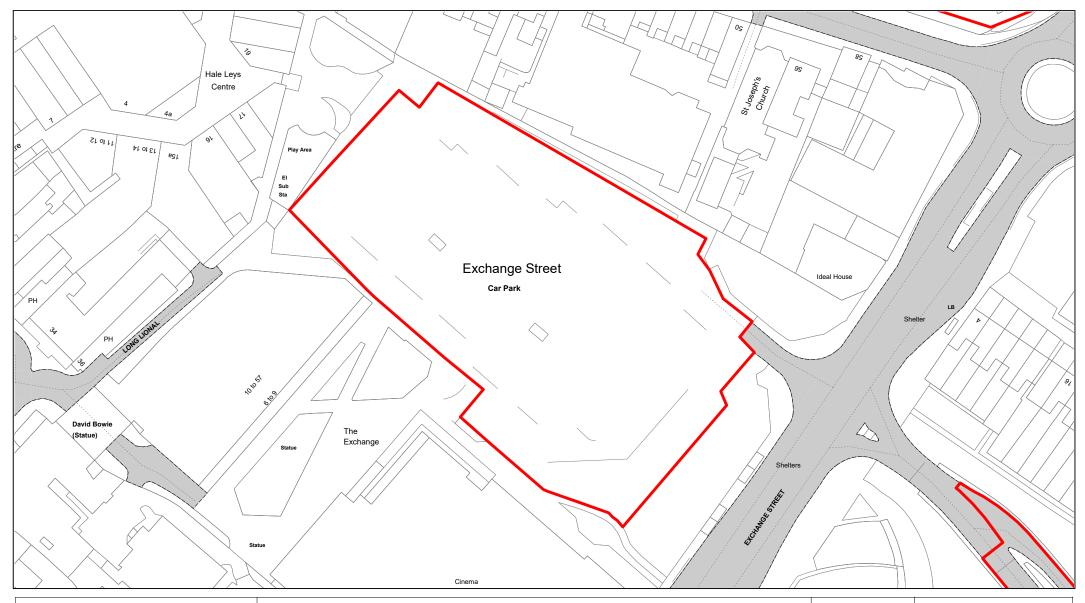




Walton Street



| SCALE       | 1 : 750    |
|-------------|------------|
| DATE        | 19/02/2021 |
| DRAWING No. | 002        |
| DRAWN BY    | ВОМ        |
|             |            |

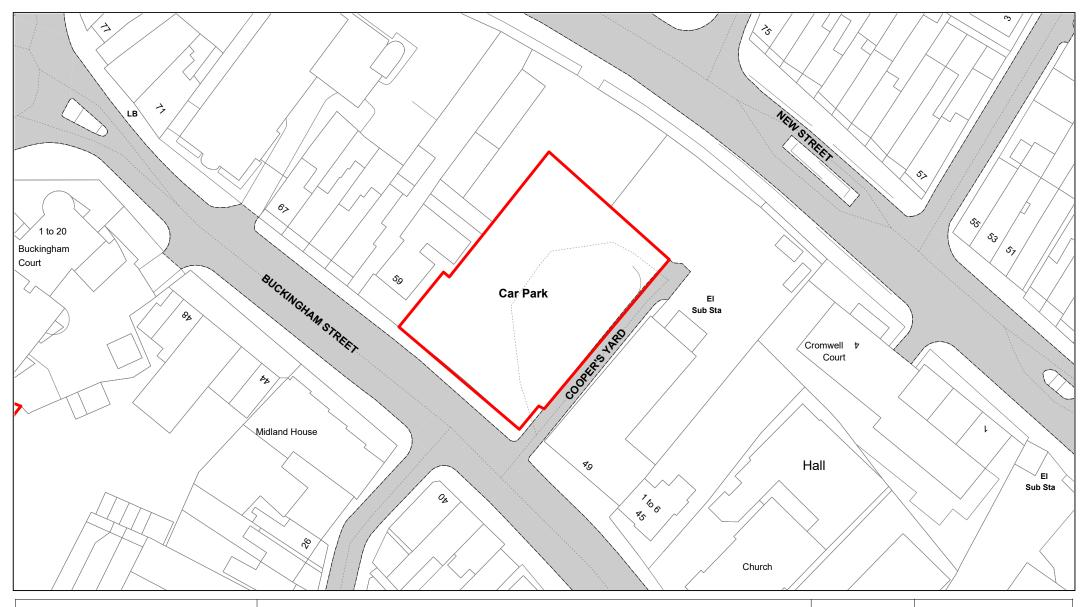




**Exchange Street** 



| SCALE       | 1 : 1000   |
|-------------|------------|
| DATE        | 19/02/2021 |
| DRAWING No. | 003        |
| DRAWN BY    | ВОМ        |
|             |            |





Buckingham Street (Coopers Yard)



| SCALE       | 1 : 750    |
|-------------|------------|
| DATE        | 19/02/2021 |
| DRAWING No. | 004        |
| DRAWN BY    | ВОМ        |
|             |            |

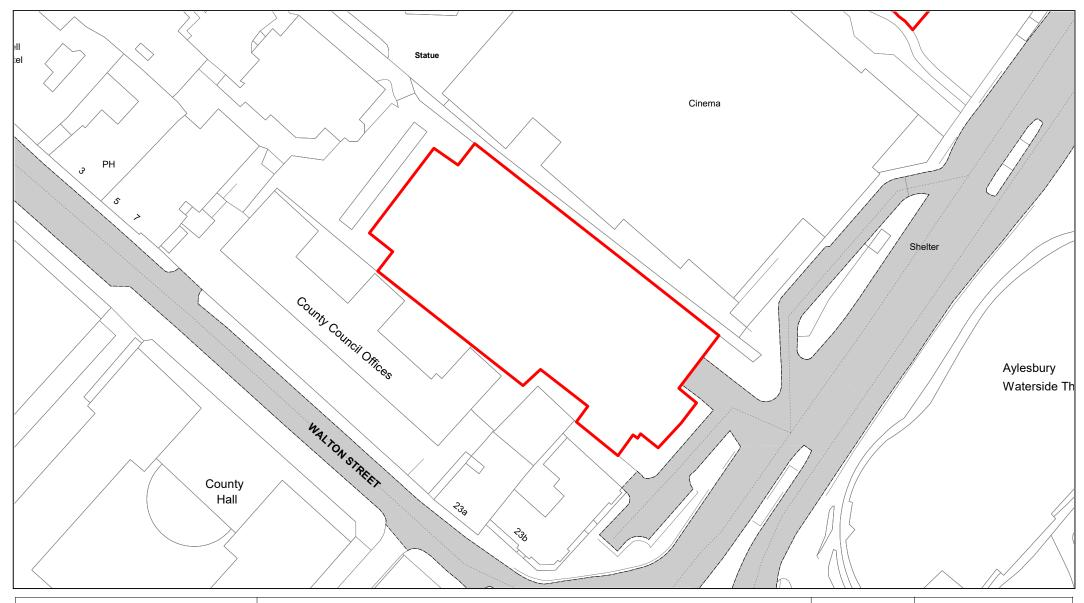




Waterside Public Levels 2 & 3 only



| SCALE       | 1 : 1000   |
|-------------|------------|
| DATE        | 19/02/2021 |
| DRAWING No. | 005        |
| DRAWN BY    | ВОМ        |
|             |            |

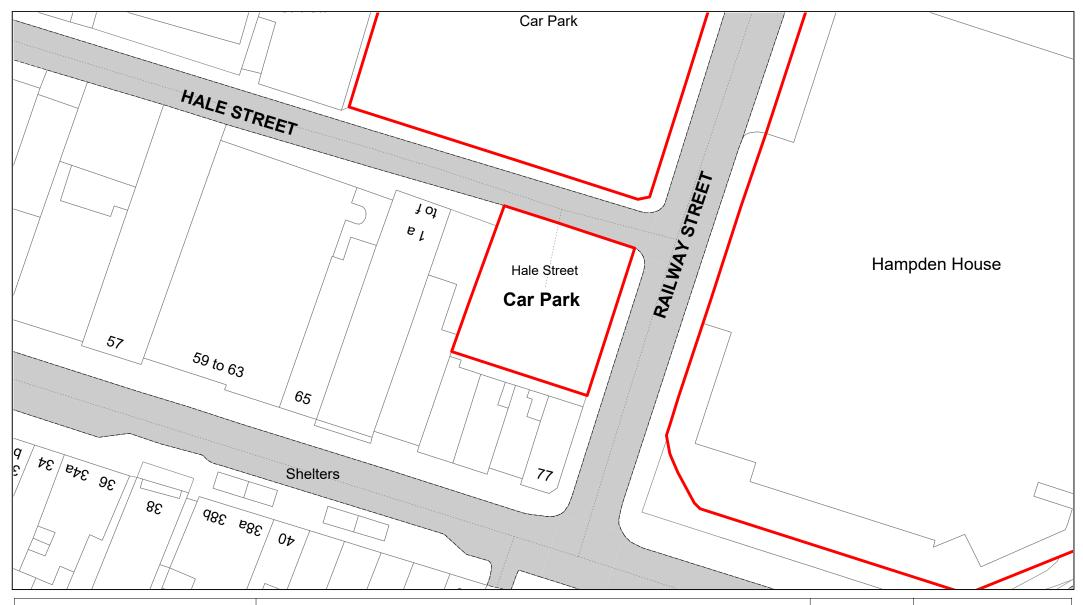




Waterside North



| SCALE       | 1 : 750    |
|-------------|------------|
| DATE        | 19/02/2021 |
| DRAWING No. | 006        |
| DRAWN BY    | ВОМ        |
|             |            |

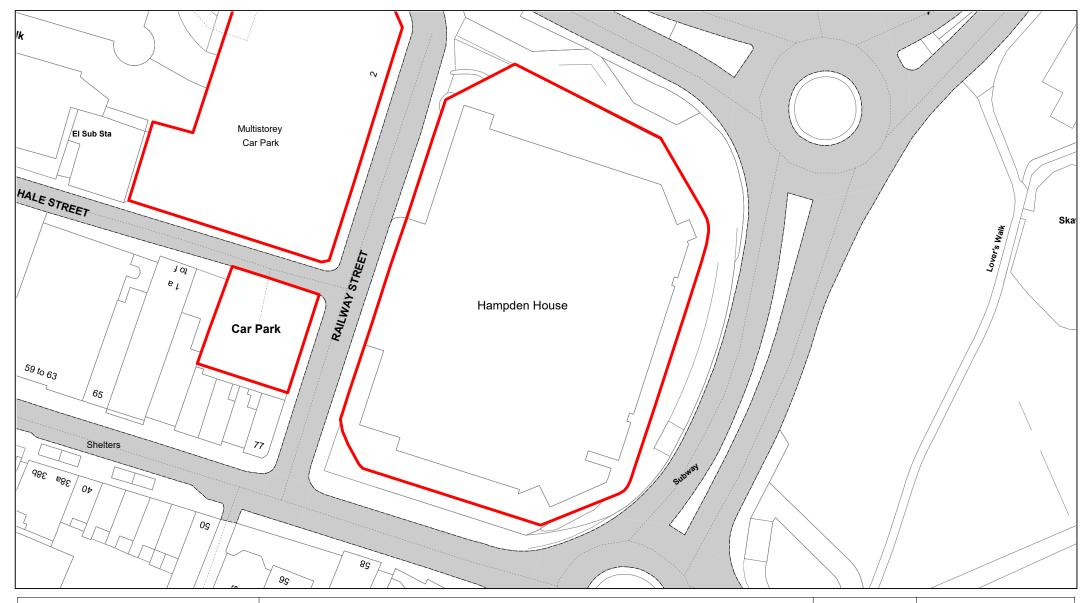




Hale Street



| SCALE       | 1 : 500    |
|-------------|------------|
| DATE        | 19/02/2021 |
| DRAWING No. | 007        |
| DRAWN BY    | ВОМ        |
|             |            |

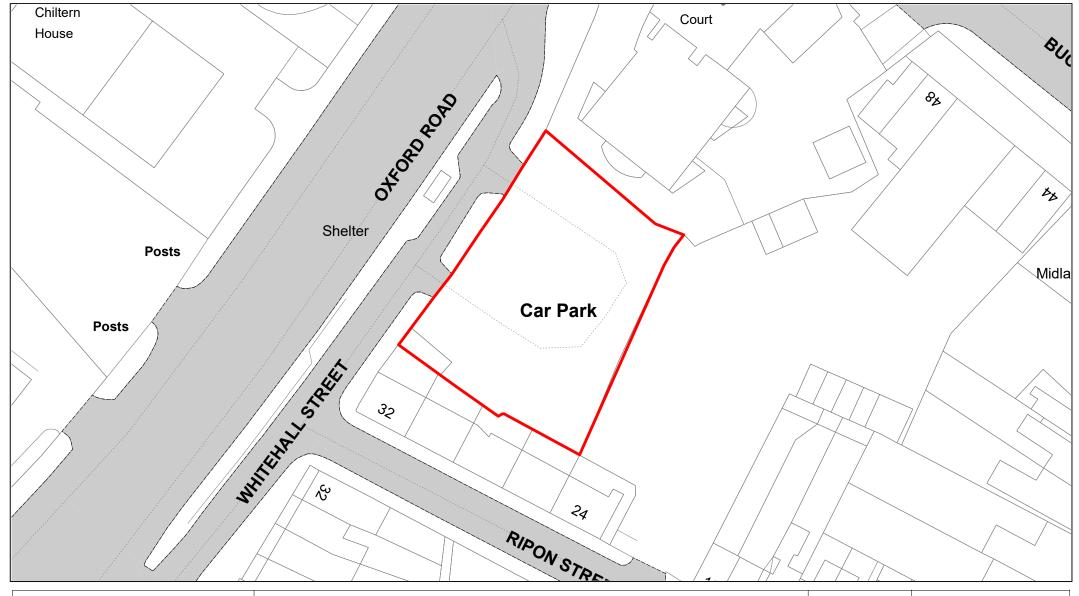




Hampden House



| SCALE       | 1 : 750    |
|-------------|------------|
| DATE        | 19/02/2021 |
| DRAWING No. | 008        |
| DRAWN BY    | ВОМ        |
|             |            |

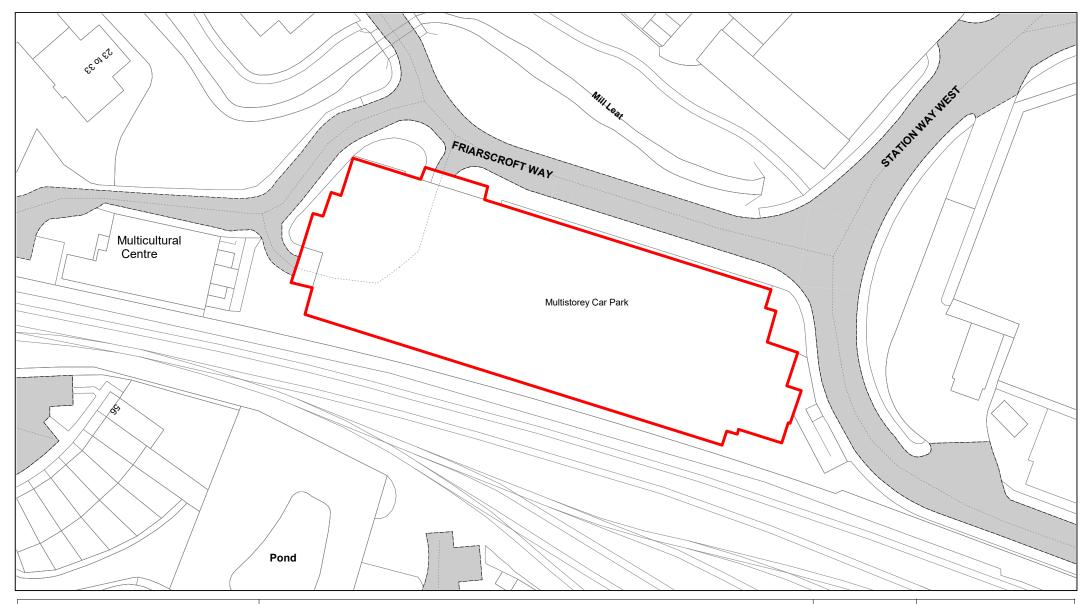




Whitehall Street



| SCALE       | 1 : 500    |
|-------------|------------|
| DATE        | 19/02/2021 |
| DRAWING No. | 009        |
| DRAWN BY    | ВОМ        |
|             |            |

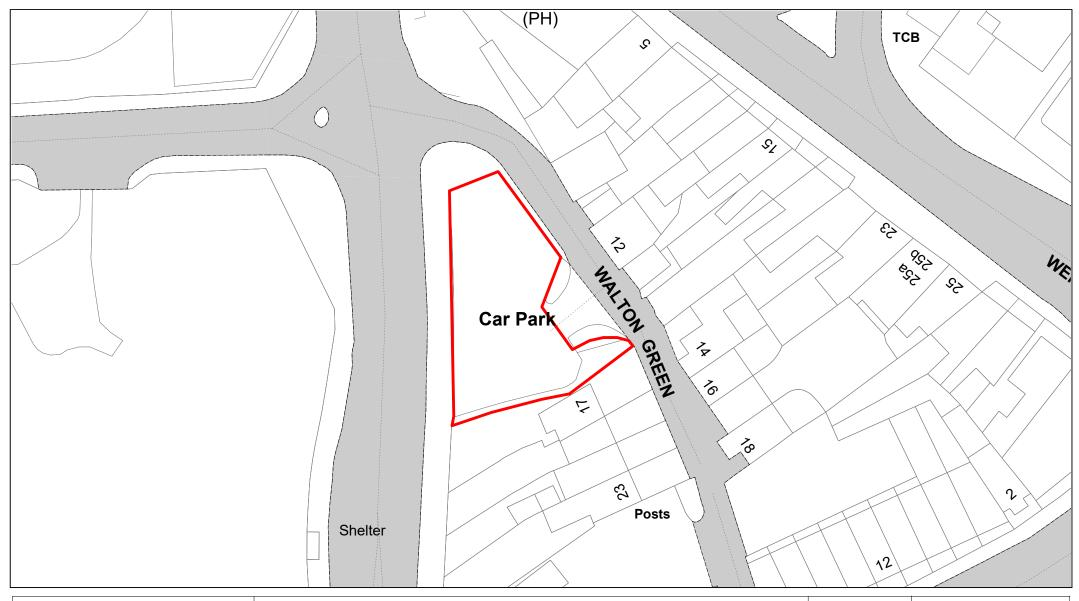




Friarscroft



| SCALE       | 1 : 750     |
|-------------|-------------|
| DATE        | T19/02/2021 |
| DRAWING No. | 010         |
| DRAWN BY    | ВОМ         |
|             |             |

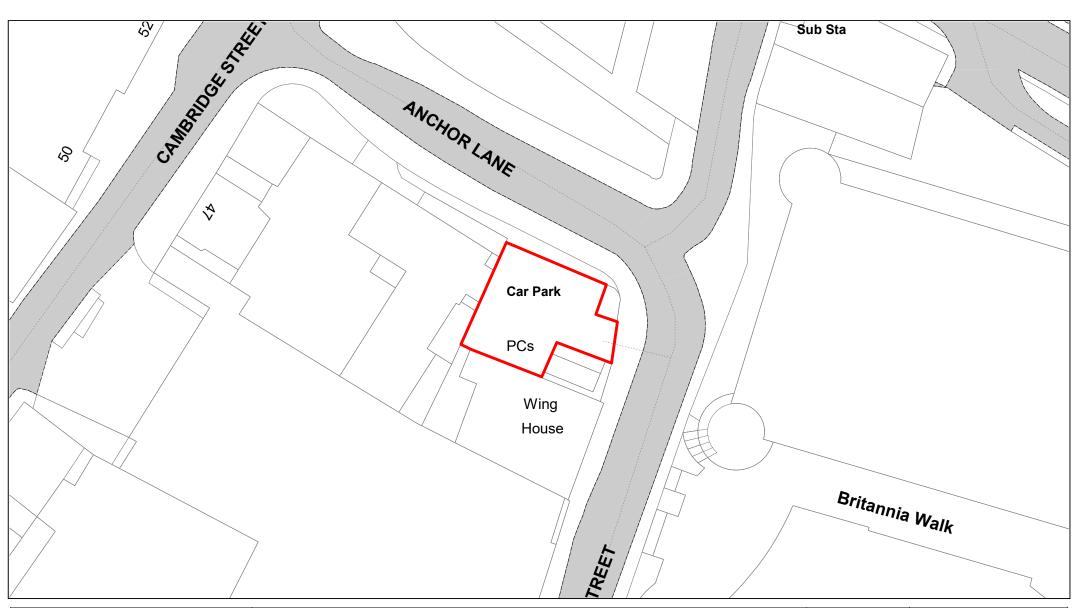




Walton Green



| SCALE       | 1 : 500    |
|-------------|------------|
| DATE        | 19/02/2021 |
| DRAWING No. | 011        |
| DRAWN BY    | ВОМ        |
|             |            |

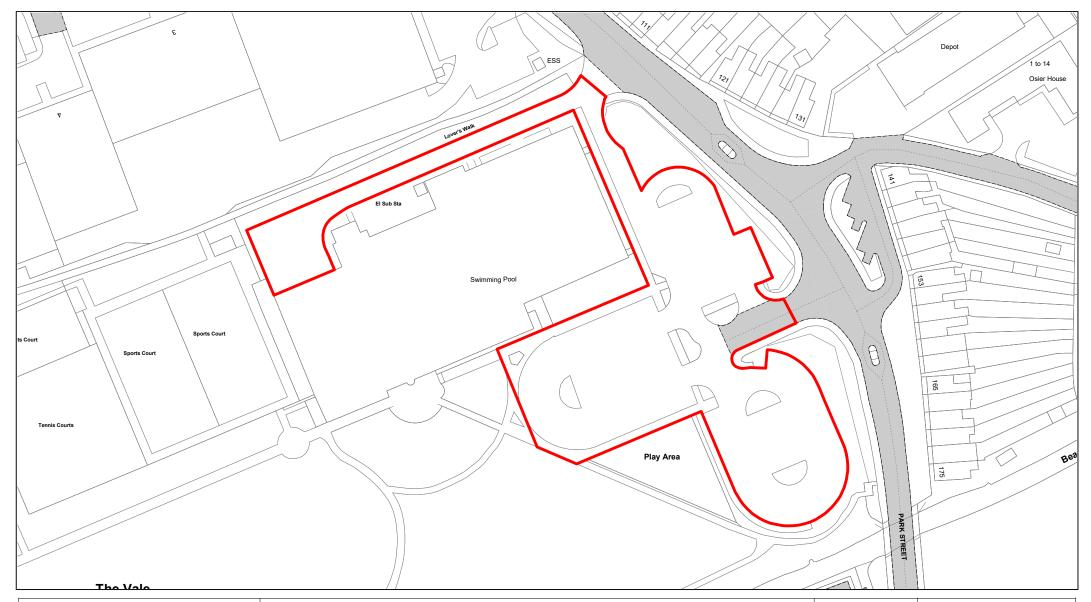




Anchor Lane



| SCALE       | 1 : 500    |
|-------------|------------|
| DATE        | 19/02/2021 |
| DRAWING No. | 012        |
| DRAWN BY    | ВОМ        |
|             |            |

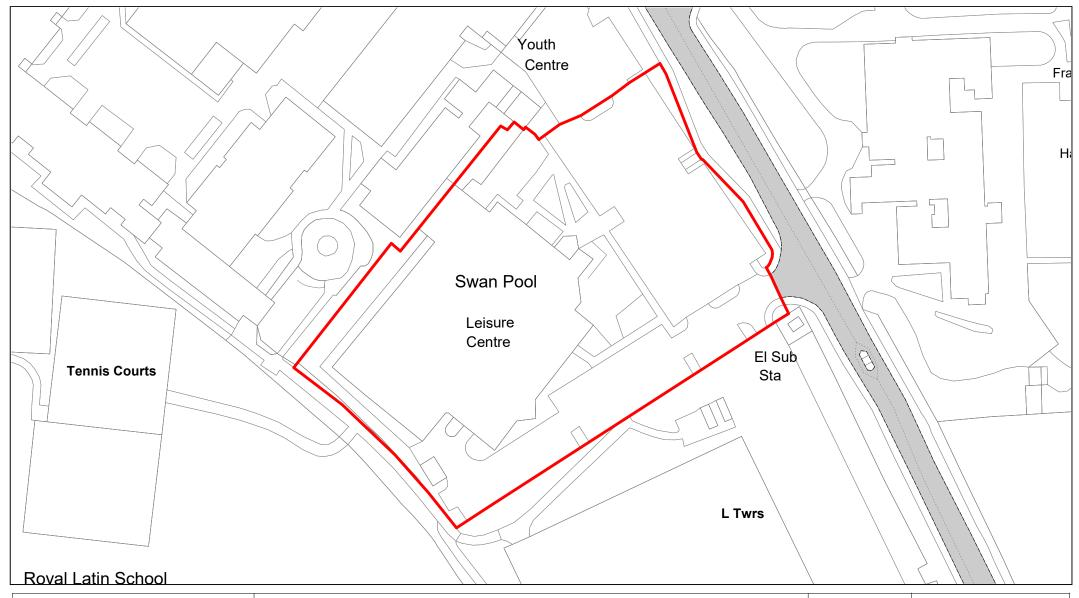




Aqua Vale



| SCALE       | 1 : 1000   |
|-------------|------------|
| DATE        | 19/02/2021 |
| DRAWING No. | 013        |
| DRAWN BY    | ВОМ        |
|             |            |

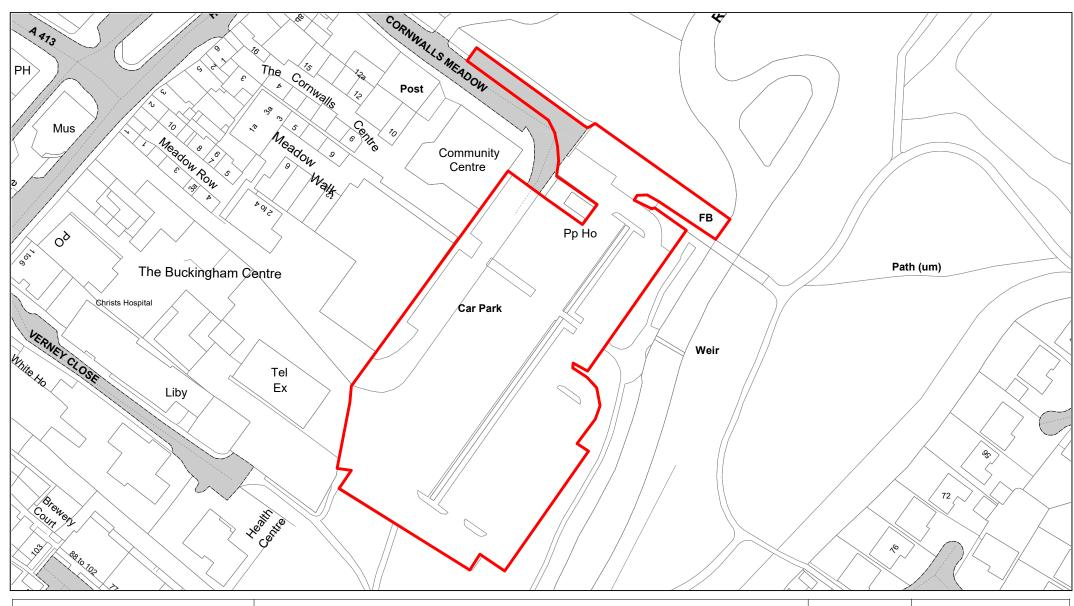




Swan Pool Leisure Centre



| SCALE       | 1 : 1000   |
|-------------|------------|
| DATE        | 19/02/2021 |
| DRAWING No. | 014        |
| DRAWN BY    | ВОМ        |
|             |            |

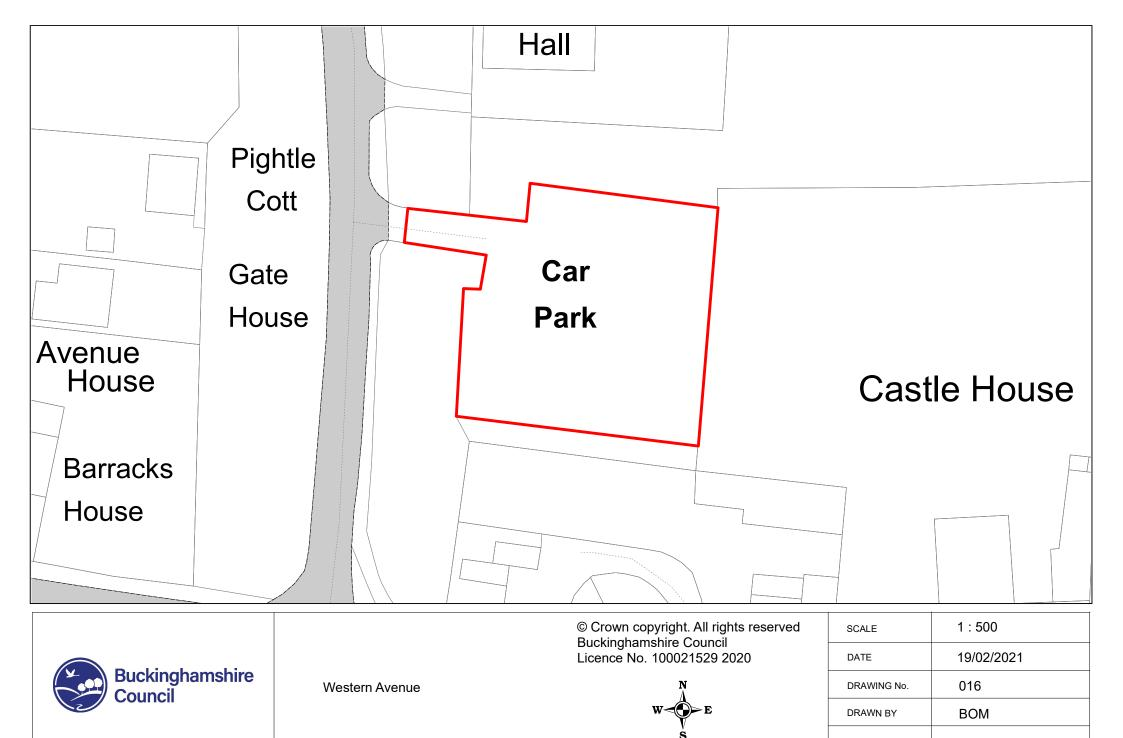


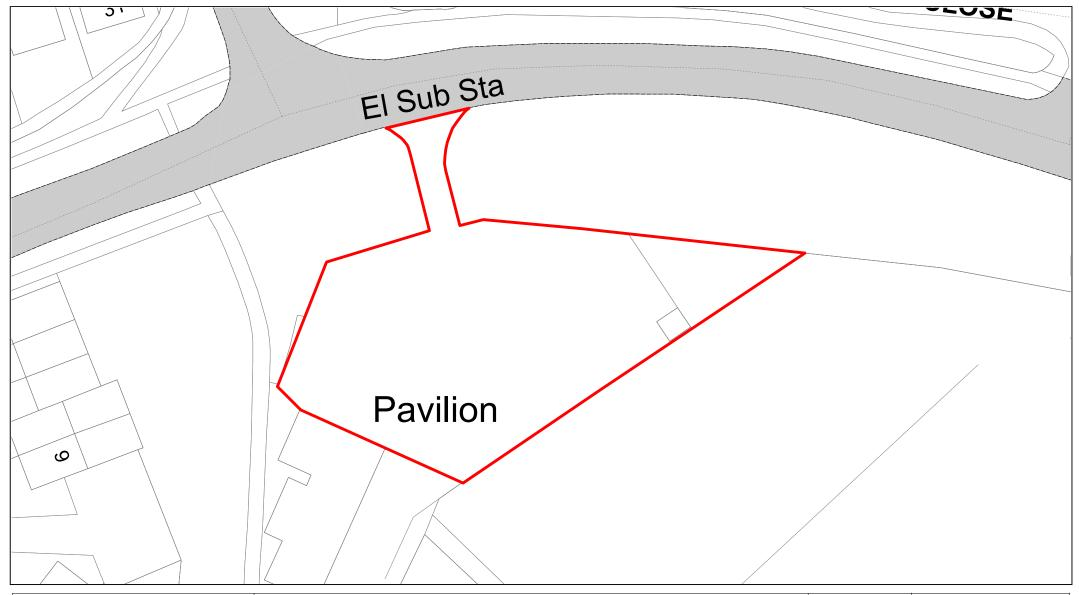


Cornwall's Meadow



| SCALE       | 1 : 1250   |
|-------------|------------|
| DATE        | 19/02/2021 |
| DRAWING No. | 015        |
| DRAWN BY    | вом        |
|             |            |



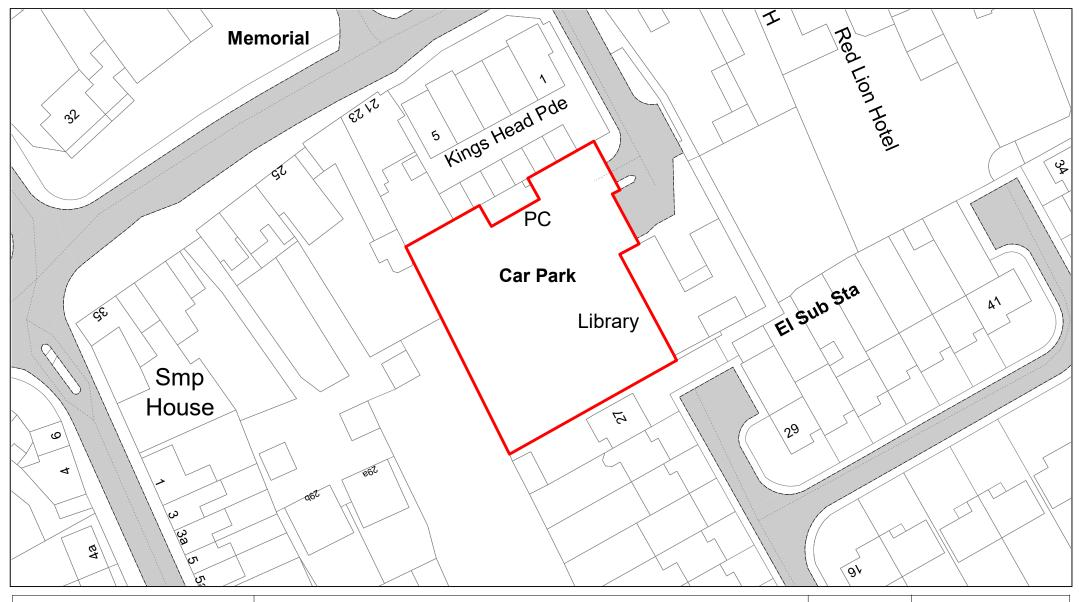




Stratford Fields



| SCALE       | 1 : 500    |
|-------------|------------|
| DATE        | 19/02/2021 |
| DRAWING No. | 017        |
| DRAWN BY    | ВОМ        |
|             |            |

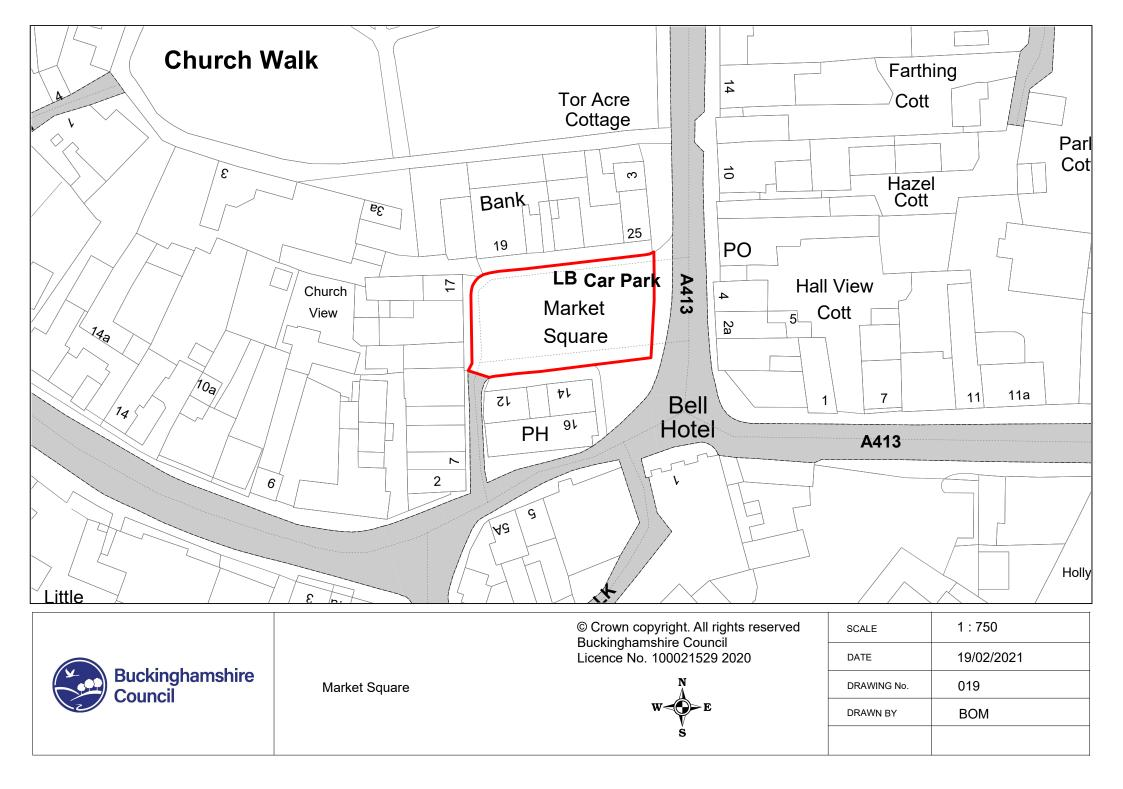


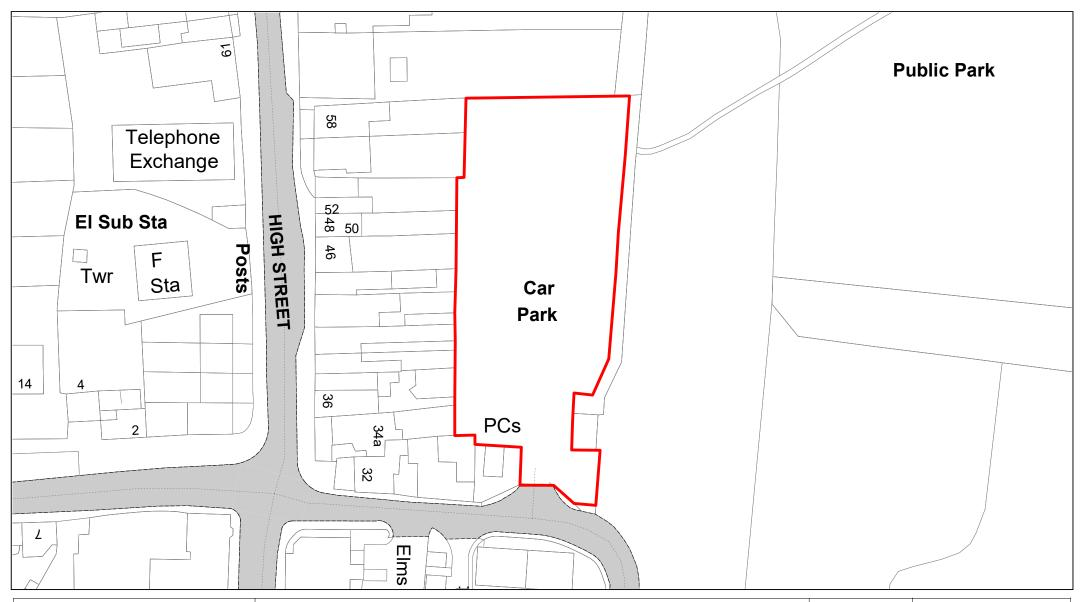


Wendover Library



| SCALE       | 1 : 750    |
|-------------|------------|
| DATE        | 19/02/2021 |
| DRAWING No. | 018        |
| DRAWN BY    | ВОМ        |
|             |            |



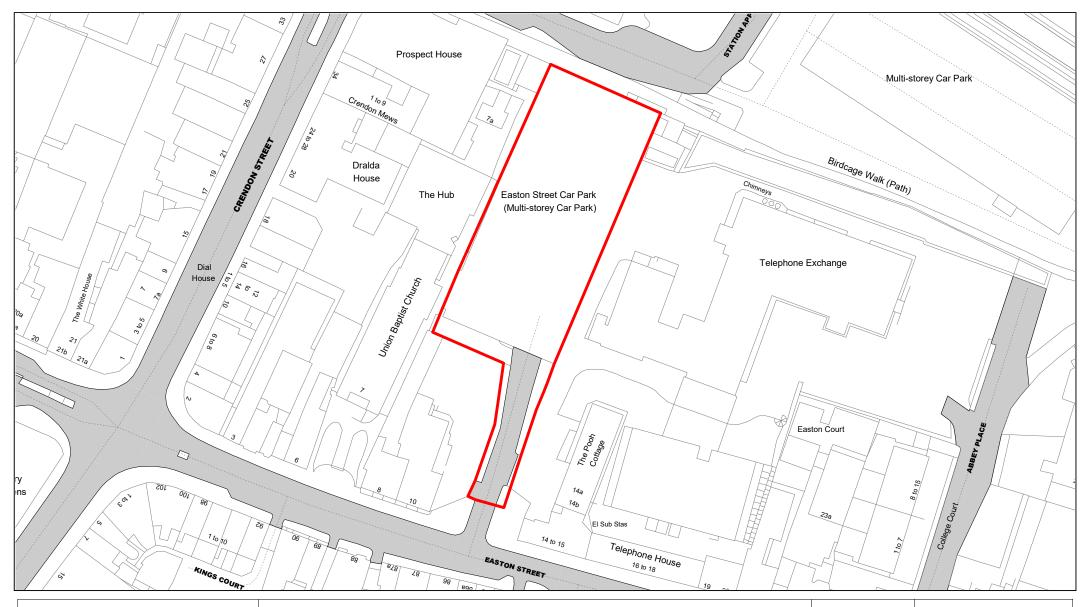




Greyhound Lane



| SCALE       | 1 : 750    |
|-------------|------------|
| DATE        | 19/02/2021 |
| DRAWING No. | 020        |
| DRAWN BY    | вом        |
|             |            |

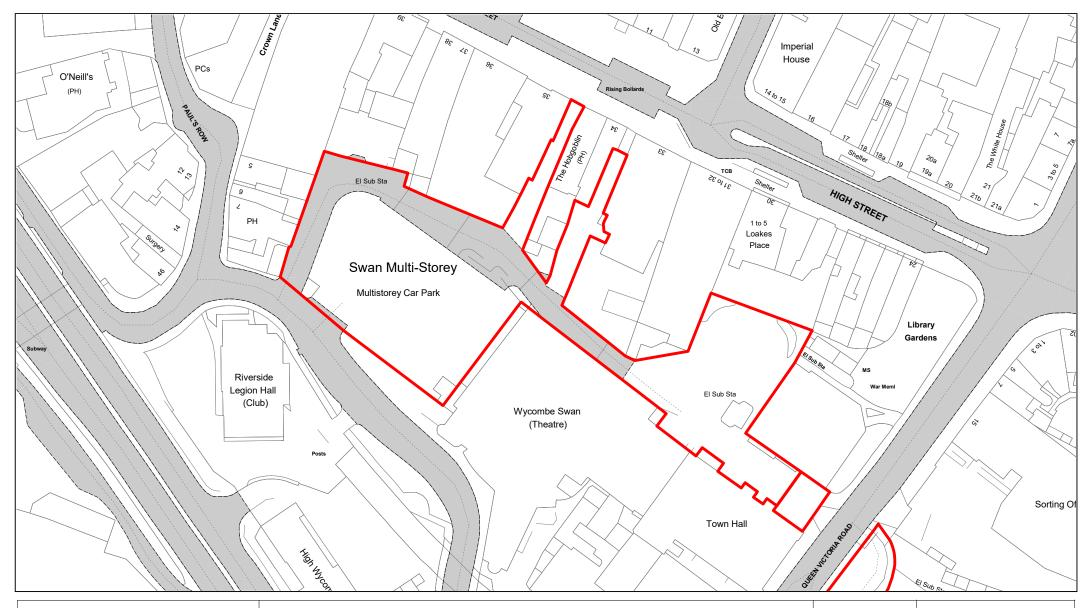




Easton Street



| SCALE       | 1 : 1000 |
|-------------|----------|
| DATE        | TBC      |
| DRAWING No. | 021      |
| DRAWN BY    | IWT      |
|             |          |

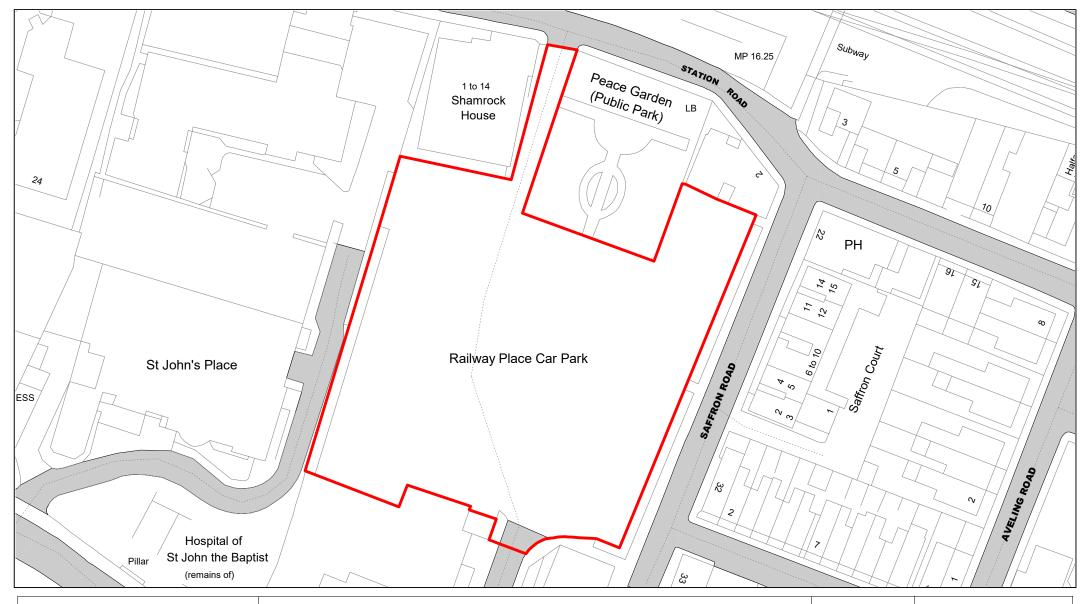




Swan Multi-Storey



| SCALE       | 1 : 1000   |
|-------------|------------|
| DATE        | 19/02/2021 |
| DRAWING No. | 022        |
| DRAWN BY    | ВОМ        |
|             |            |

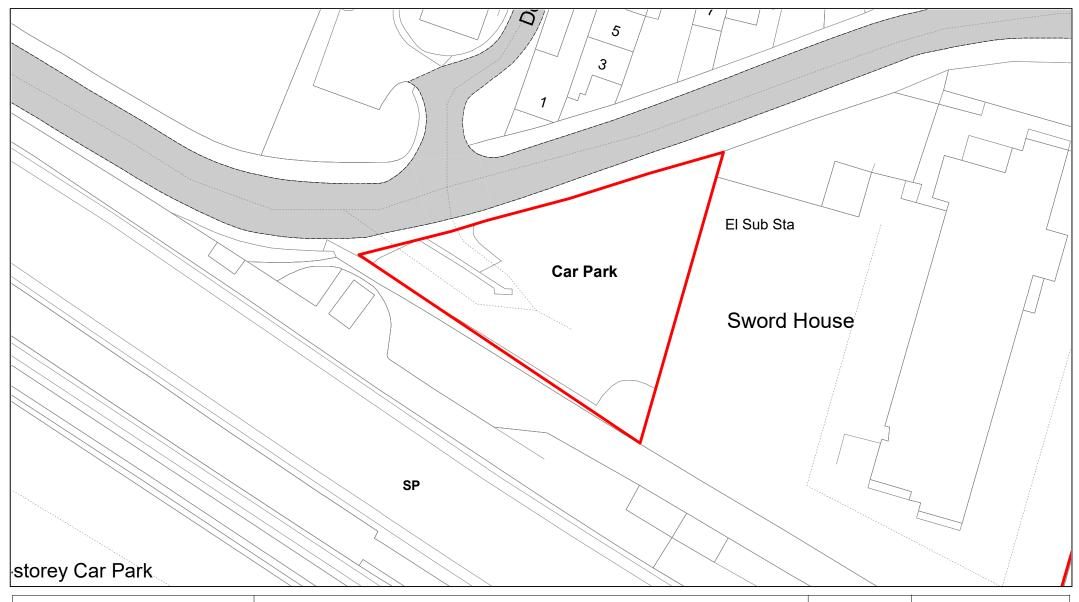




Railway Place



| SCALE       | 1 : 750 |
|-------------|---------|
| DATE        | TBC     |
| DRAWING No. | 023     |
| DRAWN BY    | IWT     |
|             |         |

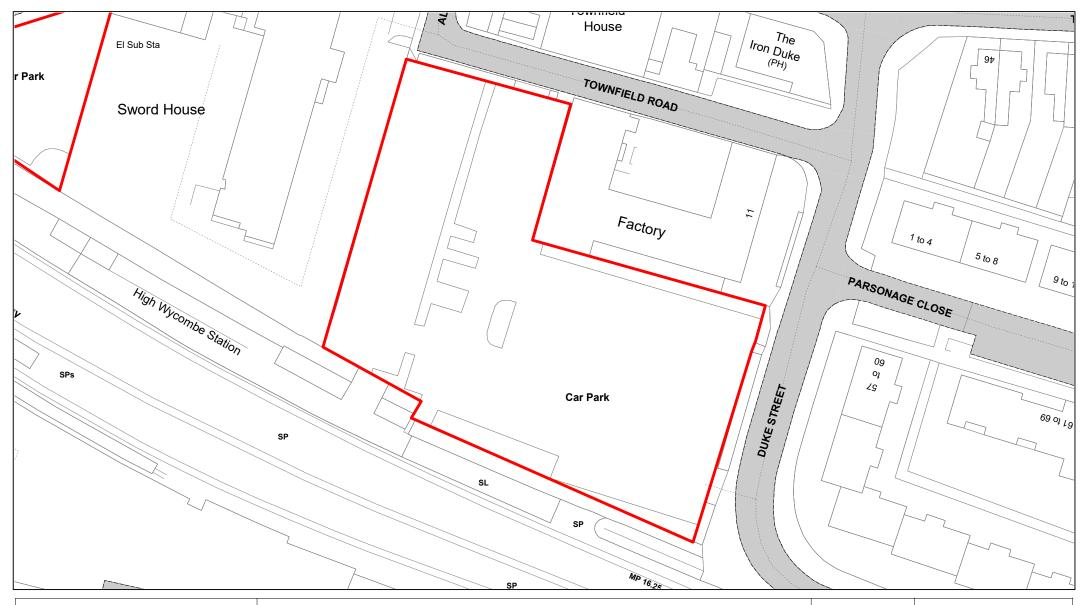




Totteridge Road



| SCALE       | 1 : 500    |
|-------------|------------|
| DATE        | 19/02/2021 |
| DRAWING No. | 024        |
| DRAWN BY    | ВОМ        |
|             |            |

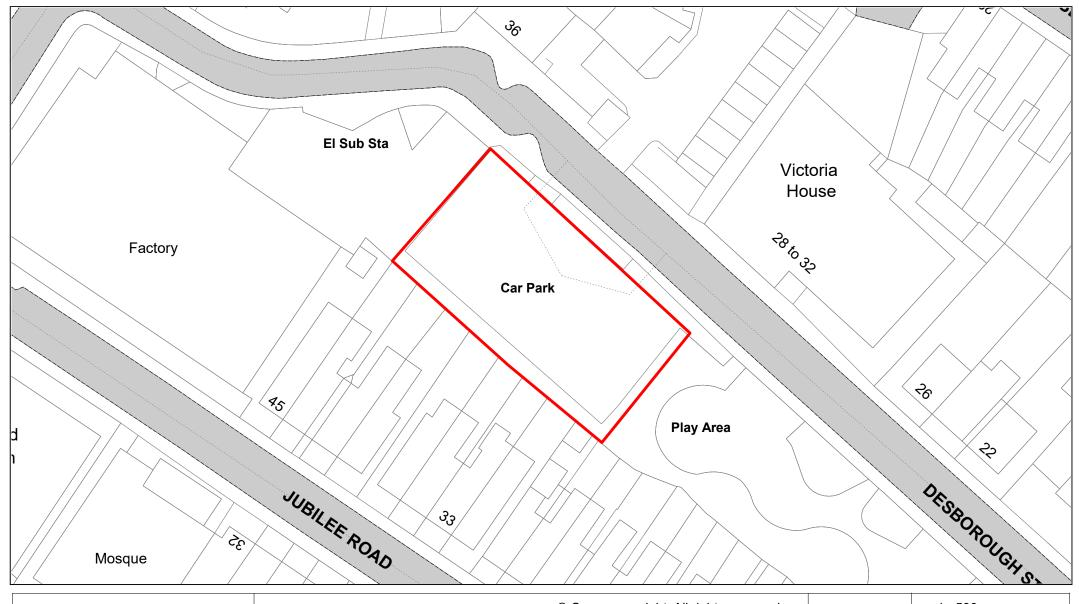




Duke Street



| SCALE       | 1 : 750    |
|-------------|------------|
| DATE        | 19/02/2021 |
| DRAWING No. | 025        |
| DRAWN BY    | ВОМ        |
|             |            |

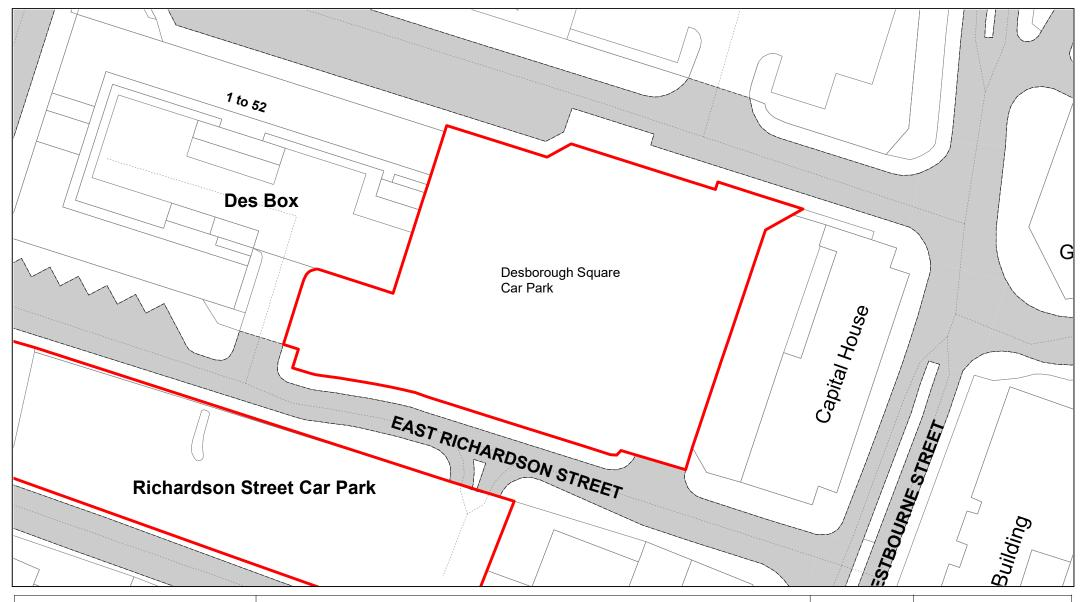




**Desborough Street** 



| SCALE       | 1 : 500    |
|-------------|------------|
| DATE        | 19/02/2021 |
| DRAWING No. | 026        |
| DRAWN BY    | ВОМ        |
|             |            |

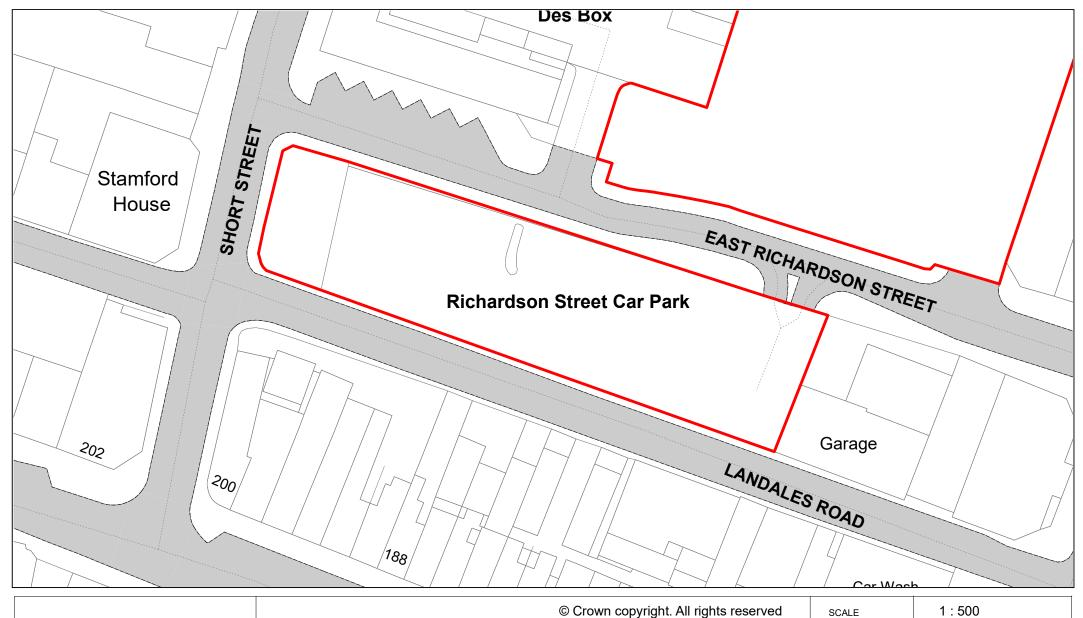




Desborough Square



| SCALE       | 1 : 500    |
|-------------|------------|
| DATE        | 19/02/2021 |
| DRAWING No. | 027        |
| DRAWN BY    | ВОМ        |
|             |            |



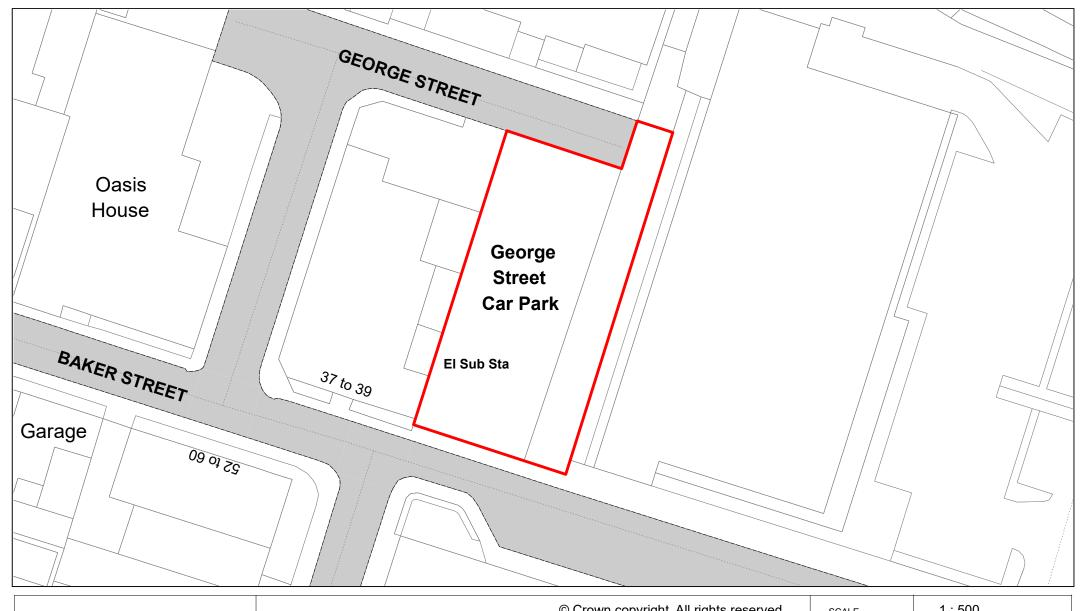


Buckinghamshire Council Licence No. 100021529 2020

Richardson Street



| SCALE       | 1 : 500    |
|-------------|------------|
| DATE        | 19/02/2021 |
| DRAWING No. | 028        |
| DRAWN BY    | ВОМ        |
|             |            |

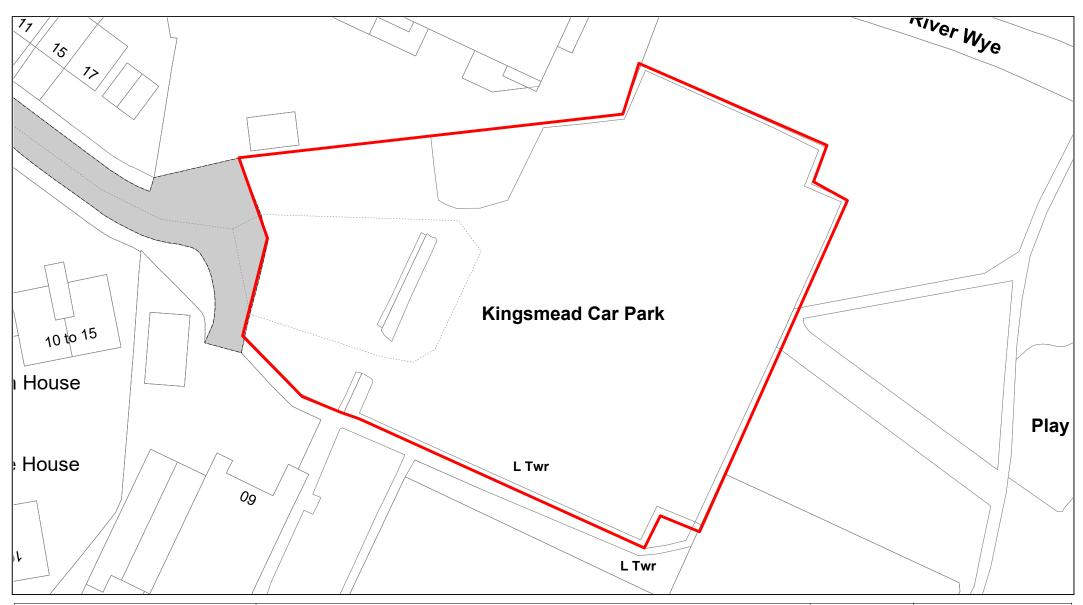




George Street



| SCALE       | 1 : 500    |
|-------------|------------|
| DATE        | 19/02/2021 |
| DRAWING No. | 029        |
| DRAWN BY    | ВОМ        |
|             |            |

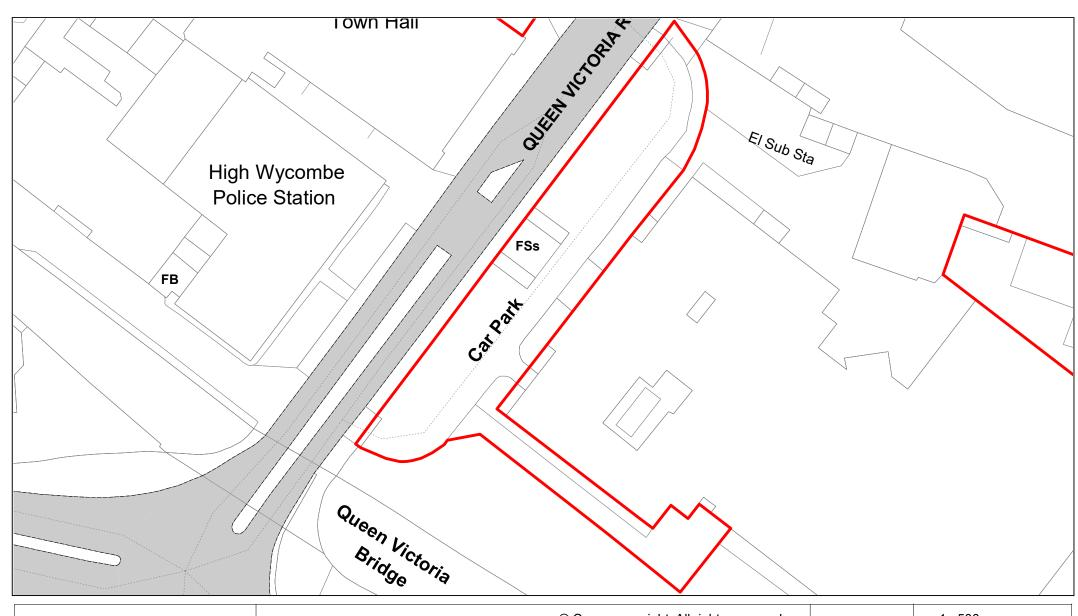




Kingsmead Recreational Ground



| SCALE       | 1 : 500    |
|-------------|------------|
| DATE        | 19/02/2021 |
| DRAWING No. | 030        |
| DRAWN BY    | ВОМ        |
|             |            |

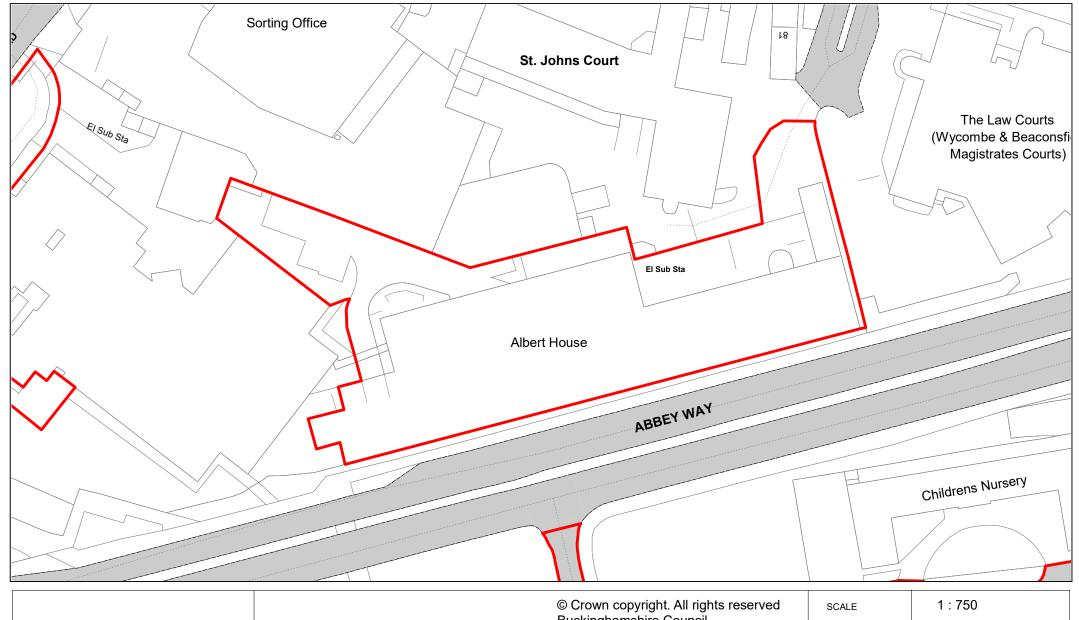




Council Offices Front



| SCALE       | 1 : 500    |
|-------------|------------|
| DATE        | 19/02/2021 |
| DRAWING No. | 031        |
| DRAWN BY    | вом        |
|             |            |

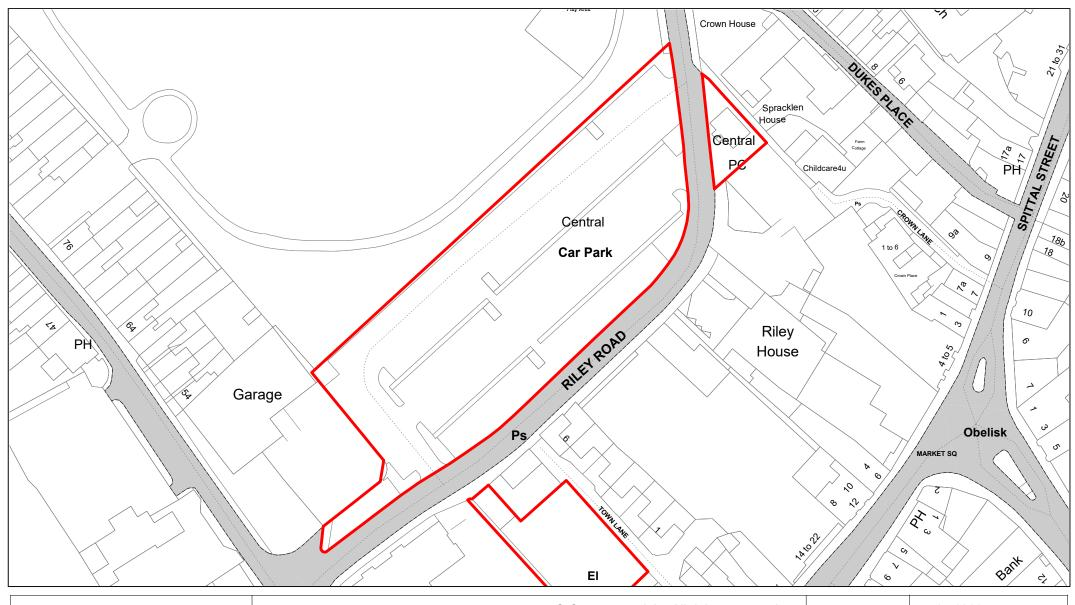




Council Offices Rear



| SCALE       | 1 : 750    |
|-------------|------------|
| DATE        | 19/02/2021 |
| DRAWING No. | 032        |
| DRAWN BY    | ВОМ        |
|             |            |

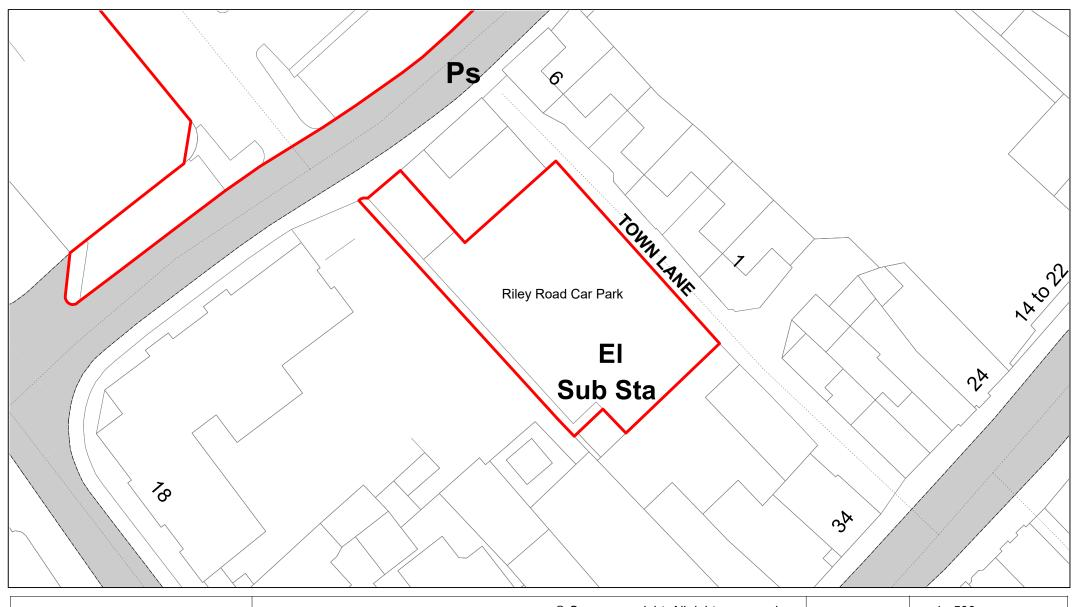




Central



| SCALE       | 1 : 1000   |
|-------------|------------|
| DATE        | 19/02/2021 |
| DRAWING No. | 033        |
| DRAWN BY    | вом        |
|             |            |

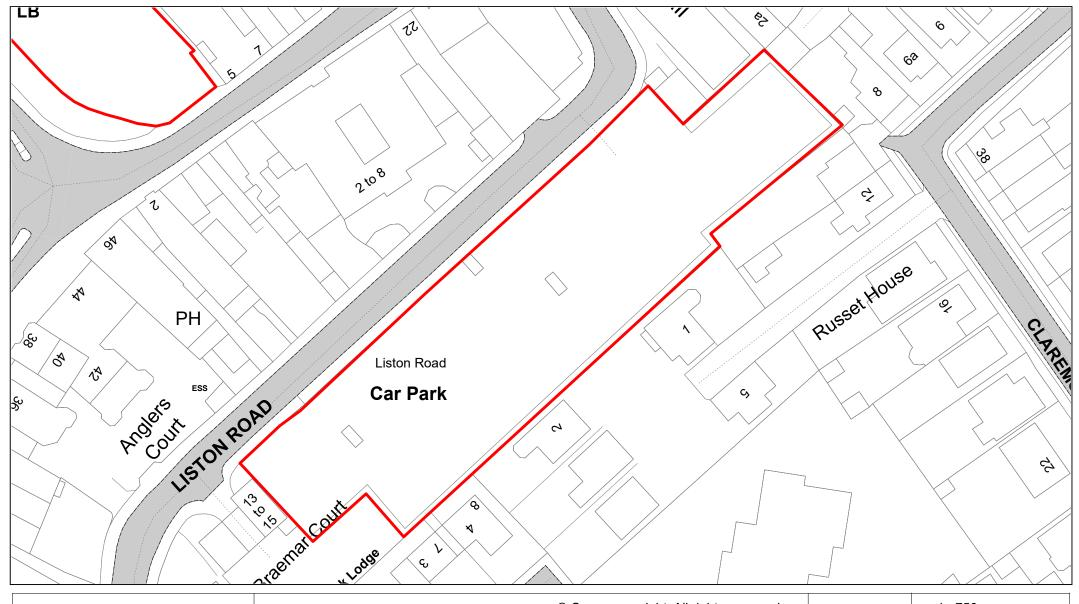




Riley Road



| SCALE       | 1 : 500    |
|-------------|------------|
| DATE        | 19/02/2021 |
| DRAWING No. | 034        |
| DRAWN BY    | ВОМ        |
|             |            |

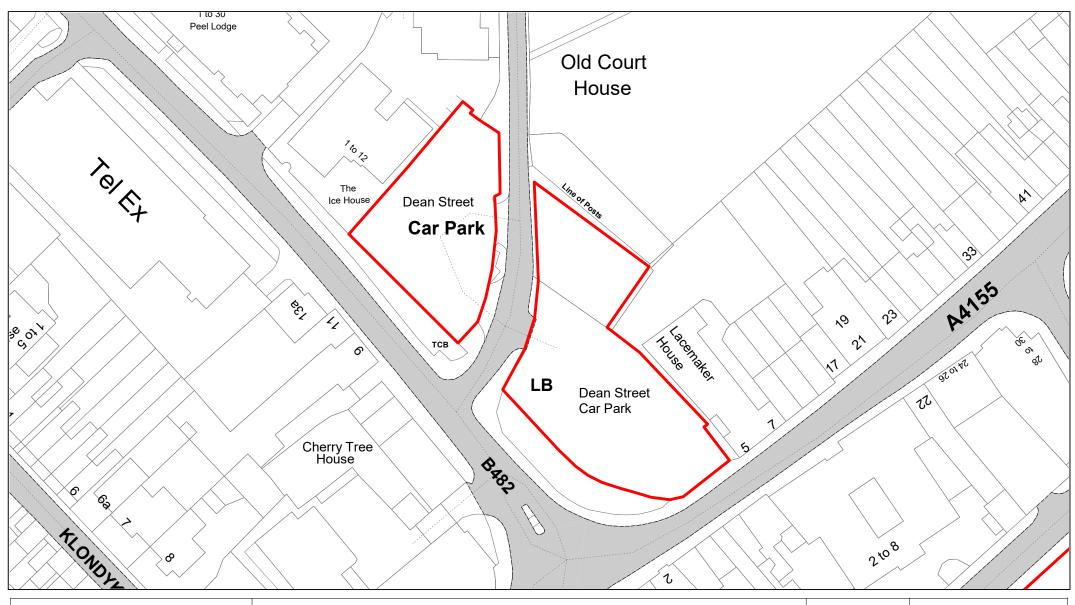




Liston Road



| SCALE       | 1 : 750    |
|-------------|------------|
| DATE        | 19/02/2021 |
| DRAWING No. | 035        |
| DRAWN BY    | ВОМ        |
|             |            |

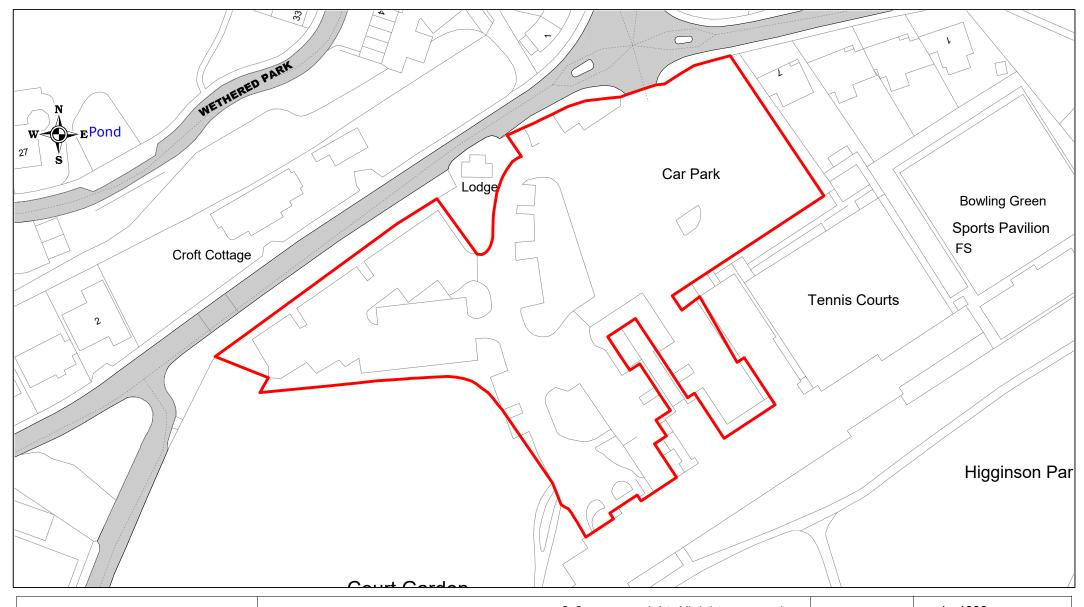




Dean Street



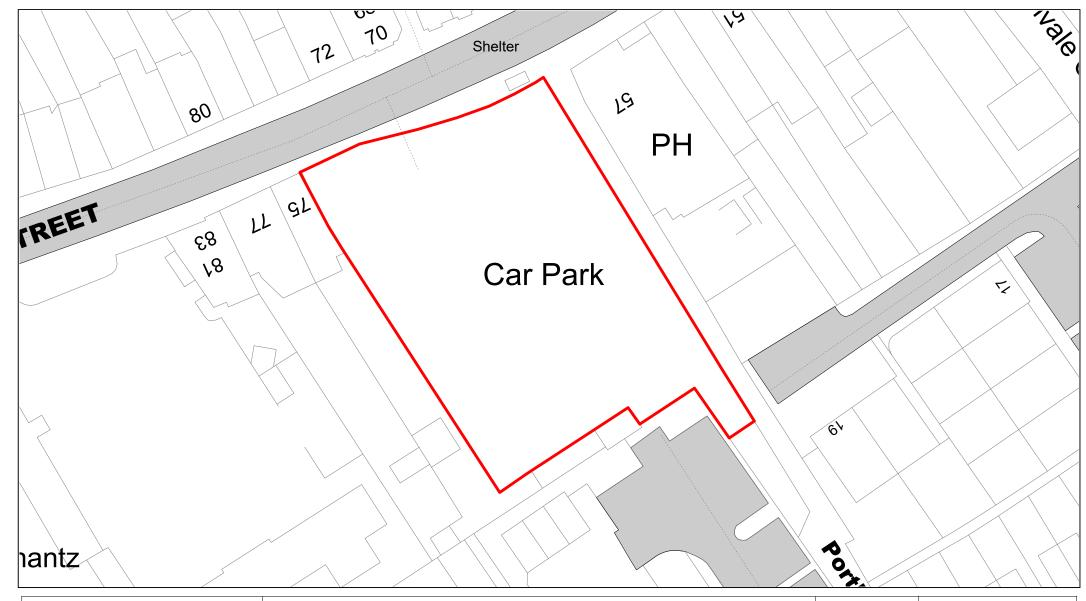
| SCALE       | 1 : 750    |
|-------------|------------|
| DATE        | 19/02/2021 |
| DRAWING No. | 036        |
| DRAWN BY    | ВОМ        |
|             |            |





Pound Lane

| SCALE       | 1 : 1000 |
|-------------|----------|
| DATE        | TBC      |
| DRAWING No. | 037      |
| DRAWN BY    | IWT      |
|             |          |

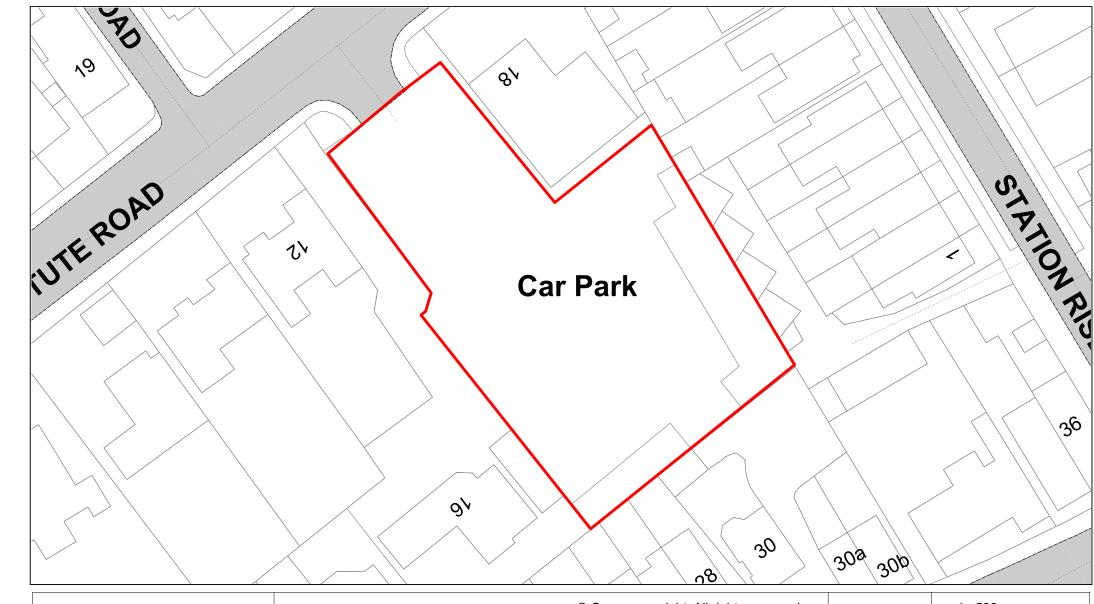




West Street



| SCALE       | 1 : 500 |
|-------------|---------|
| DATE        | TBC .   |
| DRAWING No. | 038     |
| DRAWN BY    | IWT     |
|             |         |

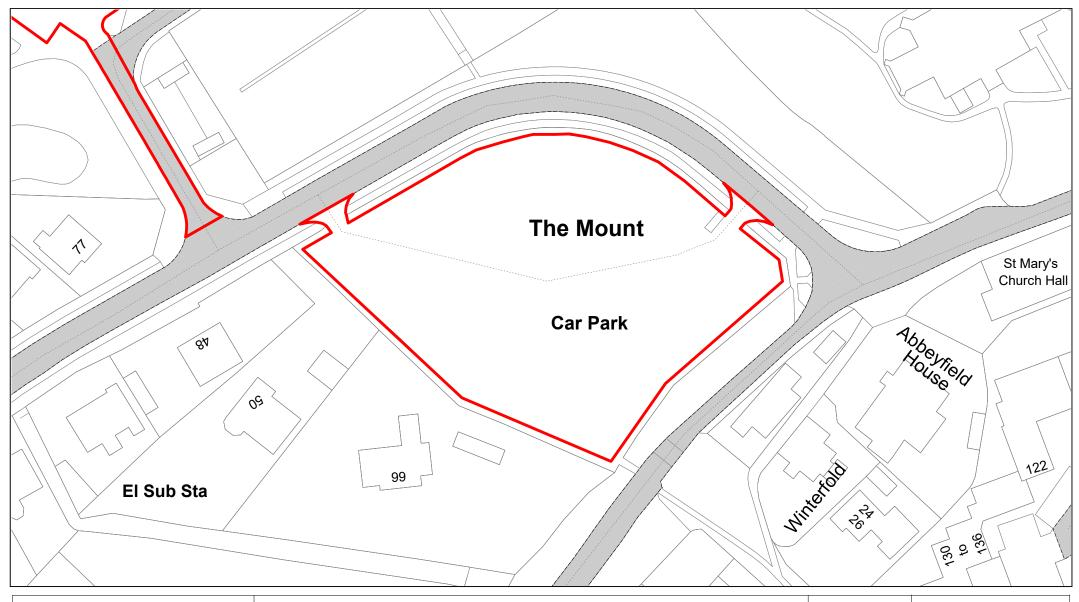




Institute Road



| SCALE       | 1 : 500    |
|-------------|------------|
| DATE        | 19/02/2021 |
| DRAWING No. | 039        |
| DRAWN BY    | ВОМ        |
|             |            |

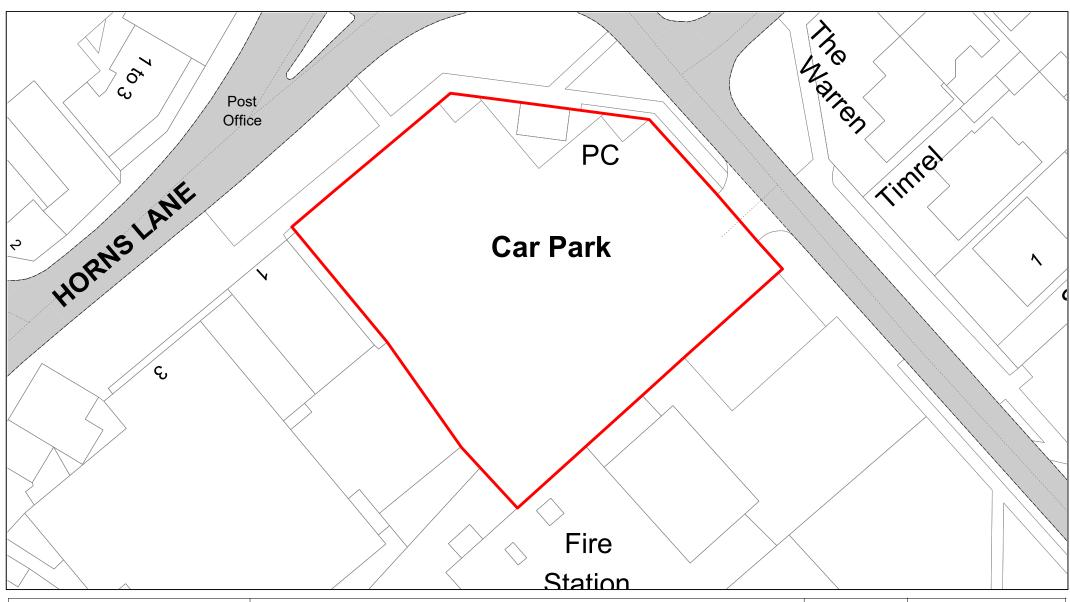




The Mount



| SCALE       | 1 : 750    |
|-------------|------------|
| DATE        | 19/02/2021 |
| DRAWING No. | 040        |
| DRAWN BY    | ВОМ        |
|             |            |

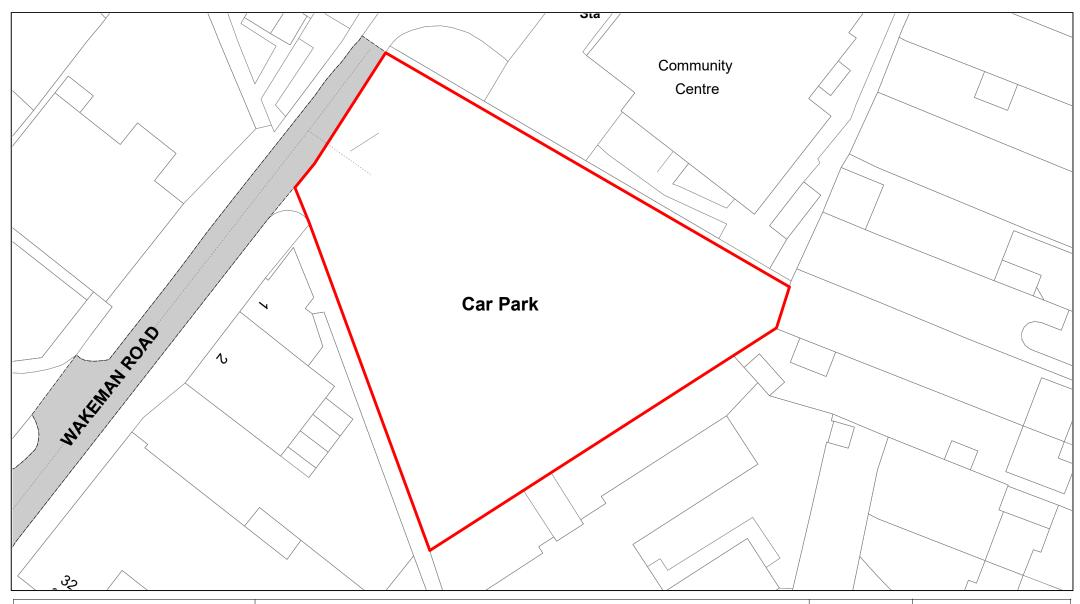




Horns Lane



| SCALE       | 1 : 500    |
|-------------|------------|
| DATE        | 19/02/2021 |
| DRAWING No. | 041        |
| DRAWN BY    | ВОМ        |
|             |            |

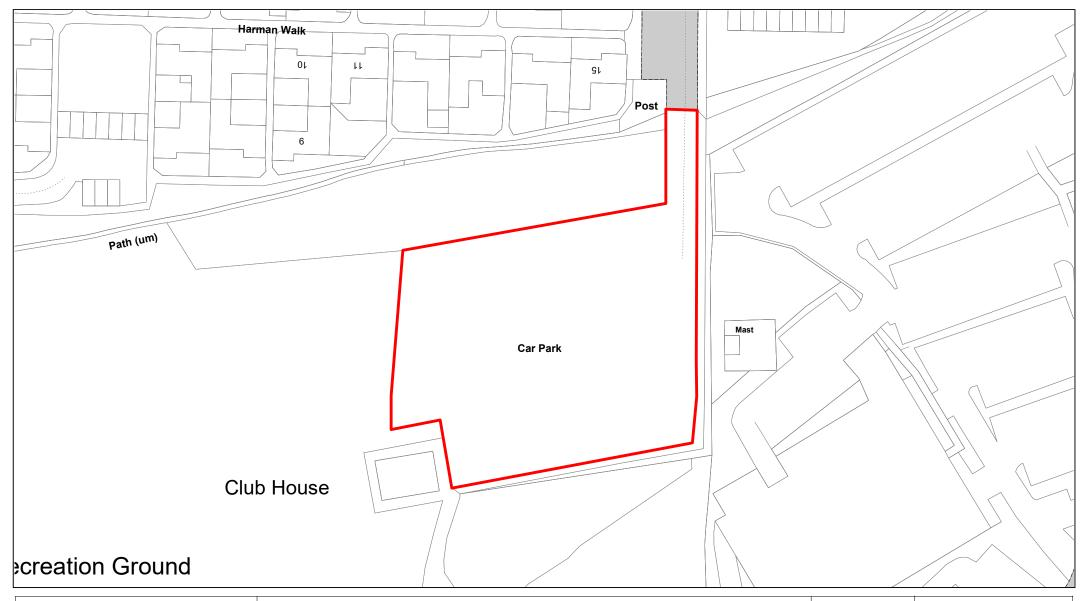




Wakeman Road



| SCALE       | 1 : 500    |
|-------------|------------|
| DATE        | 19/02/2021 |
| DRAWING No. | 042        |
| DRAWN BY    | ВОМ        |
|             |            |

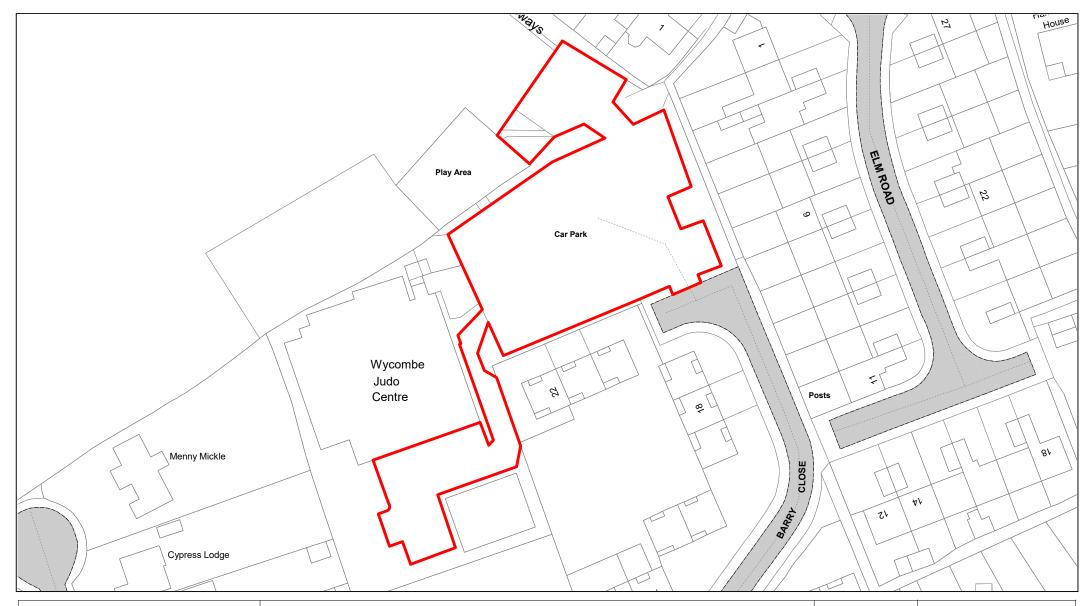




Holmers Farm Recreation Ground



| SCALE       | 1 : 750    |
|-------------|------------|
| DATE        | 19/02/2021 |
| DRAWING No. | 043        |
| DRAWN BY    | ВОМ        |
|             |            |

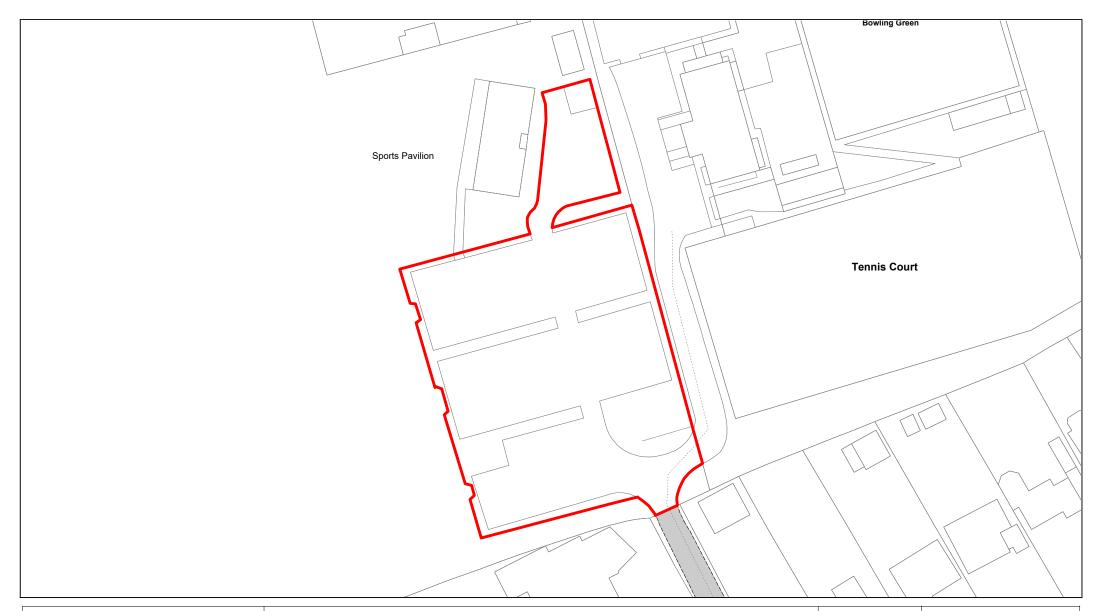




**Booker Recreational Ground** 



| SCALE       | 1 : 750    |
|-------------|------------|
| DATE        | 19/02/2021 |
| DRAWING No. | 044        |
| DRAWN BY    | ВОМ        |
|             |            |

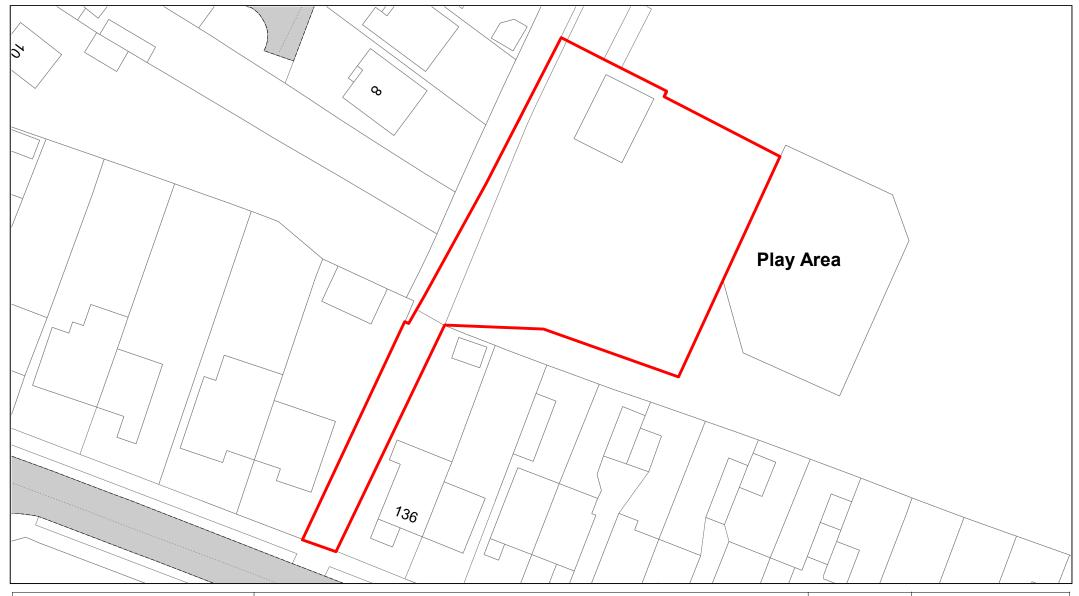




Hazlemere Recreation Ground



| SCALE       | 1 : 750    |
|-------------|------------|
| DATE        | 19/02/2021 |
| DRAWING No. | 045        |
| DRAWN BY    | ВОМ        |
|             |            |





Totteridge Recreational Ground



| SCALE       | 1 : 500    |
|-------------|------------|
| DATE        | 19/02/2021 |
| DRAWING No. | 046        |
| DRAWN BY    | ВОМ        |
|             |            |





Queen Elizabeth II Playing Fields



| SCALE       | 1 : 750    |
|-------------|------------|
| DATE        | 19/02/2021 |
| DRAWING No. | 047        |
| DRAWN BY    | ВОМ        |
|             |            |

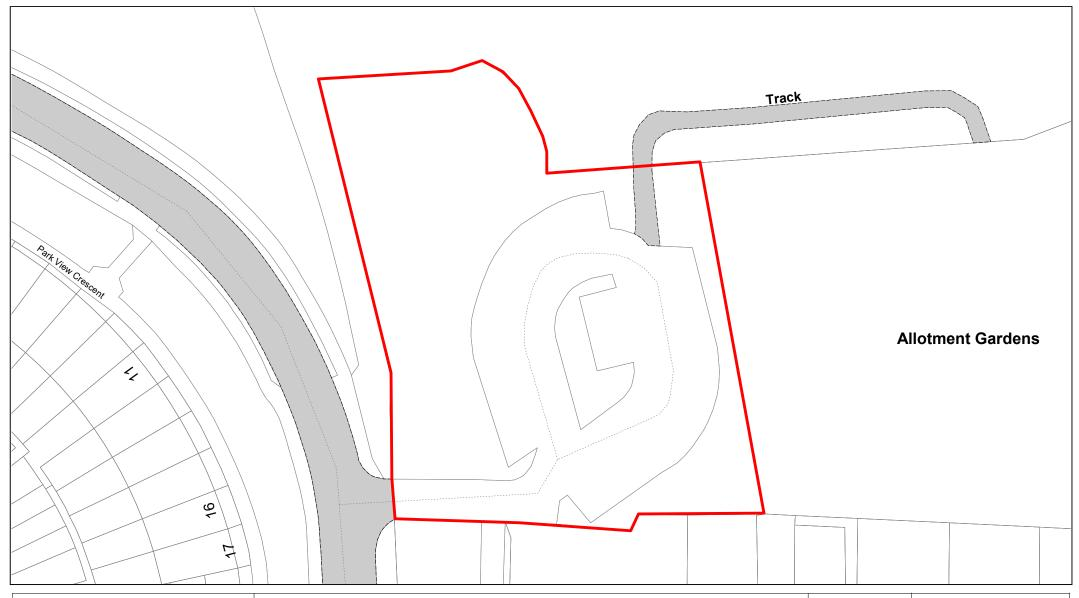




Hughenden Park, Hughenden Road



| SCALE       | 1 : 500    |
|-------------|------------|
| DATE        | 19/02/2021 |
| DRAWING No. | 048        |
| DRAWN BY    | ВОМ        |
|             |            |

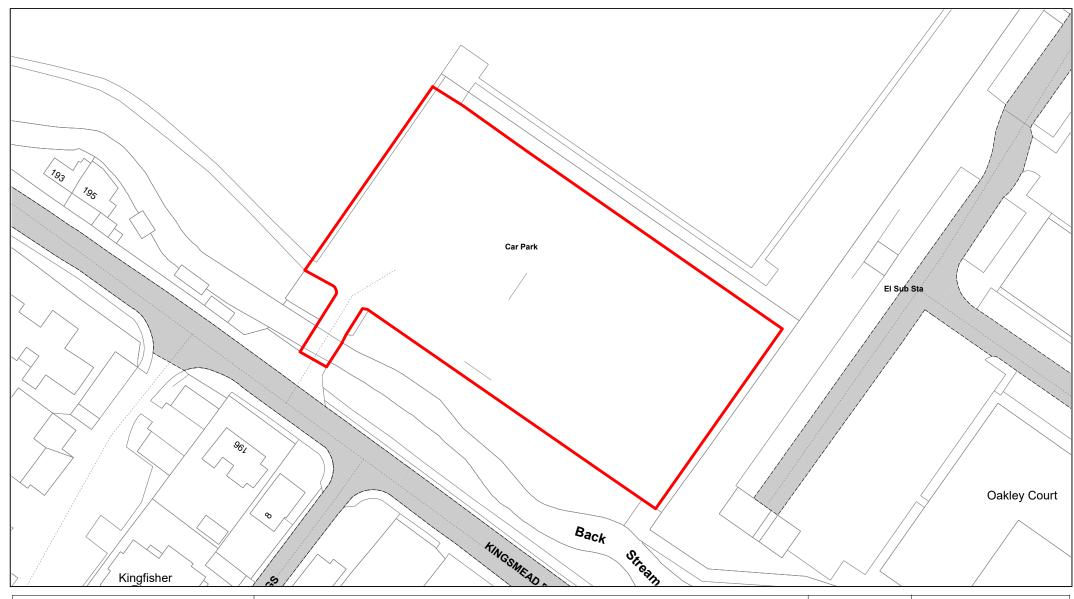




Hughenden Park, Coates Lane



| SCALE       | 1 : 500    |
|-------------|------------|
| DATE        | 19/02/2021 |
| DRAWING No. | 049        |
| DRAWN BY    | ВОМ        |
|             |            |

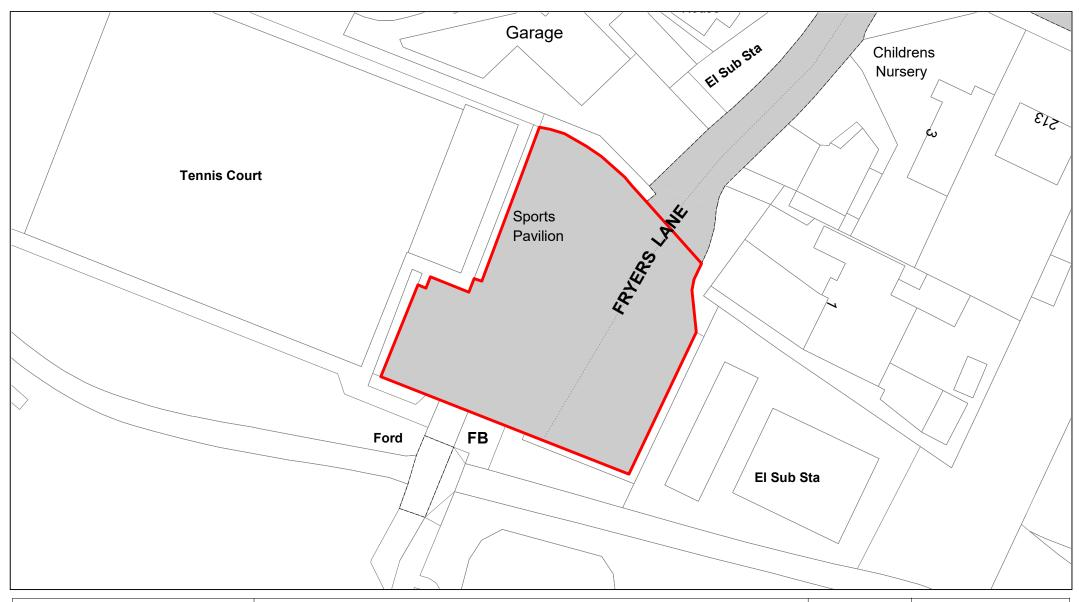




Kingsmead Recreational Ground



| SCALE       | 1 : 750    |
|-------------|------------|
| DATE        | 19/02/2021 |
| DRAWING No. | 050        |
| DRAWN BY    | ВОМ        |
|             |            |

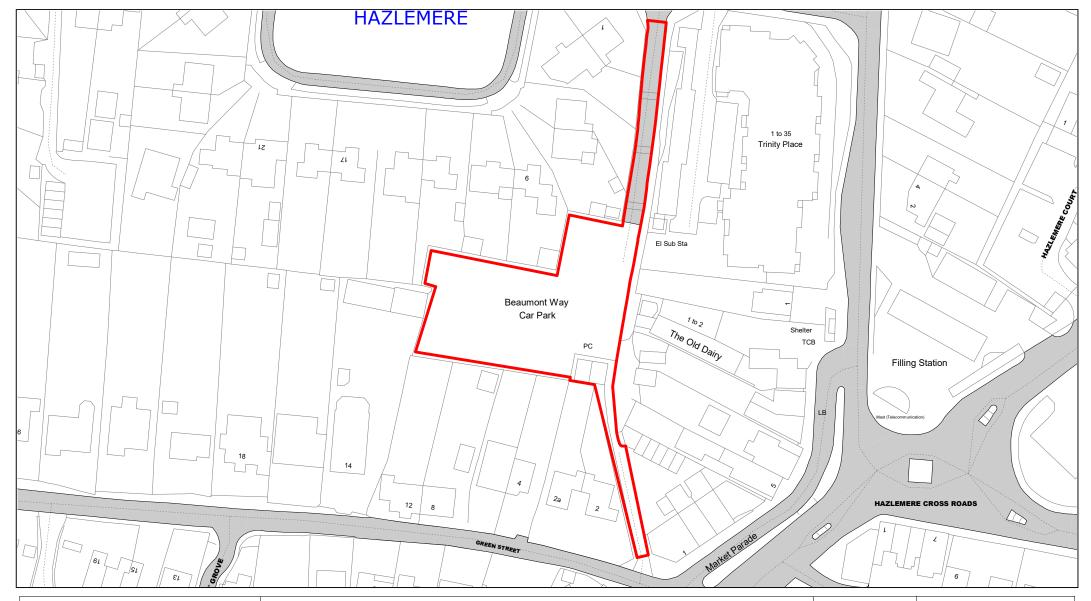




Desborough Recreation Ground



| SCALE       | 1 : 500    |
|-------------|------------|
| DATE        | 19/02/2021 |
| DRAWING No. | 051        |
| DRAWN BY    | ВОМ        |
|             |            |

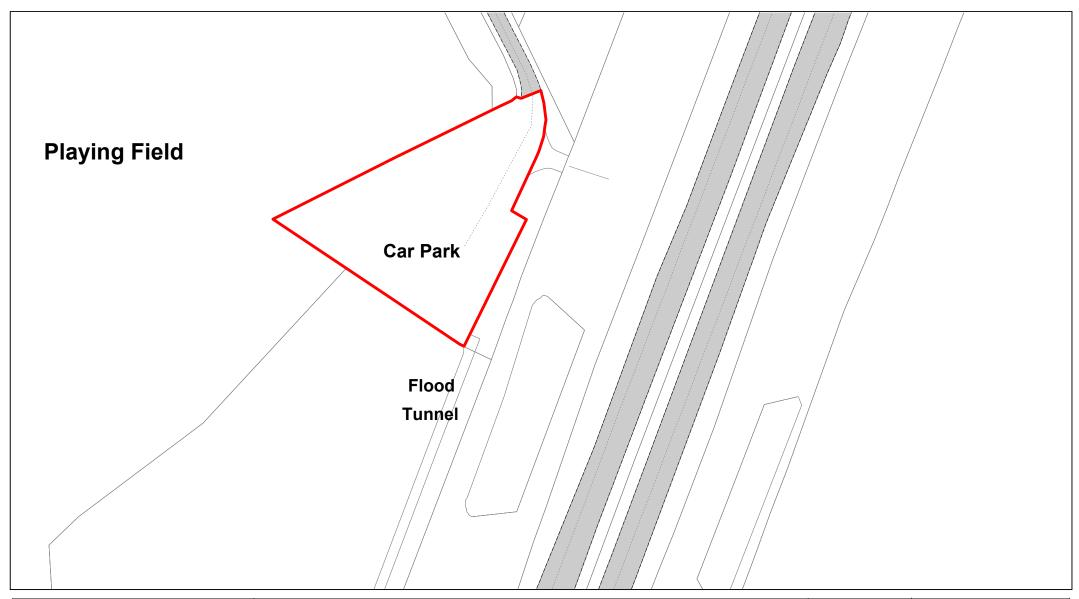




**Beaumont Way** 



| SCALE       | 1 : 1000 |
|-------------|----------|
| DATE        | TBC      |
| DRAWING No. | 052      |
| DRAWN BY    | IWT      |
|             |          |

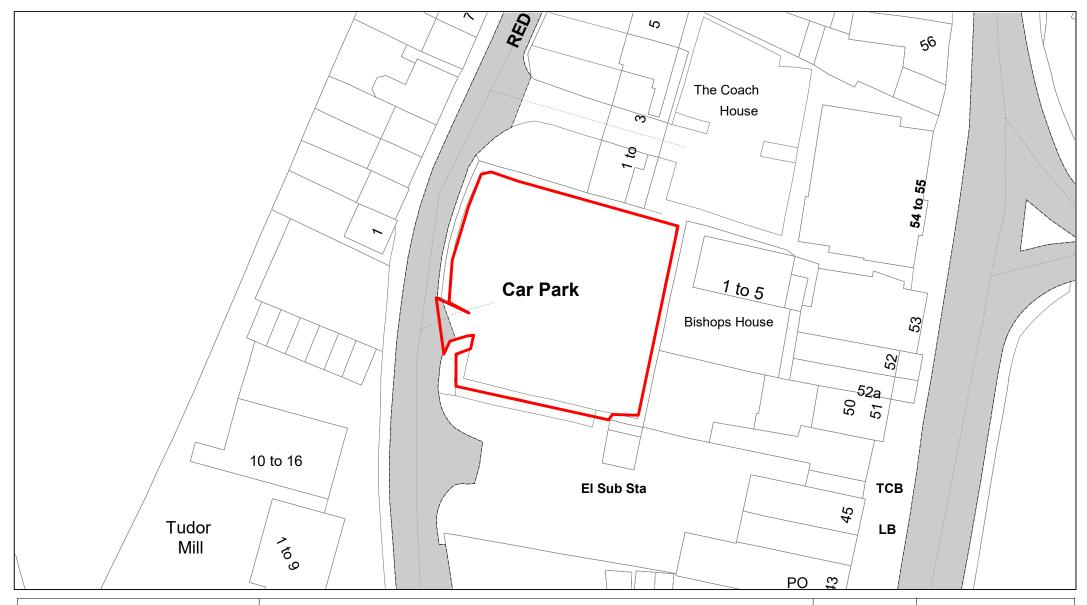




Gossmore Recreation Ground



| SCALE       | 1 : 750    |
|-------------|------------|
| DATE        | 19/02/2021 |
| DRAWING No. | 053        |
| DRAWN BY    | вом        |
|             |            |

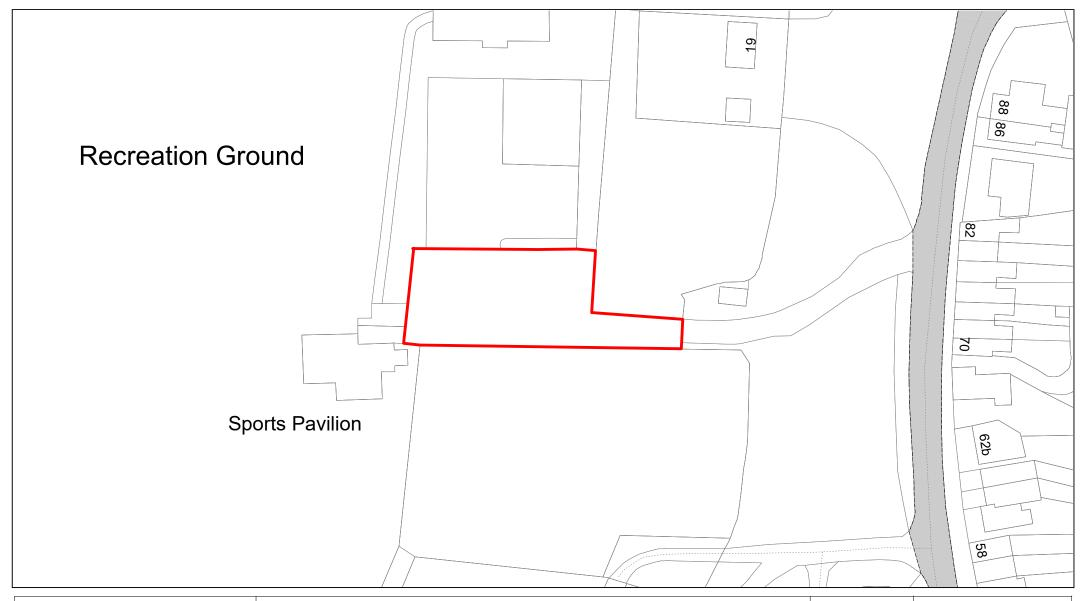




Red Lion Way



| SCALE       | 1 : 500    |
|-------------|------------|
| DATE        | 19/02/2021 |
| DRAWING No. | 054        |
| DRAWN BY    | ВОМ        |
|             |            |

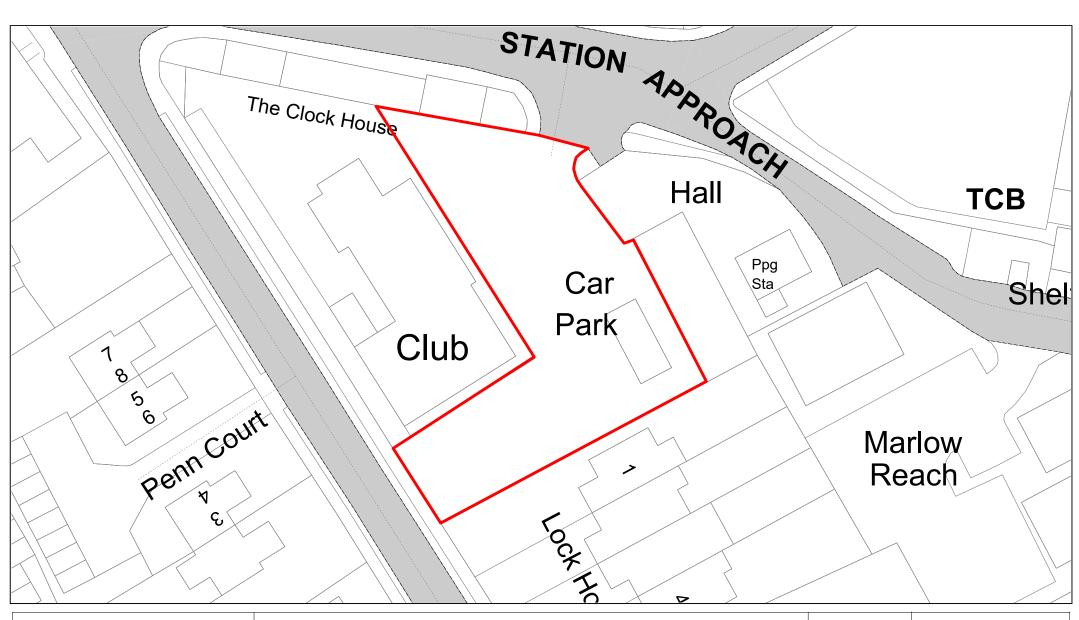




Handleton Common



| SCALE       | 1 : 750    |
|-------------|------------|
| DATE        | 19/02/2021 |
| DRAWING No. | 055        |
| DRAWN BY    | ВОМ        |
|             |            |

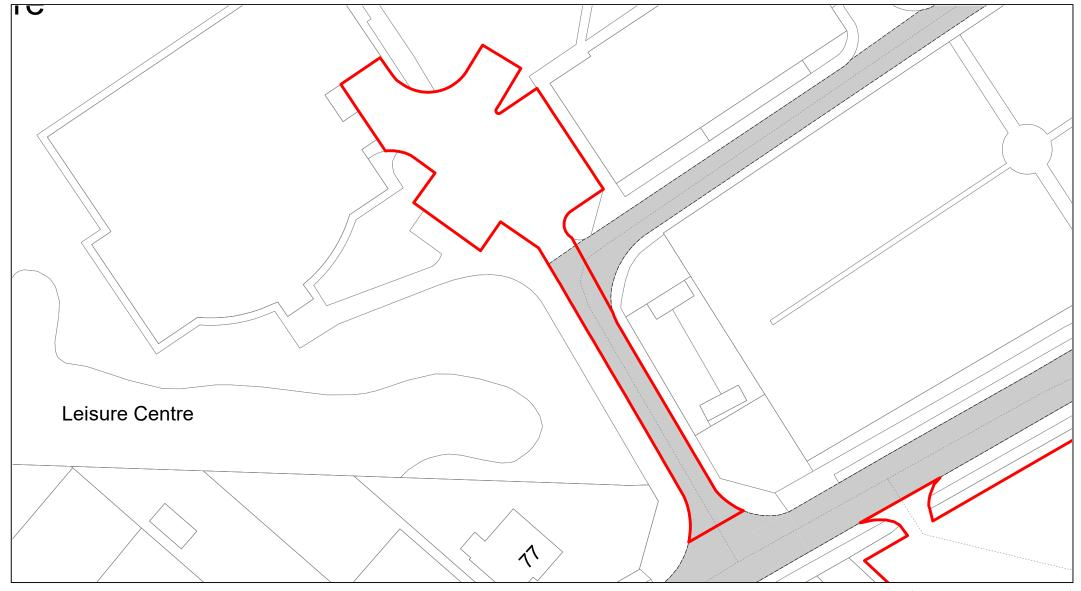




Station Approach



| SCALE       | 1 : 500    |
|-------------|------------|
| DATE        | 19/02/2021 |
| DRAWING No. | 056        |
| DRAWN BY    | ВОМ        |
|             |            |

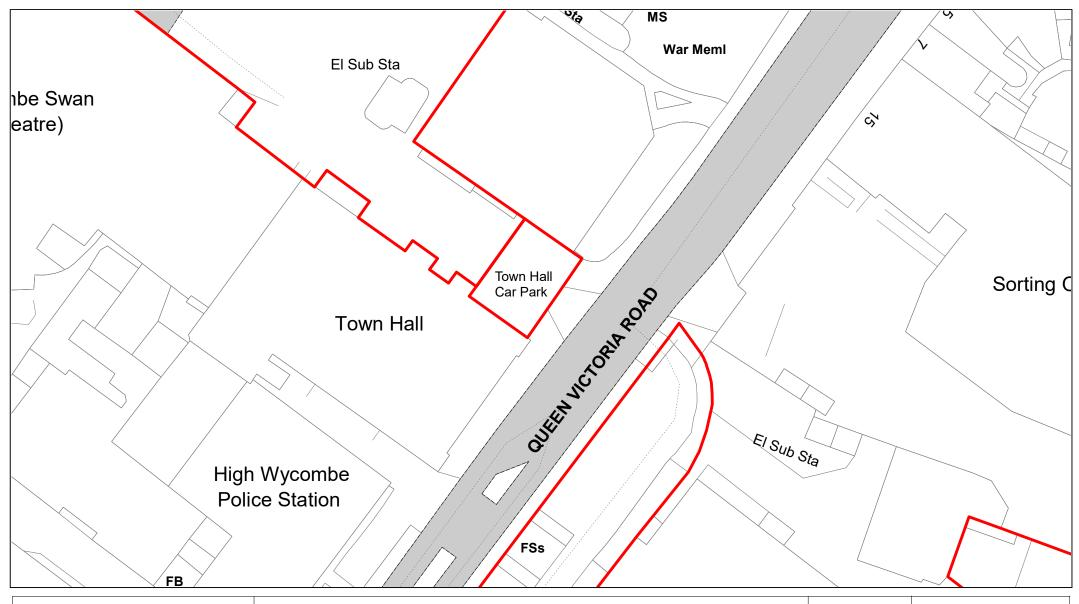




Wades Park



| SCALE       | 1 : 500    |
|-------------|------------|
| DATE        | 19/02/2021 |
| DRAWING No. | 057        |
| DRAWN BY    | ВОМ        |
|             |            |

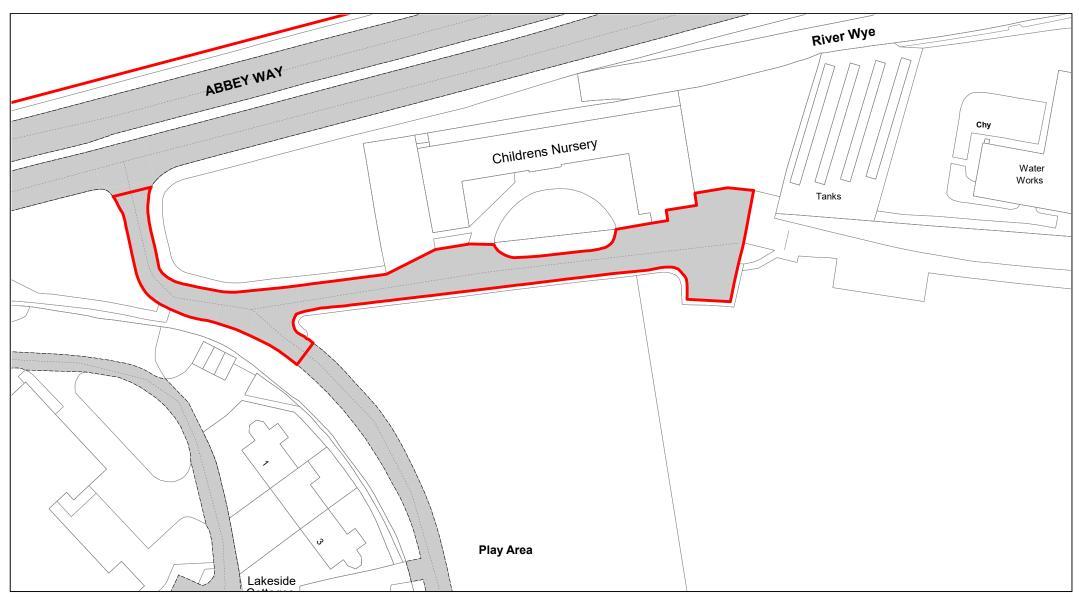




Town Hall



| SCALE       | 1 : 500    |
|-------------|------------|
| DATE        | 19/02/2021 |
| DRAWING No. | 058        |
| DRAWN BY    | ВОМ        |
|             |            |

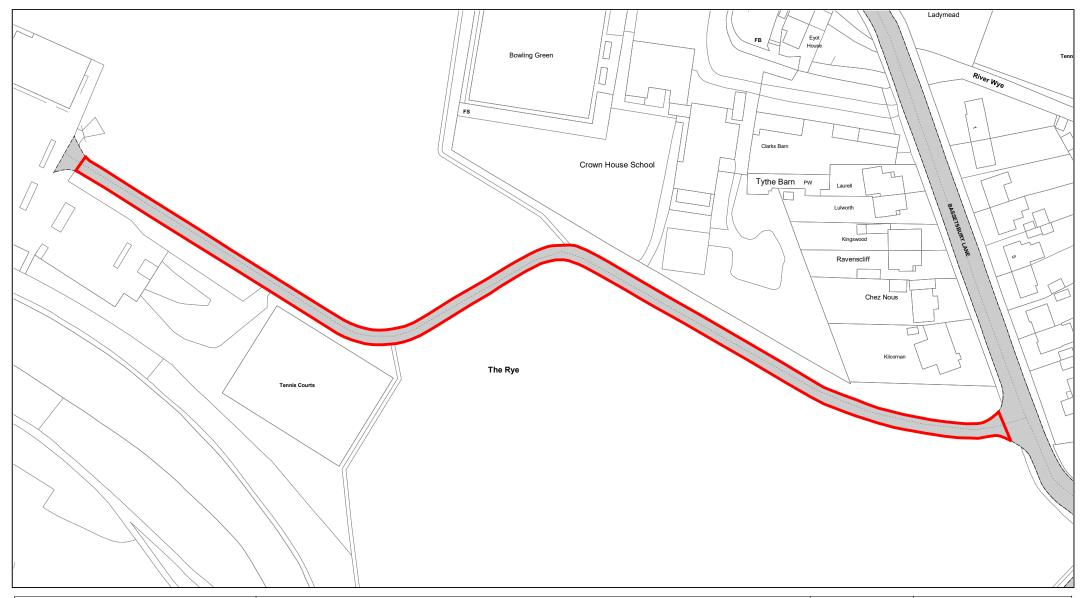




The Rye (Abbey Way)



| SCALE       | 1 : 750    |
|-------------|------------|
| DATE        | 19/02/2021 |
| DRAWING No. | 059        |
| DRAWN BY    | вом        |
|             |            |

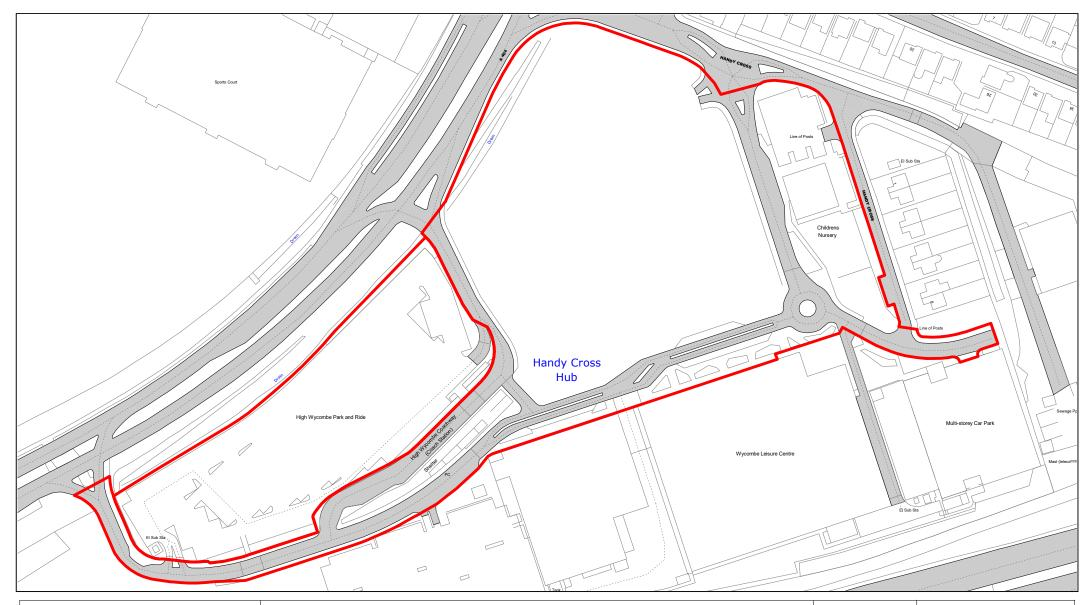




The Rye (Bassetbury Lane)



| SCALE       | 1 : 1250   |
|-------------|------------|
| DATE        | 19/02/2021 |
| DRAWING No. | 060        |
| DRAWN BY    | ВОМ        |
|             |            |

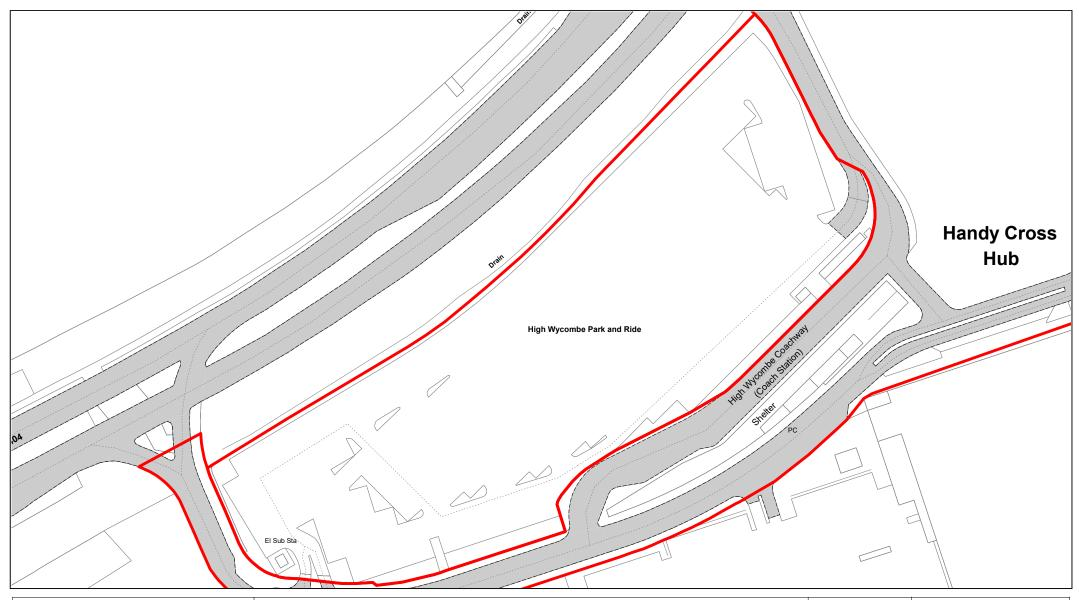




Handy Cross Hub Access Roads



| SCALE       | 1 : 1750   |
|-------------|------------|
| DATE        | 20/04/2021 |
| DRAWING No. | 061        |
| DRAWN BY    | IWT        |
|             |            |

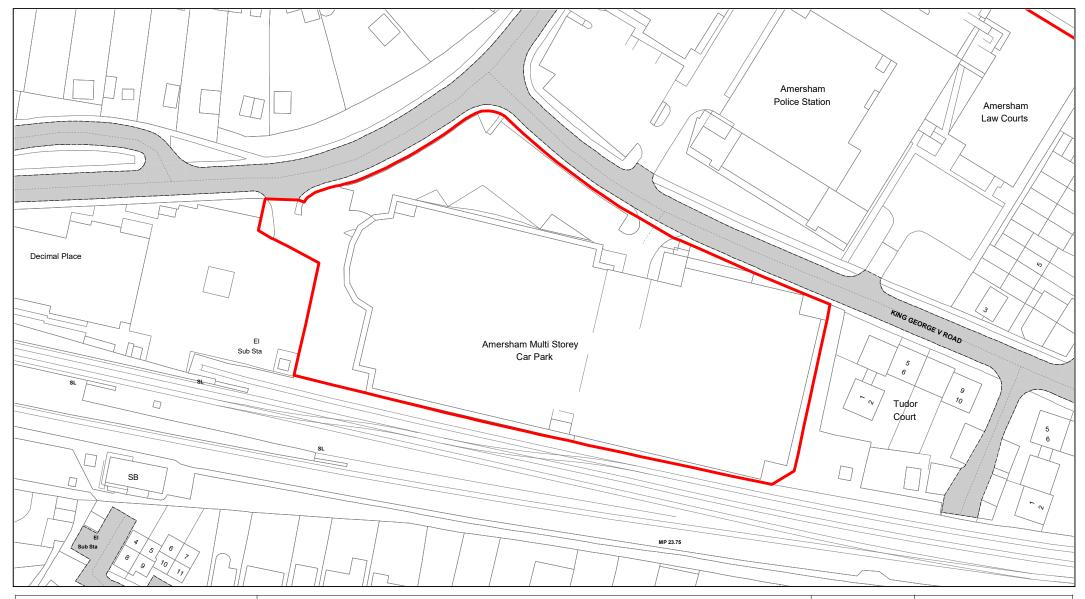




Handy Cross Hub Park and Ride



| SCALE       | 1 : 1000   |
|-------------|------------|
| DATE        | 19/02/2021 |
| DRAWING No. | 062        |
| DRAWN BY    | ВОМ        |
|             |            |

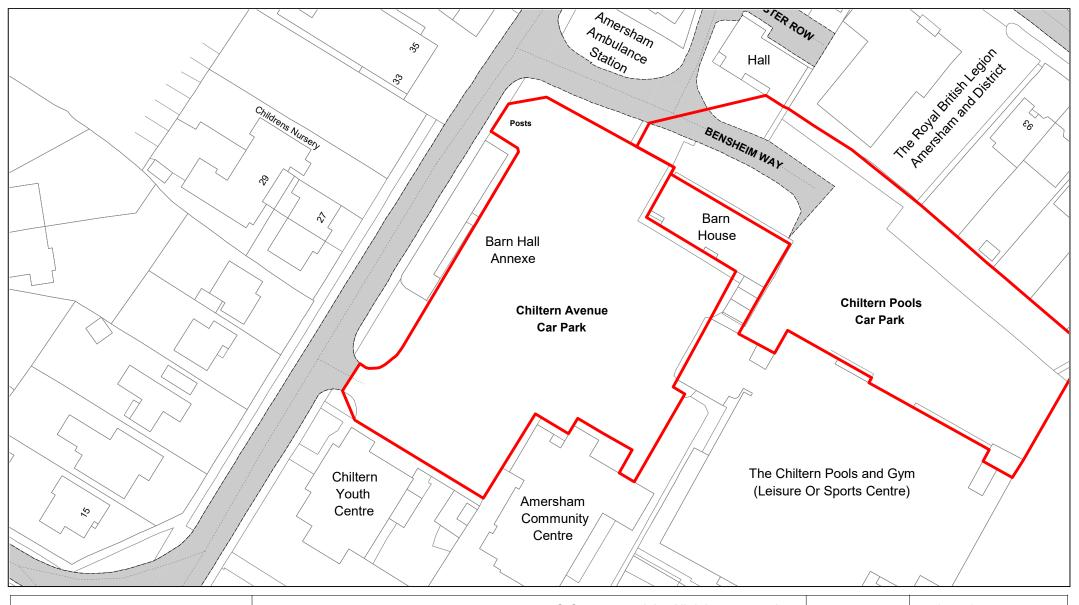




Amersham Multi-Storey



| SCALE       | 1 : 1000   |
|-------------|------------|
| DATE        | 19/02/2021 |
| DRAWING No. | 063        |
| DRAWN BY    | вом        |
|             |            |

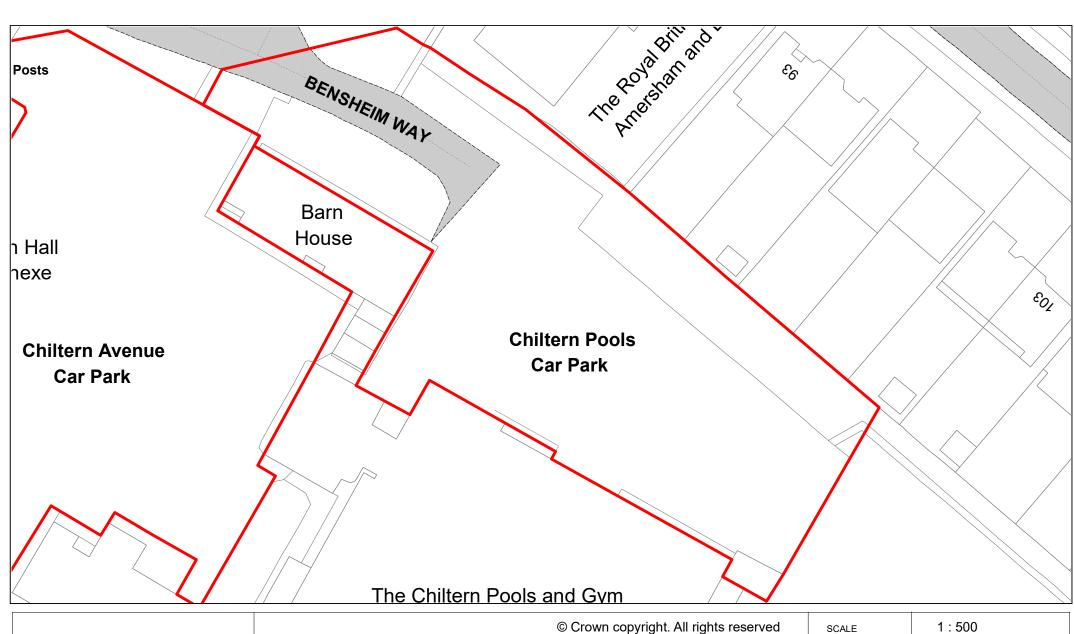




Chiltern Avenue



| SCALE       | 1 : 750    |
|-------------|------------|
| DATE        | 19/02/2021 |
| DRAWING No. | 064        |
| DRAWN BY    | ВОМ        |
|             |            |

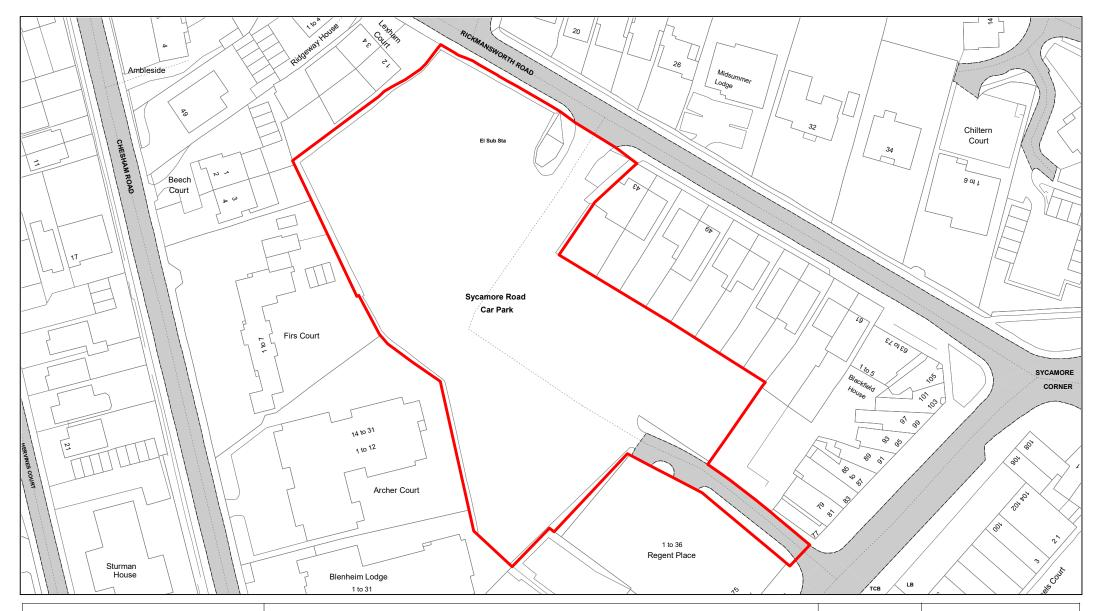




Chiltern Pools



| SCALE       | 1 : 500    |
|-------------|------------|
| DATE        | 19/02/2021 |
| DRAWING No. | 065        |
| DRAWN BY    | вом        |
|             |            |

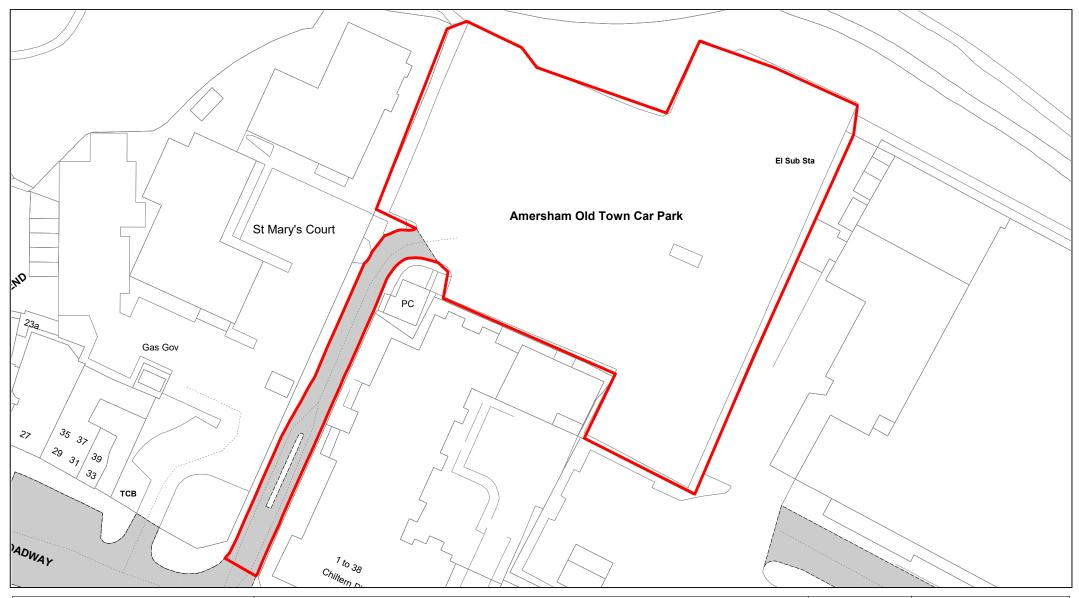




Sycamore Road



| SCALE       | 1 : 1000   |
|-------------|------------|
| DATE        | 19/02/2021 |
| DRAWING No. | 066        |
| DRAWN BY    | ВОМ        |
|             |            |

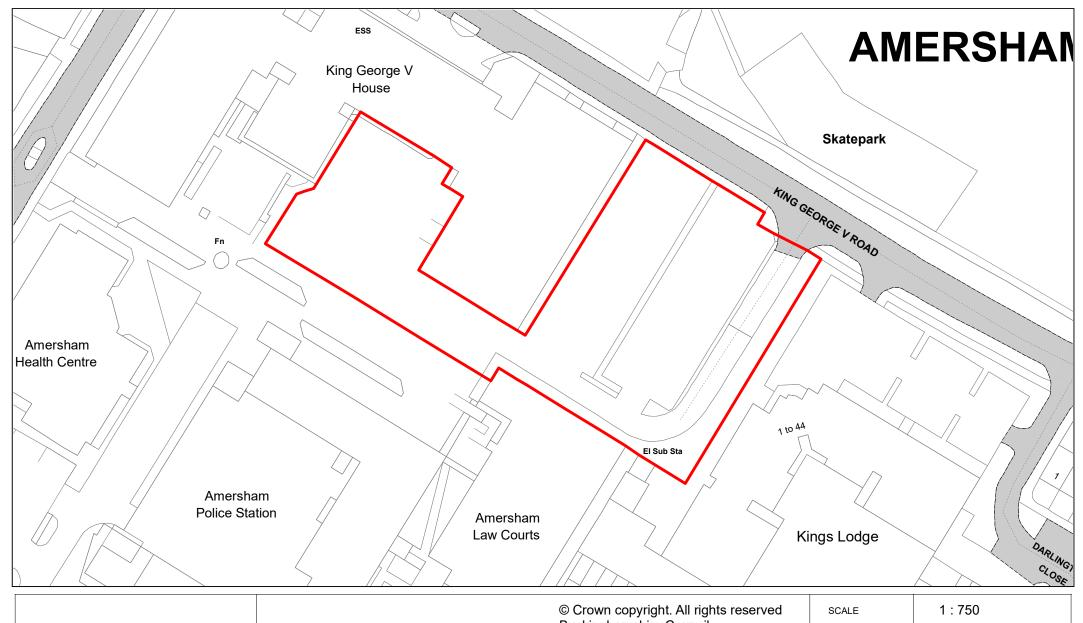




Amersham Old Town



| SCALE       | 1 : 750    |
|-------------|------------|
| DATE        | 19/02/2021 |
| DRAWING No. | 067        |
| DRAWN BY    | ВОМ        |
|             |            |

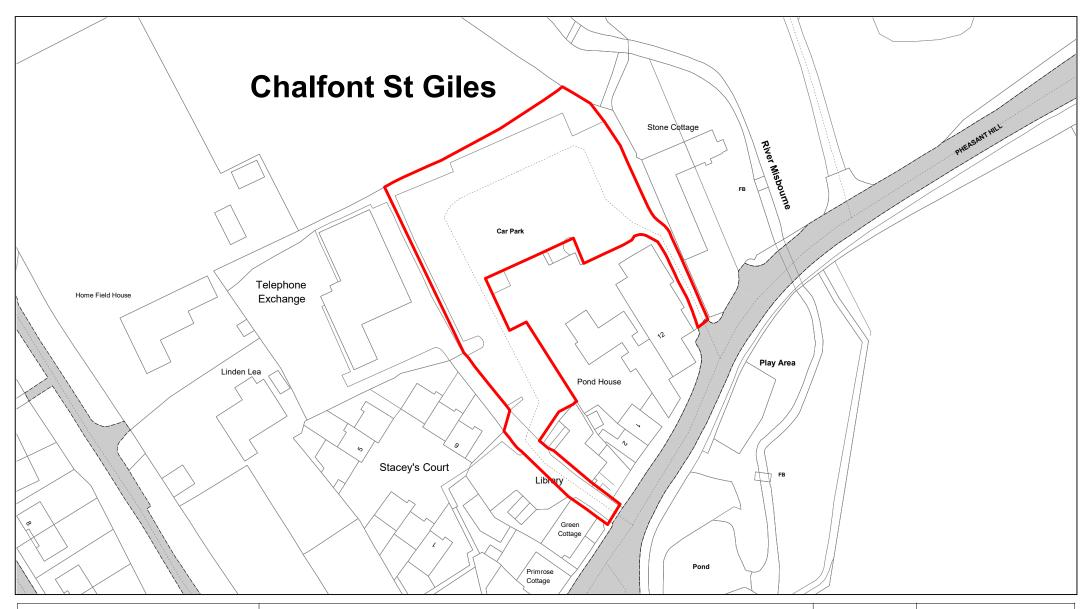




Council Offices Chiltern Avenue



| SCALE       | 1 : 750    |
|-------------|------------|
| DATE        | 19/02/2021 |
| DRAWING No. | 068        |
| DRAWN BY    | ВОМ        |
|             |            |

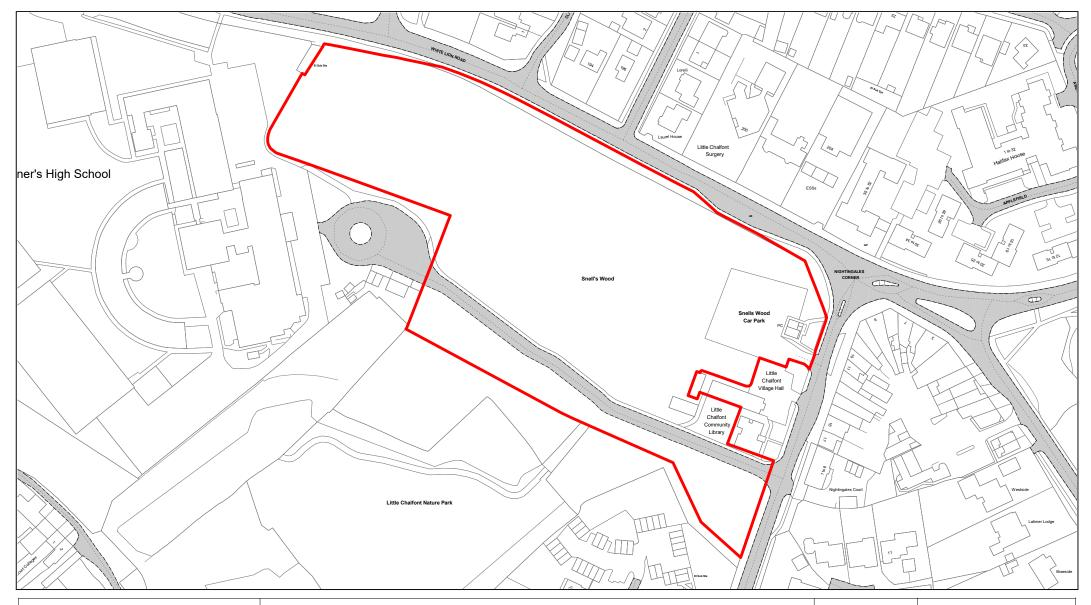




Blizzards Yard



| SCALE       | 1 : 1000   |
|-------------|------------|
| DATE        | 19/02/2021 |
| DRAWING No. | 069        |
| DRAWN BY    | ВОМ        |
|             |            |

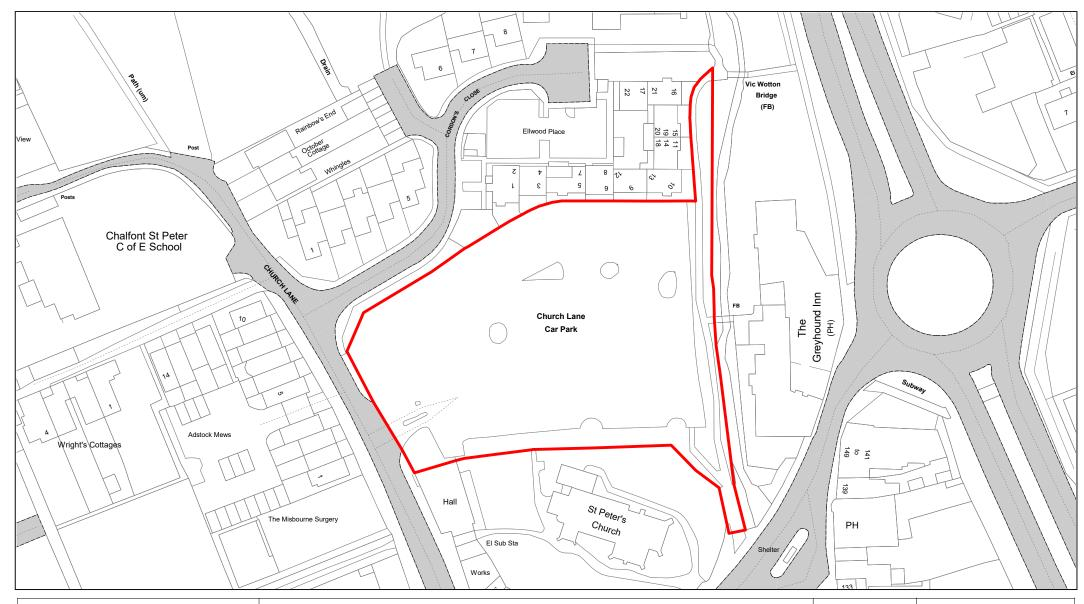




Snells Wood



| SCALE       | 1 : 1750   |
|-------------|------------|
| DATE        | 19/02/2021 |
| DRAWING No. | 070        |
| DRAWN BY    | ВОМ        |
|             |            |

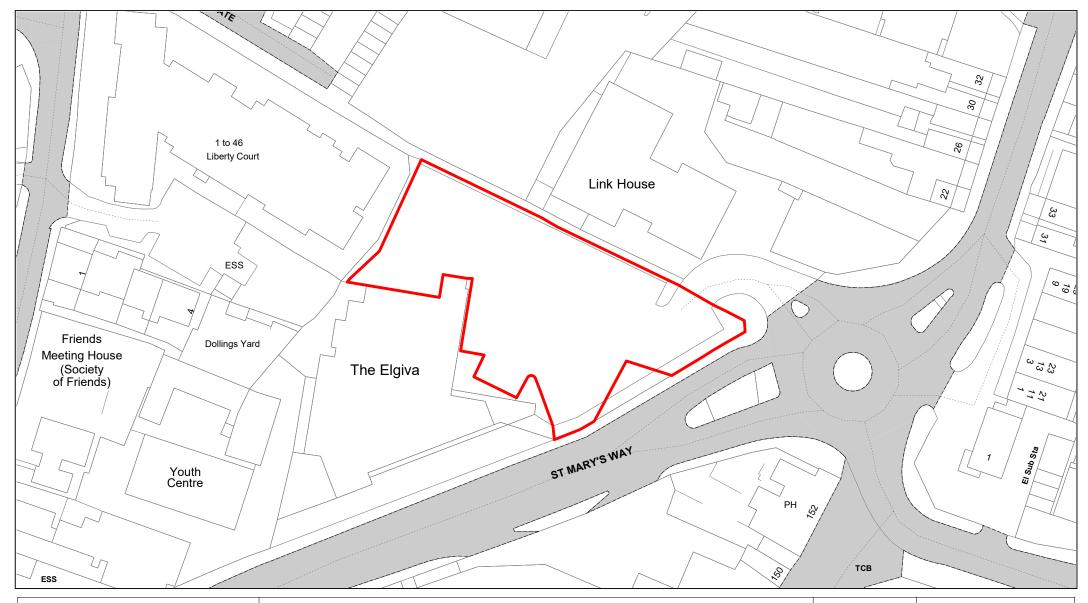




Church Lane



| SCALE       | 1 : 1000   |
|-------------|------------|
| DATE        | 19/02/2021 |
| DRAWING No. | 071        |
| DRAWN BY    | ВОМ        |
|             |            |

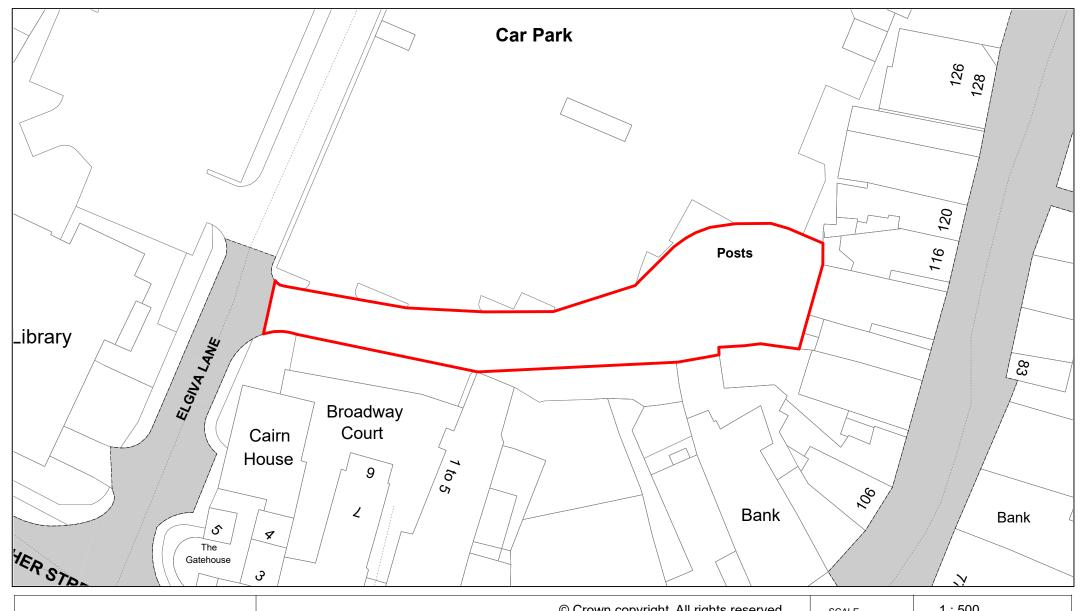




Albany Place



| SCALE       | 1 : 750    |
|-------------|------------|
| DATE        | 19/02/2021 |
| DRAWING No. | 072        |
| DRAWN BY    | вом        |
|             |            |

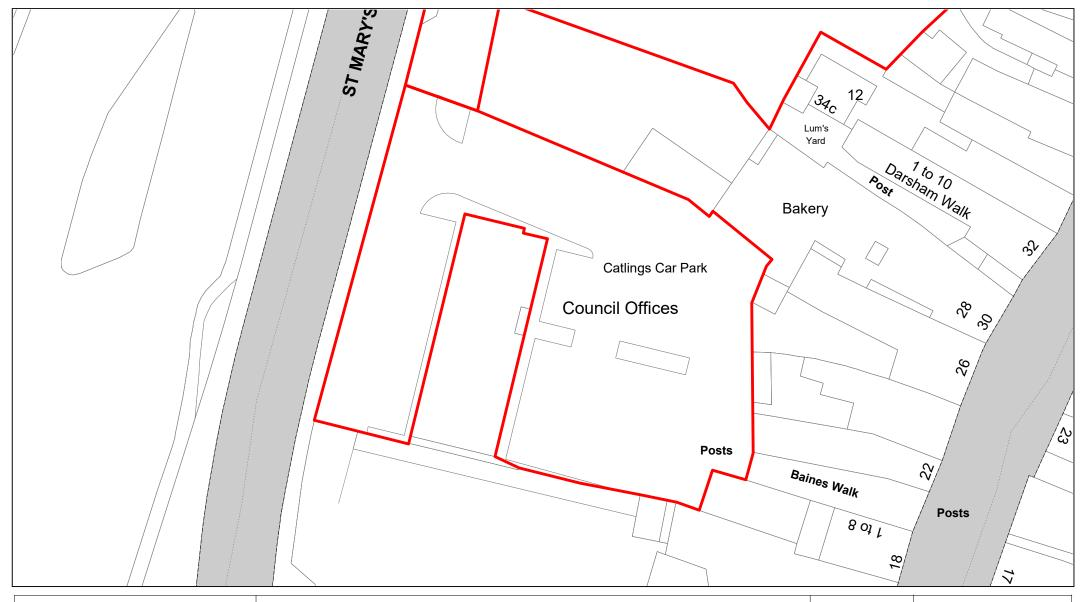




Saffron Meadow



| SCALE       | 1 : 500    |
|-------------|------------|
| DATE        | 19/02/2021 |
| DRAWING No. | 073        |
| DRAWN BY    | ВОМ        |
|             |            |

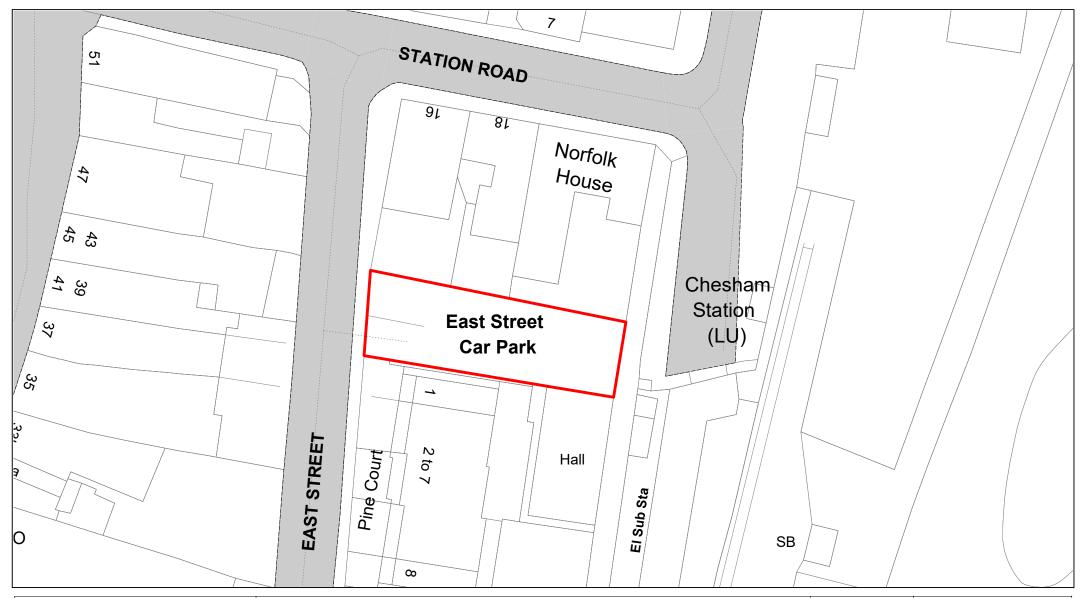




Catlings



| SCALE       | 1 : 500    |
|-------------|------------|
| DATE        | 19/02/2021 |
| DRAWING No. | 074        |
| DRAWN BY    | ВОМ        |
|             |            |





East Street



| SCALE       | 1 : 500    |
|-------------|------------|
| DATE        | 19/02/2021 |
| DRAWING No. | 075        |
| DRAWN BY    | ВОМ        |
|             |            |

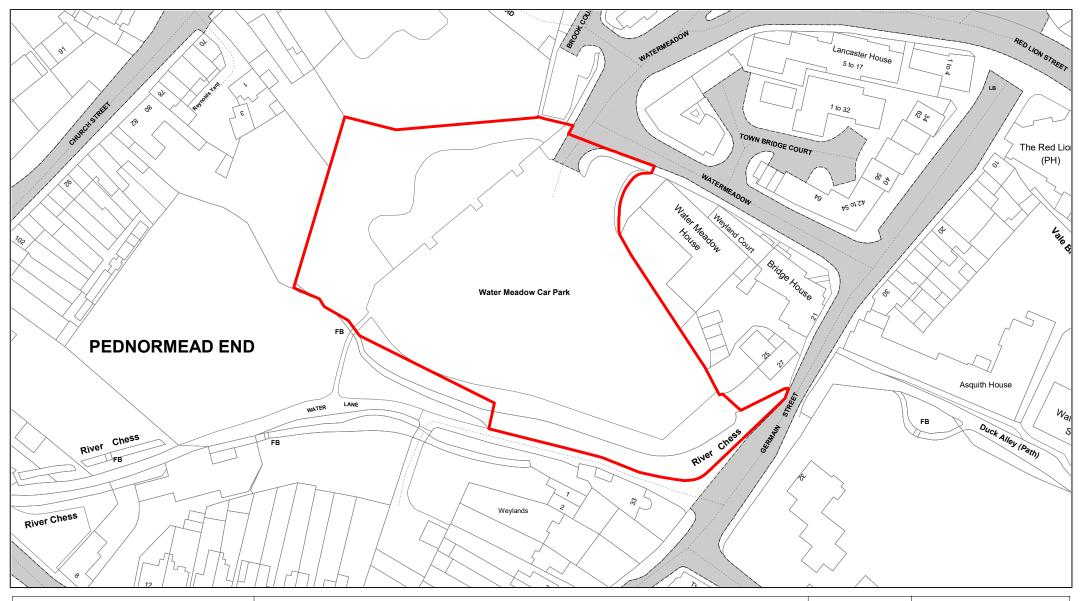




Star Yard



| SCALE       | 1 : 1250   |
|-------------|------------|
| DATE        | 19/02/2021 |
| DRAWING No. | 076        |
| DRAWN BY    | ВОМ        |
|             |            |



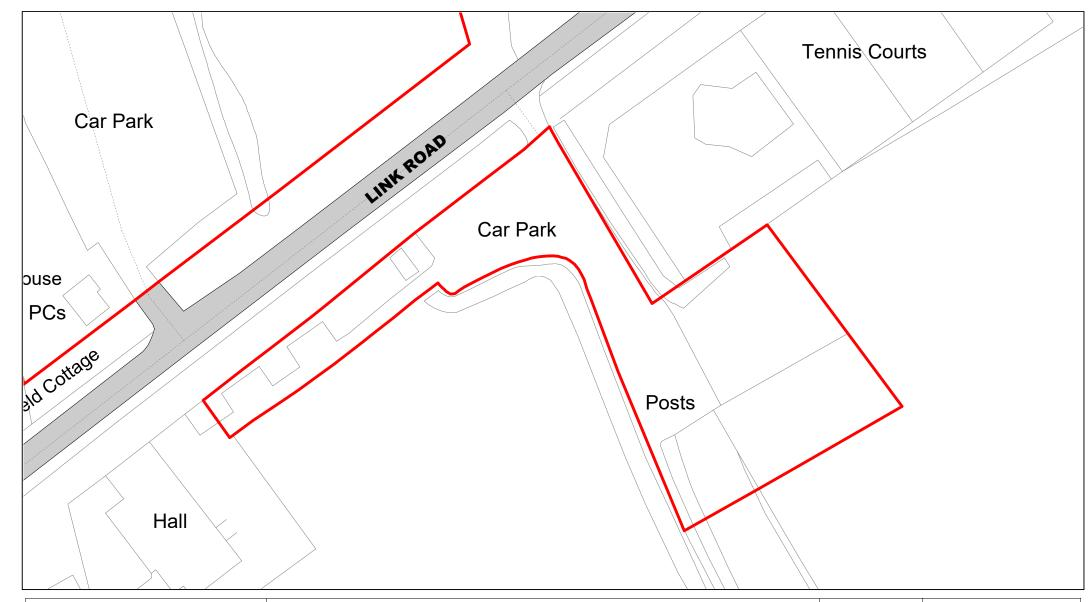


© Crown copyright. All rights reserved Buckinghamshire Council Licence No. 100021529 2020

Water Meadow



| SCALE       | 1 : 1000   |
|-------------|------------|
| DATE        | 19/02/2021 |
| DRAWING No. | 077        |
| DRAWN BY    | ВОМ        |
|             |            |

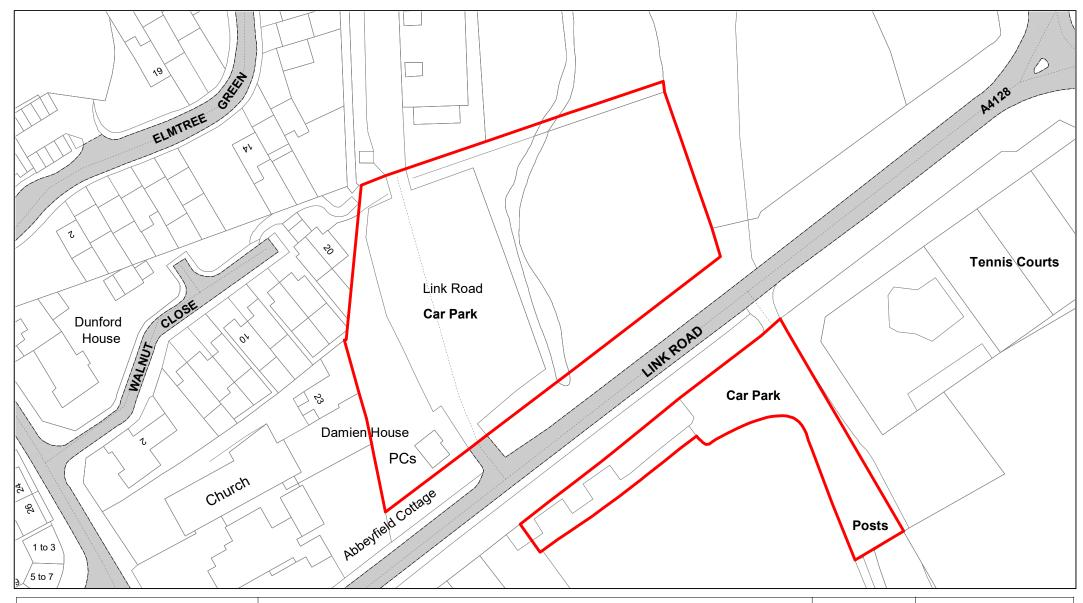




Buryfield



| SCALE       | 1 : 750 |
|-------------|---------|
| DATE        | TBC     |
| DRAWING No. | 078     |
| DRAWN BY    | IWT     |
|             |         |

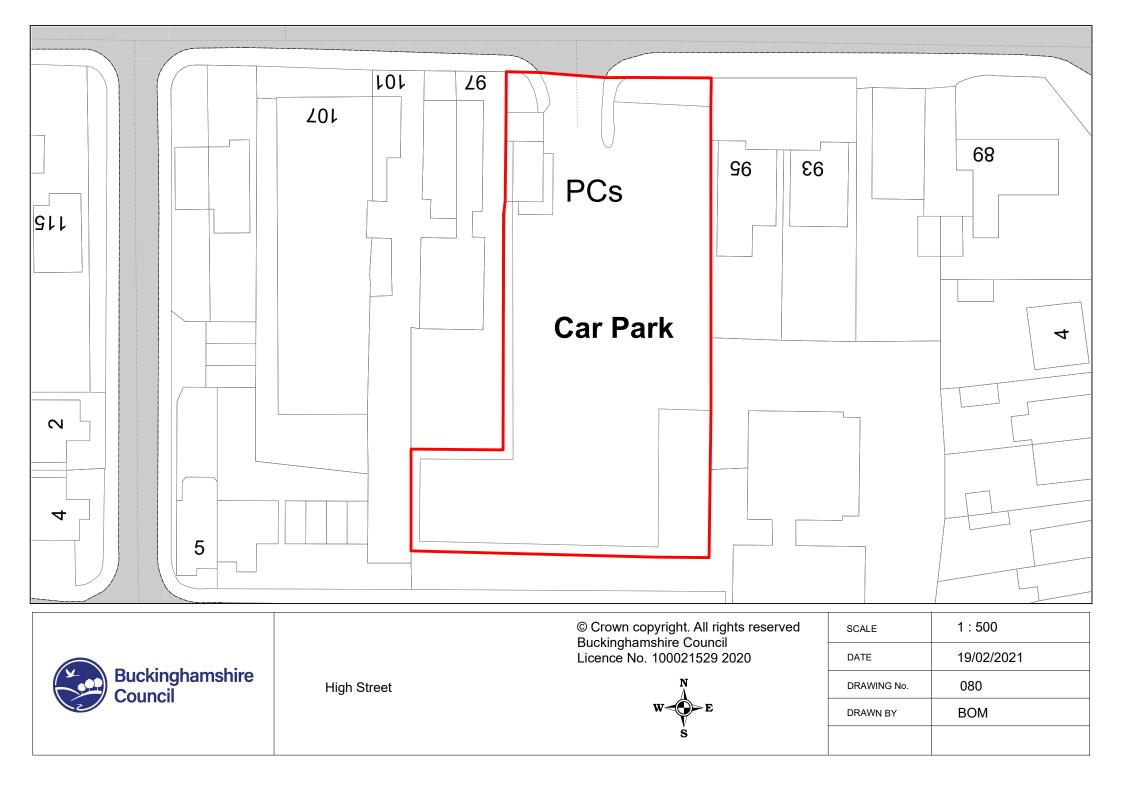


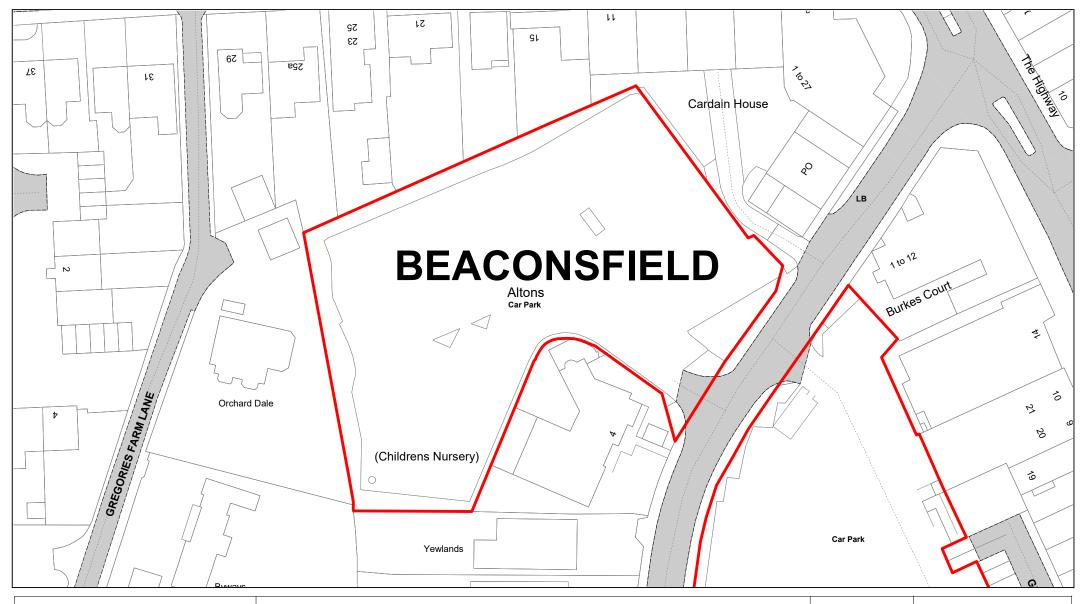


Link Road



| SCALE       | 1 : 1000   |
|-------------|------------|
| DATE        | 19/02/2021 |
| DRAWING No. | 079        |
| DRAWN BY    | ВОМ        |
|             |            |



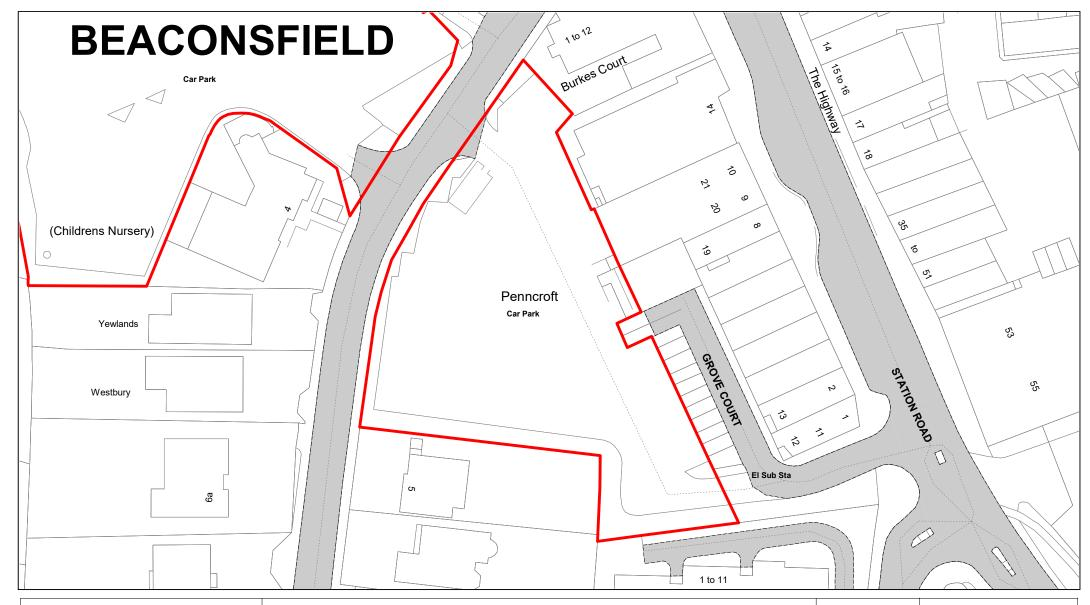




Altons, Burkes Road



| SCALE       | 1 : 750    |
|-------------|------------|
| DATE        | 19/02/2021 |
| DRAWING No. | 081        |
| DRAWN BY    | ВОМ        |
|             |            |

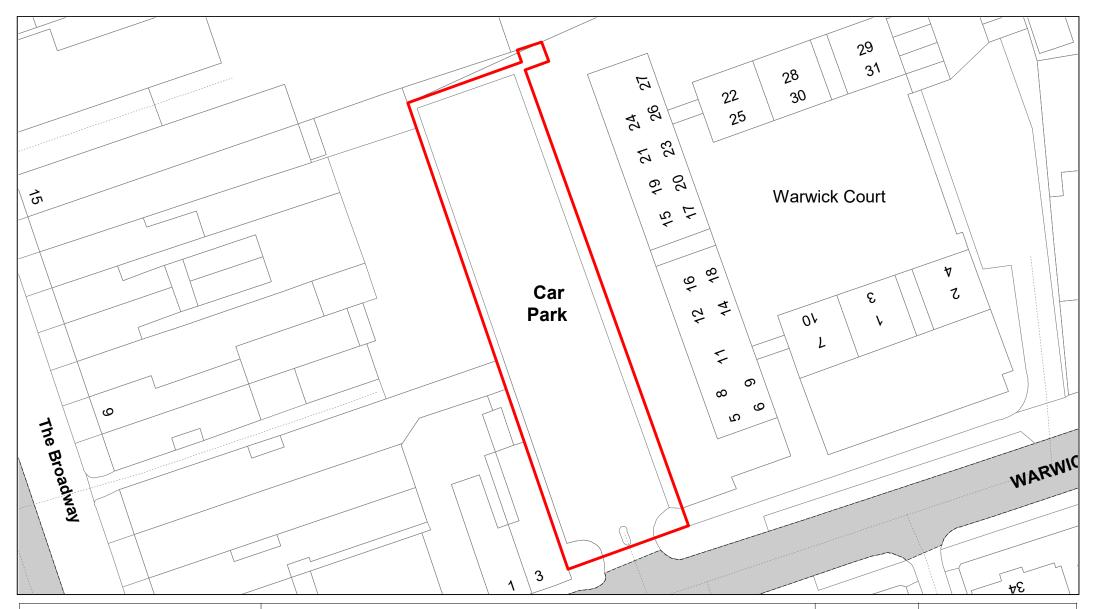




Penncroft, Burkes Road



| SCALE       | 1 : 750    |
|-------------|------------|
| DATE        | 19/02/2021 |
| DRAWING No. | 082        |
| DRAWN BY    | ВОМ        |
|             |            |





Warwick Road



| SCALE       | 1 : 500    |
|-------------|------------|
| DATE        | 19/02/2021 |
| DRAWING No. | 083        |
| DRAWN BY    | ВОМ        |
|             |            |





Jennery Lane



| SCALE       | 1 : 500    |
|-------------|------------|
| DATE        | 19/02/2021 |
| DRAWING No. | 084        |
| DRAWN BY    | ВОМ        |
|             |            |





**Neville Court** 



| SCALE       | 1 : 1250   |
|-------------|------------|
| DATE        | 19/02/2021 |
| DRAWING No. | 085        |
| DRAWN BY    | ВОМ        |
|             |            |

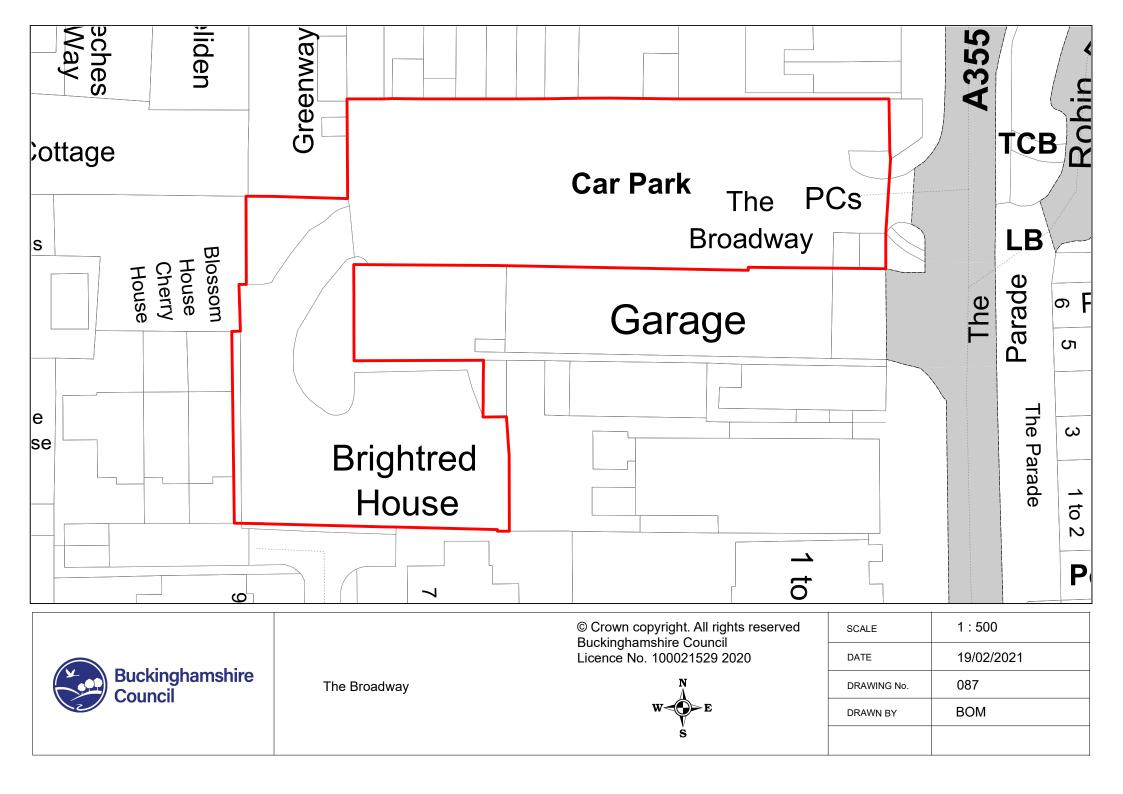




Summers Road



| SCALE       | 1 : 750    |
|-------------|------------|
| DATE        | 19/02/2021 |
| DRAWING No. | 086        |
| DRAWN BY    | ВОМ        |
|             |            |



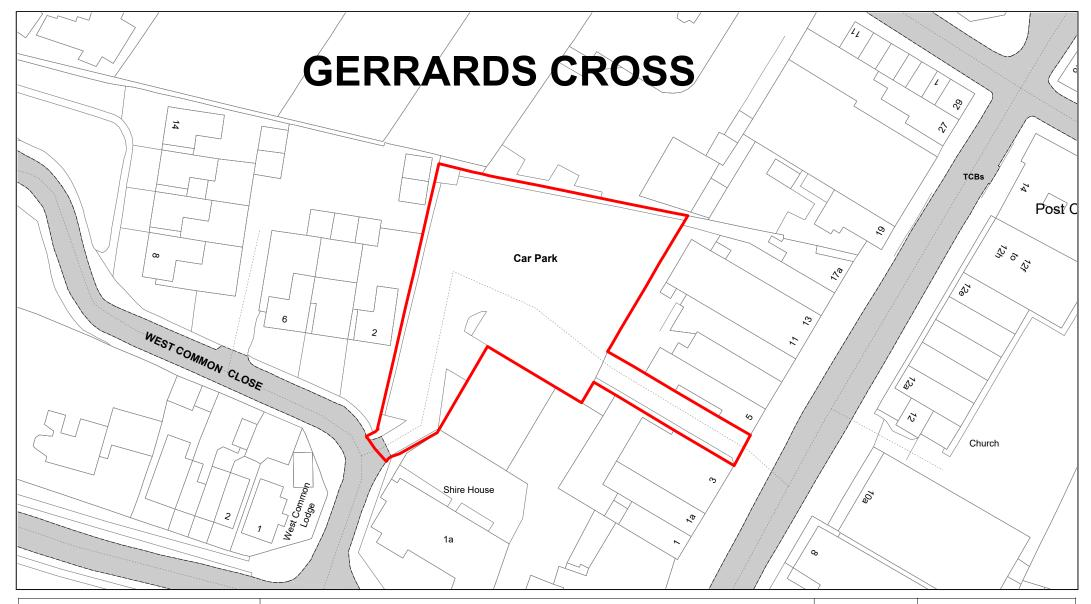




Bulstrode Way



| SCALE       | 1 : 500    |
|-------------|------------|
| DATE        | 19/02/2021 |
| DRAWING No. | 088        |
| DRAWN BY    | ВОМ        |
|             |            |

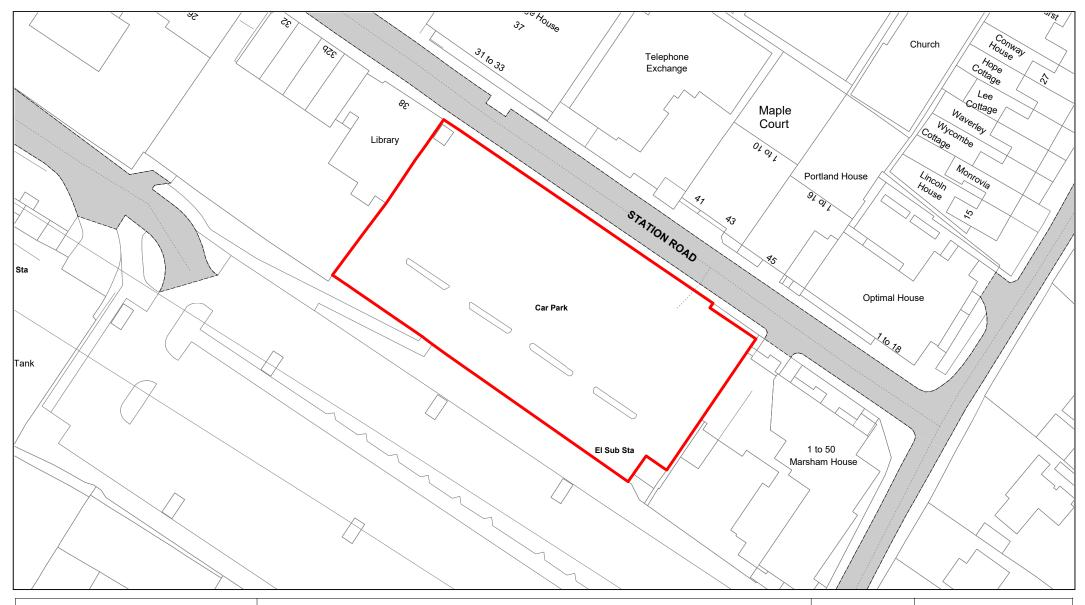




Packhorse Road



| SCALE       | 1 : 750    |
|-------------|------------|
| DATE        | 19/02/2021 |
| DRAWING No. | 089        |
| DRAWN BY    | ВОМ        |
|             |            |

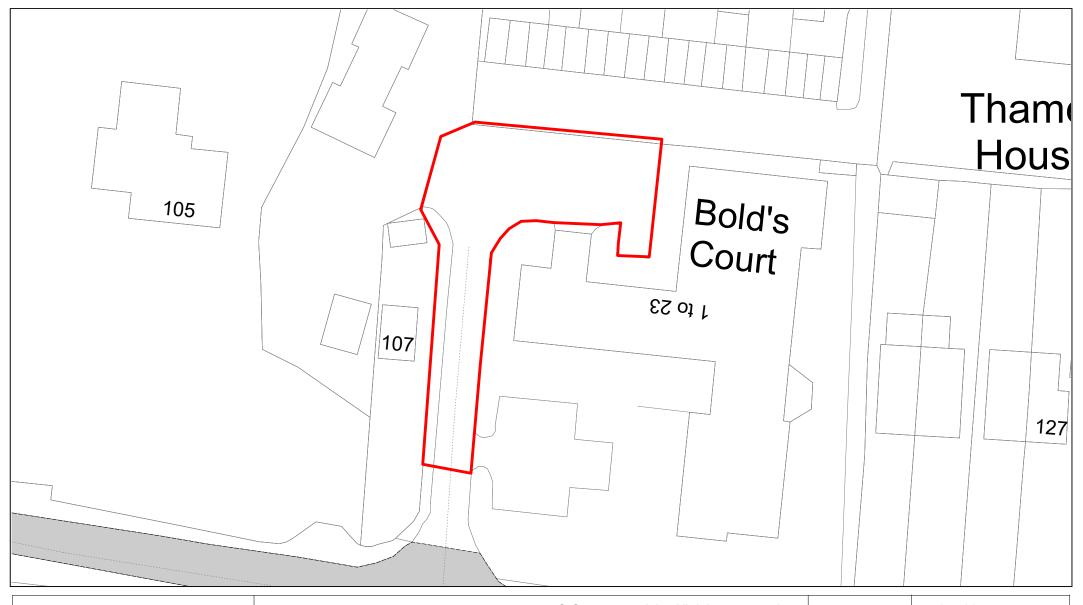




Station Road



| SCALE       | 1 : 750    |
|-------------|------------|
| DATE        | 19/02/2021 |
| DRAWING No. | 090        |
| DRAWN BY    | ВОМ        |
|             |            |

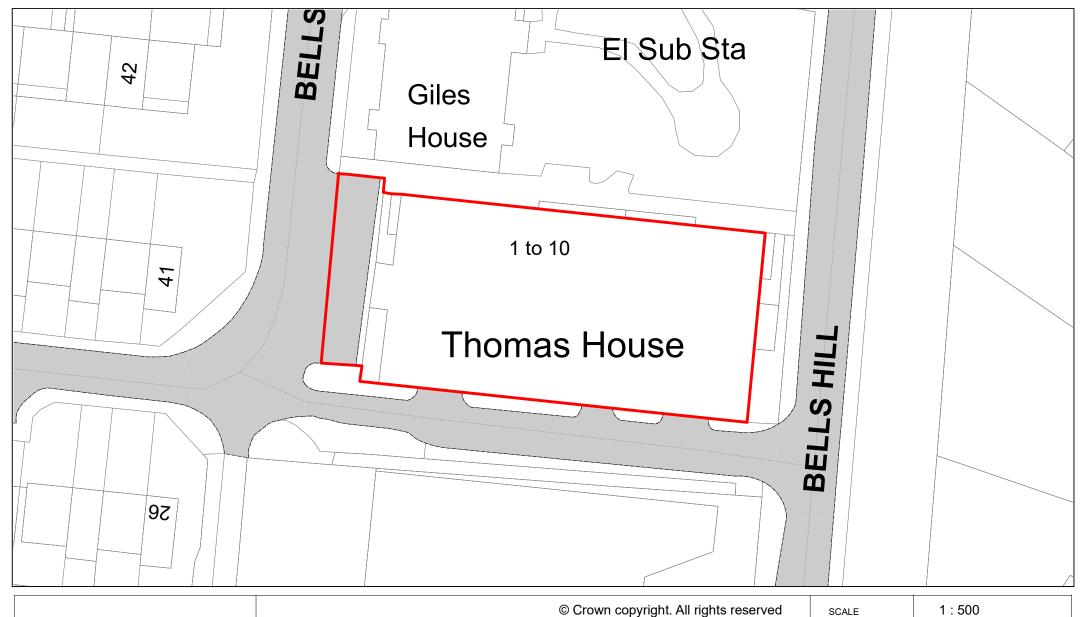




**Bolds Court** 



| SCALE       | 1 : 500    |
|-------------|------------|
| DATE        | 19/02/2021 |
| DRAWING No. | 091        |
| DRAWN BY    | ВОМ        |
|             |            |

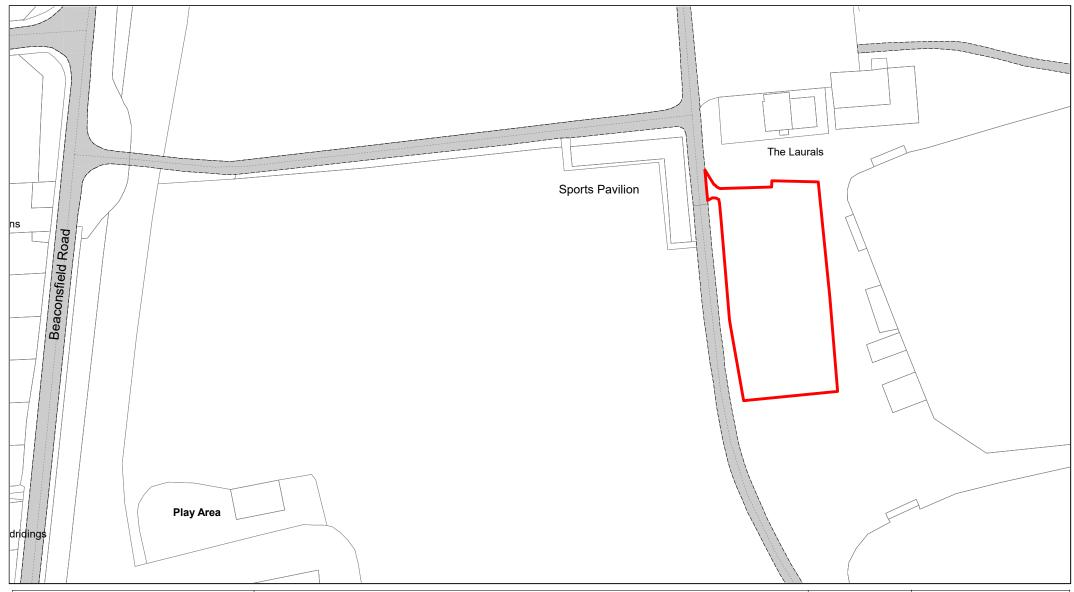




Bells Hill Green



| SCALE       | 1 : 500    |
|-------------|------------|
| DATE        | 19/02/2021 |
| DRAWING No. | 092        |
| DRAWN BY    | ВОМ        |
|             |            |

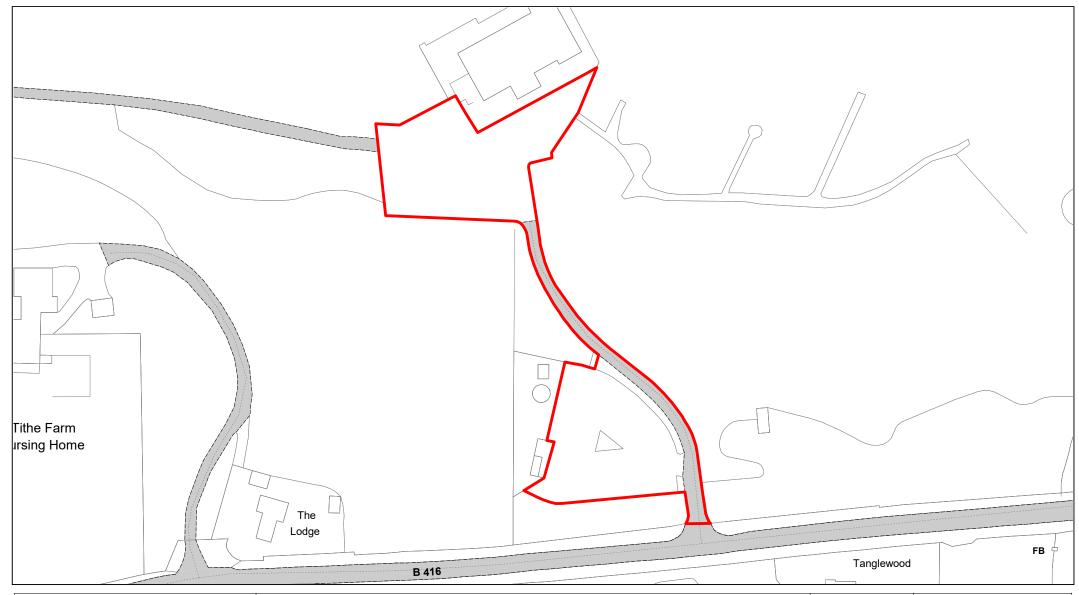




Farnham Park Playing Fields



| SCALE       | 1 : 1250   |
|-------------|------------|
| DATE        | 19/02/2021 |
| DRAWING No. | 093        |
| DRAWN BY    | ВОМ        |
|             |            |

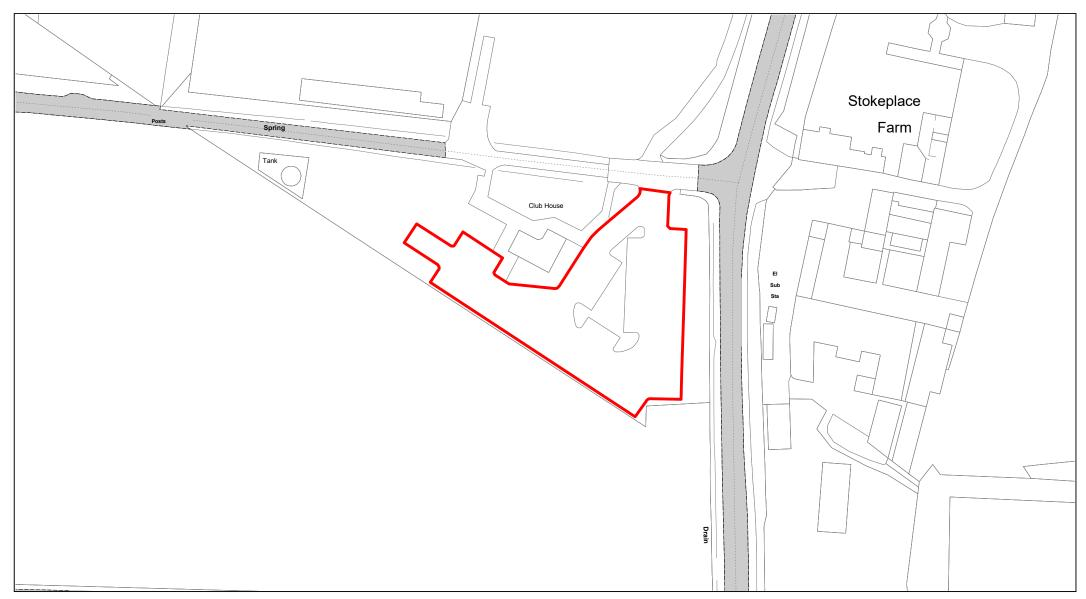




South Buckinghamshire Golf Club



| SCALE       | 1 : 1250   |
|-------------|------------|
| DATE        | 19/02/2021 |
| DRAWING No. | 094        |
| DRAWN BY    | ВОМ        |
|             |            |





South Buckinghamshire Golf Academy



| SCALE       | 1 : 1000   |
|-------------|------------|
| DATE        | 19/02/2021 |
| DRAWING No. | 095        |
| DRAWN BY    | вом        |
|             |            |

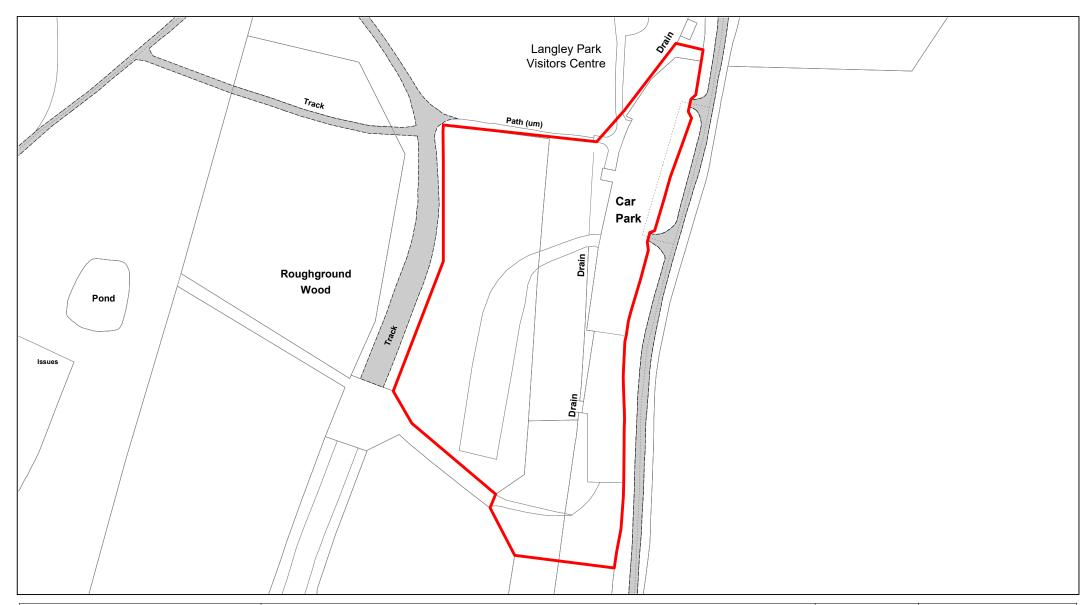




Black Park Country Park



| SCALE       | 1 : 1750   |
|-------------|------------|
| DATE        | 19/02/2021 |
| DRAWING No. | 096        |
| DRAWN BY    | ВОМ        |
|             |            |

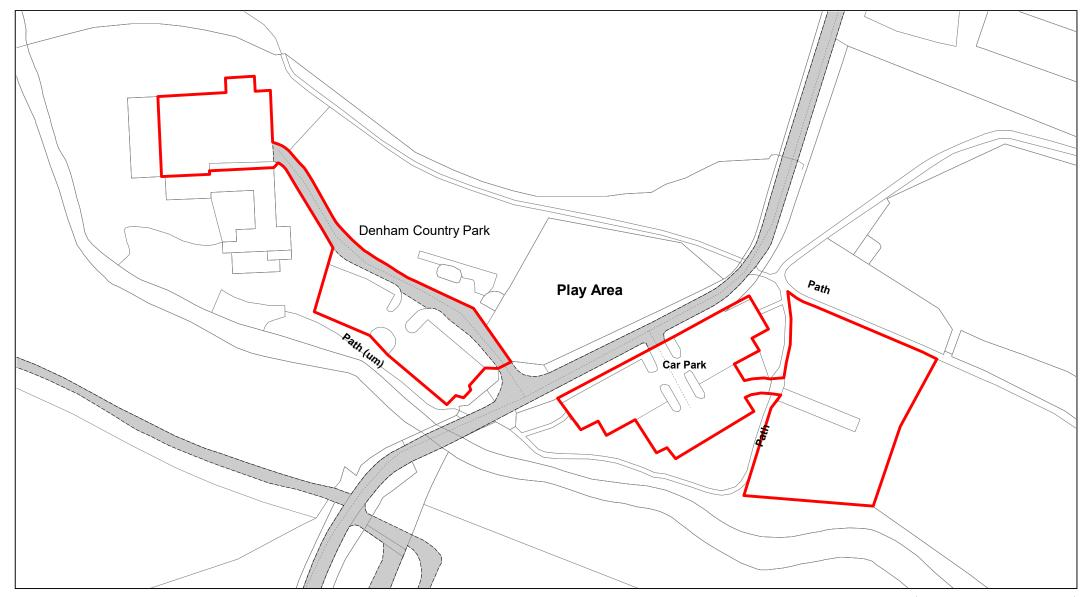




Langley Park Country Park



| SCALE       | 1 : 1500   |
|-------------|------------|
| DATE        | 19/02/2021 |
| DRAWING No. | 097        |
| DRAWN BY    | ВОМ        |
|             |            |

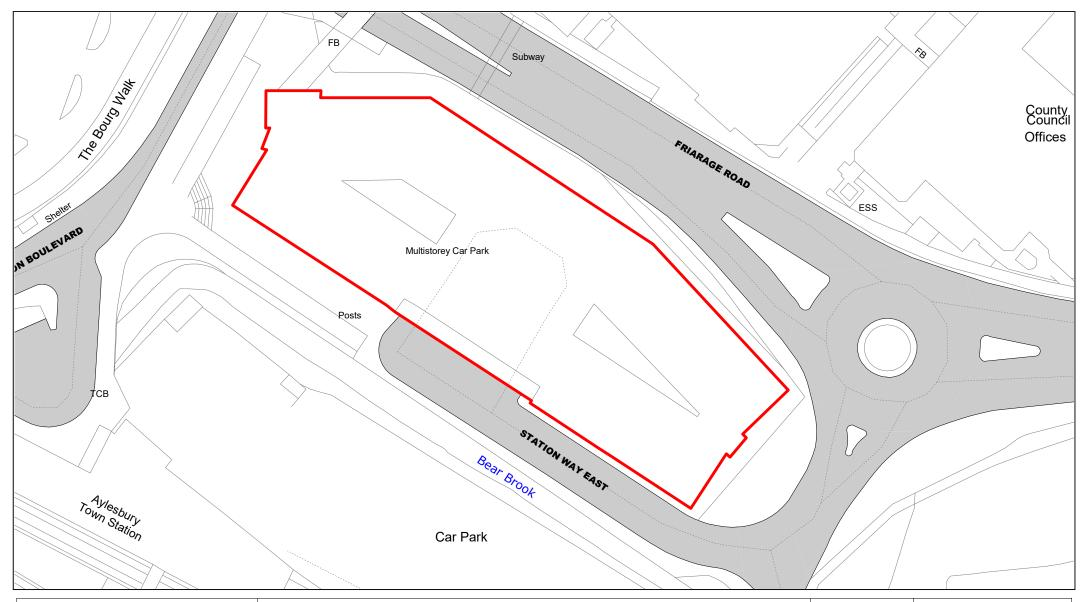




Denham Country Park



| SCALE       | 1 : 1250   |
|-------------|------------|
| DATE        | 19/02/2021 |
| DRAWING No. | 098        |
| DRAWN BY    | ВОМ        |
|             |            |



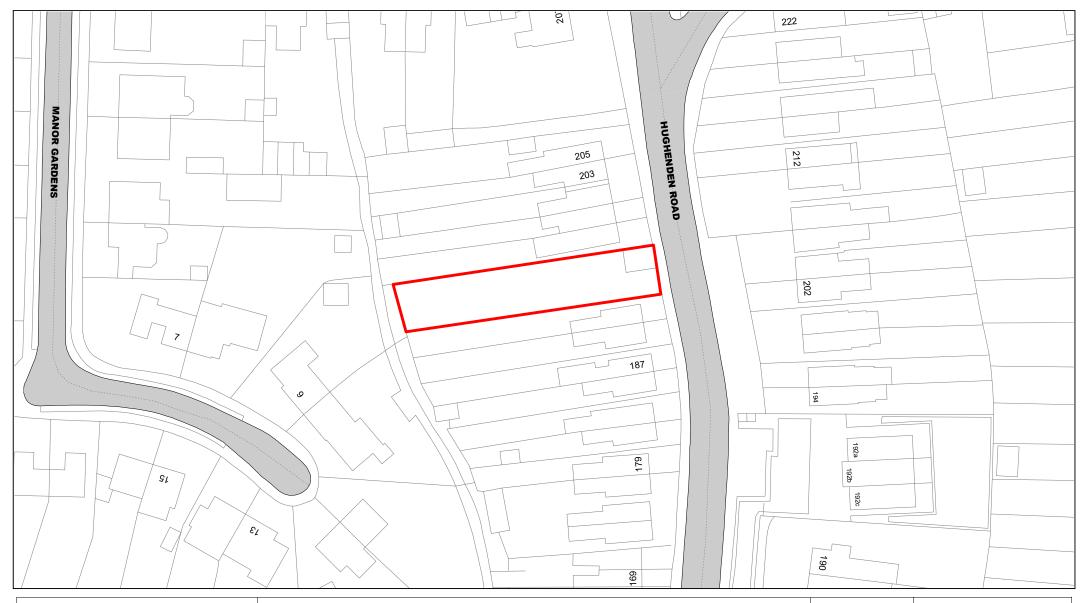


© Crown copyright. All rights reserved Buckinghamshire Council Licence No. 100021529 2021

Friars Square Shopping Car Park, Station Way East



| SCALE       | 1 : 750 |
|-------------|---------|
| DATE        | TBC     |
| DRAWING No. | 099     |
| DRAWN BY    | IWT     |
|             |         |





Hughenden Road



| SCALE       | 1 : 750 |
|-------------|---------|
| DATE        | TBC     |
| DRAWING No. | 100     |
| DRAWN BY    | IWT     |
|             |         |