

THE BUCKINGHAMSHIRE COUNCIL (PROHIBITION OF LOADING, WAITING AND STOPPING) AND (ON-STREET PARKING PLACES) (AMENDMENT 014) ORDER 2024

BUCKINGHAMSHIRE COUNCIL (hereinafter referred to as "the Council") in exercise of the powers under the Road Traffic Regulation Act 1984, (as amended) ("the Act"), and of all other enabling powers, and having regard to Section 122 of the Act and after consultation with the Chief Officer of Police in accordance with Part III and Part IV of Schedule 9 to the Act, hereby make the following order:-

- This Order shall come into operation on 4th September 2024 and may be cited as "The Buckinghamshire Council (Prohibition of Waiting, Loading and Stopping) and (On-Street Parking Places) Order 2021 (Amendment 014) Order 2024"
- 2. "The Buckinghamshire Council (Prohibition of Waiting, Loading and Stopping) and (On-Street Parking Places) Order 2021 is varied as follows:

a. Amend map tile	es as follows:				
Area Code: AQ24	Revision No.	N/A	Is replaced by	Revision No.	0
Area Code: AR47	Revision No.	0	Is replaced by	Revision No.	1
Area Code: BM49	Revision No.	N/A	Is replaced by	Revision No.	0
Area Code: BR40	Revision No.	0	Is replaced by	Revision No.	1
Area Code: CU34	Revision No.	N/A	Is replaced by	Revision No.	0
Area Code: DO45	Revision No.	N/A	Is replaced by	Revision No.	0
Area Code: DP45	Revision No.	N/A	Is replaced by	Revision No.	0
Area Code: DP47	Revision No.	N/A	Is replaced by	Revision No.	0
Area Code: DP50	Revision No.	N/A	Is replaced by	Revision No.	0
Area Code: DQ47	Revision No.	0	Is replaced by	Revision No.	1
Area Code: DR46	Revision No.	N/A	Is replaced by	Revision No.	0
Area Code: DR49	Revision No.	0	Is replaced by	Revision No.	1
Area Code: DR50	Revision No.	0	Is replaced by	Revision No.	1
Area Code: DS48	Revision No.	1	Is replaced by	Revision No.	2
Area Code: DS52	Revision No.	0	Is replaced by	Revision No.	1
Area Code: DT45	Revision No.	0	Is replaced by	Revision No.	1
Area Code: DU46	Revision No.	0	Is replaced by	Revision No.	1
Area Code: DU53	Revision No.	0	Is replaced by	Revision No.	1
Area Code: DV47	Revision No.	0	Is replaced by	Revision No.	1
Area Code: DV48	Revision No.	0	Is replaced by	Revision No.	1
Area Code: DV51	Revision No.	0	Is replaced by	Revision No.	1
Area Code: DV53	Revision No.	0	Is replaced by	Revision No.	1
Area Code: DW48	Revision No.	0	Is replaced by	Revision No.	1
Area Code: DX47	Revision No.	0	Is replaced by	Revision No.	1
Area Code: DX52	Revision No.	0	Is replaced by	Revision No.	1
Area Code: DX53	Revision No.	0	Is replaced by	Revision No.	1
Area Code: DY47	Revision No.	0	Is replaced by	Revision No.	1
Area Code: DY52	Revision No.	0	Is replaced by	Revision No.	1
Area Code: DY53	Revision No.	N/A	Is replaced by	Revision No.	0
Area Code: DY54	Revision No.	N/A	Is replaced by	Revision No.	0
Area Code: DZ49	Revision No.	N/A	Is replaced by	Revision No.	0
Area Code: DZ50	Revision No.	0	Is replaced by	Revision No.	1
Area Code: DZ52	Revision No.	N/A	Is replaced by	Revision No.	0
Area Code: DZ53	Revision No.	N/A	Is replaced by	Revision No.	0
Area Code: DZ54	Revision No.	N/A	Is replaced by	Revision No.	0
				•	

a. Amend map tiles as follows:

Area Code: EA49	Revision No.	N/A	Is replaced by	Revision No.	0
Area Code: EA49 Area Code: FH47	Revision No.	0	Is replaced by	Revision No.	1
Area Code: FM77	Revision No.	1	Is replaced by	Revision No.	2
Area Code: FN76	Revision No.	0	Is replaced by	Revision No.	1
Area Code: FN78	Revision No.	1	Is replaced by	Revision No.	2
Area Code: FU61	Revision No.	0	Is replaced by	Revision No.	1
Area Code: FU79	Revision No.	0	Is replaced by	Revision No.	1
Area Code: FV78	Revision No.	0	Is replaced by	Revision No.	1
Area Code: FW79	Revision No.	0	Is replaced by	Revision No.	1
Area Code: GG81	Revision No.	0	Is replaced by	Revision No.	1
Area Code: GG82	Revision No.	N/A	Is replaced by	Revision No.	0
Area Code: GH81	Revision No.	0	Is replaced by	Revision No.	1
Area Code: GT66	Revision No.	0	Is replaced by	Revision No.	1
Area Code: GV62	Revision No.	0	Is replaced by	Revision No.	1
Area Code: GV66	Revision No.	N/A	Is replaced by	Revision No.	0
Area Code: GW65	Revision No.	0	Is replaced by	Revision No.	1
Area Code: GW66	Revision No.	N/A	Is replaced by	Revision No.	0
Area Code: GW60	Revision No.	0	Is replaced by	Revision No.	1
Area Code: GX65	Revision No.	N/A	Is replaced by	Revision No.	0
Area Code: GX67	Revision No.	0	Is replaced by	Revision No.	1
Area Code: GZ54	Revision No.	1	Is replaced by	Revision No.	2
Area Code: GZ62	Revision No.	0	Is replaced by	Revision No.	1
Area Code: HD79	Revision No.	0	Is replaced by	Revision No.	1
Area Code: HE79	Revision No.	0	Is replaced by	Revision No.	1
Area Code: HE79	Revision No.	0	Is replaced by	Revision No.	1
Area Code: HJ83	Revision No.	N/A	Is replaced by	Revision No.	0
Area Code: HK74	Revision No.	1	Is replaced by	Revision No.	2
Area Code: HK75	Revision No.	0	Is replaced by	Revision No.	1
Area Code: HL74	Revision No.	0	Is replaced by	Revision No.	1
Area Code: HM65	Revision No.	0	Is replaced by	Revision No.	1
Area Code: HM67	Revision No.	0	Is replaced by	Revision No.	1
Area Code: HP69	Revision No.	N/A	Is replaced by	Revision No.	0
Area Code: HQ68	Revision No.	0	Is replaced by	Revision No.	1
Area Code: HR68	Revision No.	0	Is replaced by	Revision No.	1
Area Code: HS68	Revision No.	0	Is replaced by	Revision No.	1
Area Code: HU94	Revision No.	0	Is replaced by	Revision No.	1
Area Code: HV64	Revision No.	0	Is replaced by	Revision No.	1
Area Code: HW55	Revision No.	0	Is replaced by	Revision No.	1
Area Code: HW57	Revision No.	0	Is replaced by	Revision No.	1
Area Code: HX55	Revision No.	0	Is replaced by	Revision No.	1
Area Code: HX57	Revision No.	0	Is replaced by	Revision No.	1
Area Code: HY55	Revision No.	0	Is replaced by	Revision No.	1
Area Code: HY57	Revision No.	0	Is replaced by	Revision No.	1
Area Code: HZ56	Revision No.	1	Is replaced by	Revision No.	2
Area Code: HZ57	Revision No.	1	Is replaced by	Revision No.	2
Area Code: IA54	Revision No.	0	Is replaced by	Revision No.	1
Area Code: IA56	Revision No.	2	Is replaced by	Revision No.	3
Area Code: IB57	Revision No.	1	Is replaced by	Revision No.	2
Area Code: IG78	Revision No.	1	Is replaced by	Revision No.	2
Area Code: IK91	Revision No.	0	Is replaced by	Revision No.	1
Area Code: IL91	Revision No.	0	Is replaced by	Revision No.	1
Area Code: IS70	Revision No.	N/A	Is replaced by	Revision No.	0
Area Code: IU92	Revision No.	0	Is replaced by	Revision No.	1
Area Code: IU93	Revision No.	0	Is replaced by	Revision No.	1
Area Code: IV91	Revision No.	0	Is replaced by	Revision No.	1
Area Code: IV92	Revision No.	0	Is replaced by	Revision No.	1
Area Code: IV93	Revision No.	1	Is replaced by	Revision No.	2

b. To update s	chedules No.2, 3 and 5.
----------------	-------------------------

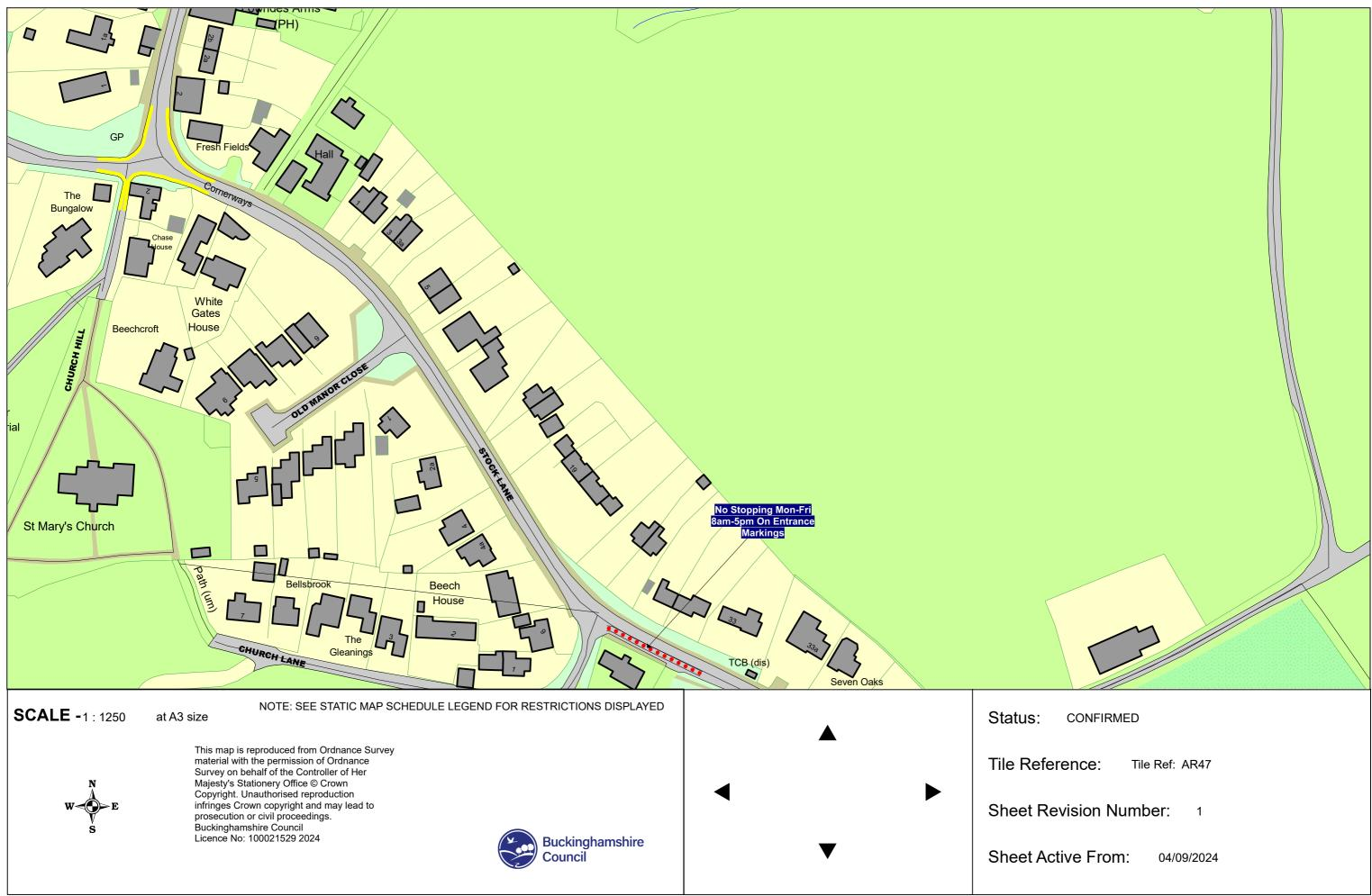
	, , , , , , , , , , , , , , , , , , , ,	
Schedule 2 BC-2021/STATIC/013.	is replaced by	Schedule 2 BC-2021/STATIC/014
Schedule 3 BC-2021/STATIC/003.	is replaced by	Schedule 3 BC-2021/STATIC/004
Schedule 5 BC-2021/STATIC/003.	is replaced by	Schedule 5 BC-2021/STATIC/004

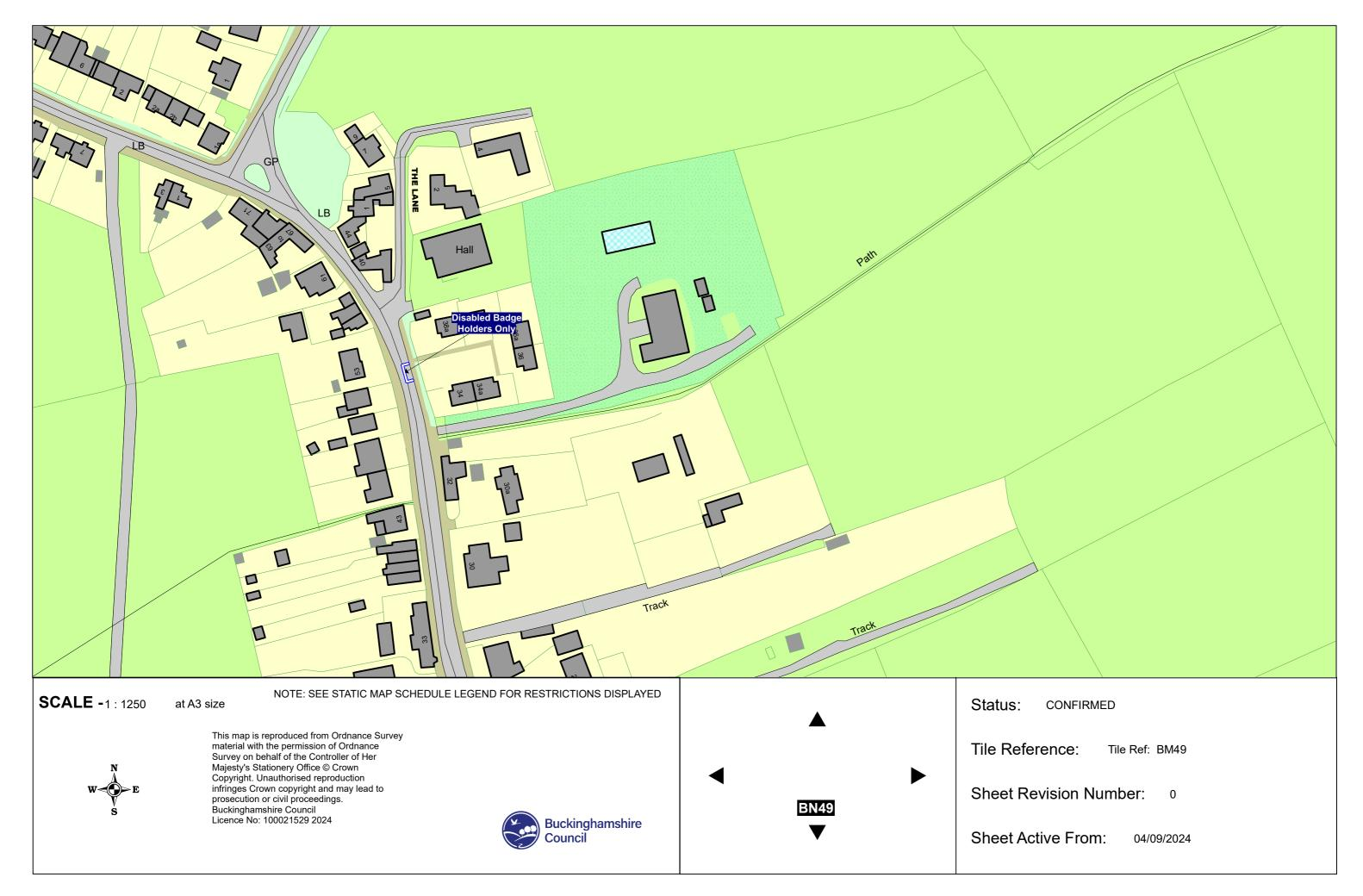
The common seal of **Buckinghamshire Council**

Authorised signatory

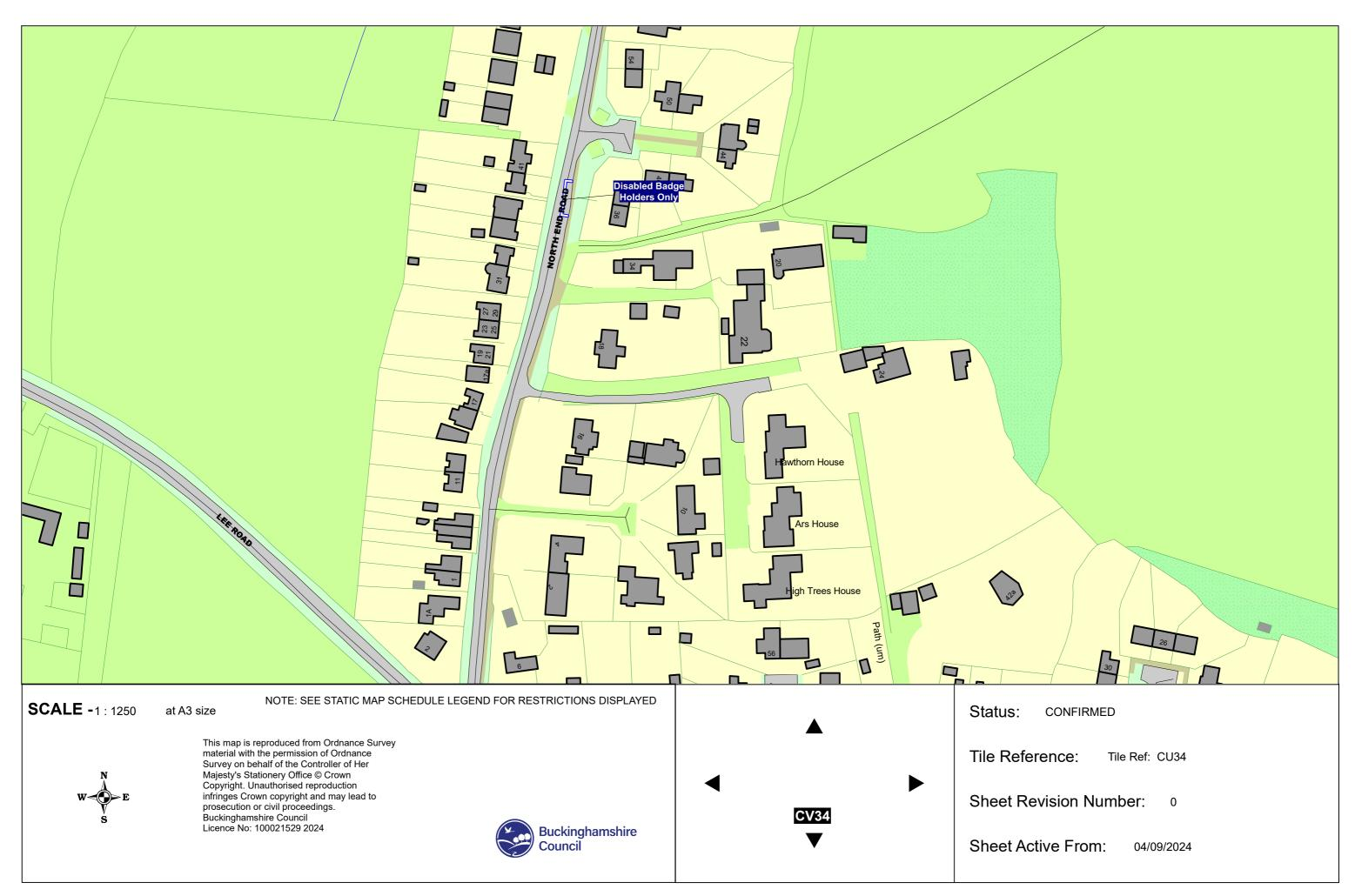
Order Ref. BC-2021/STATIC/014

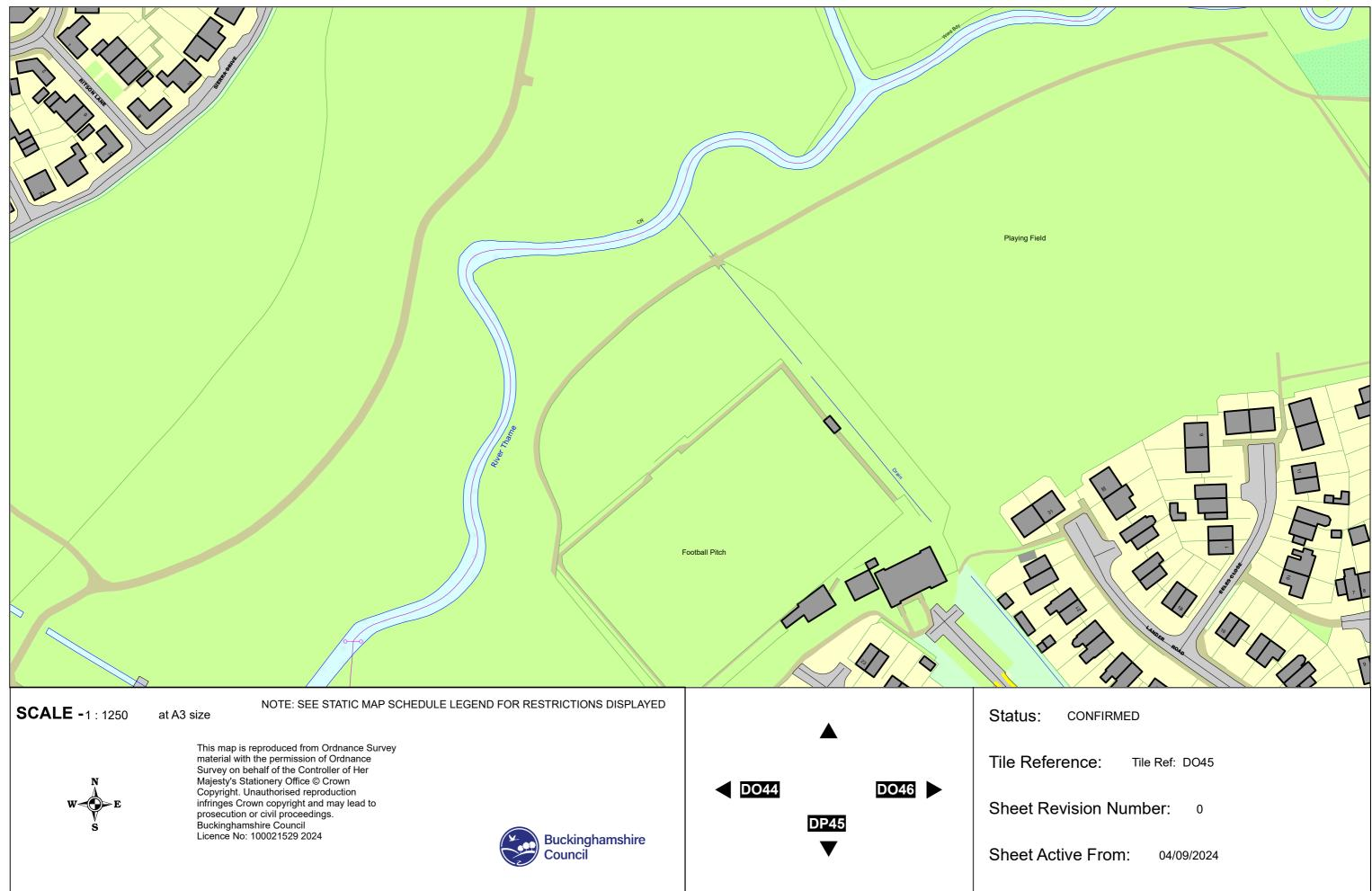


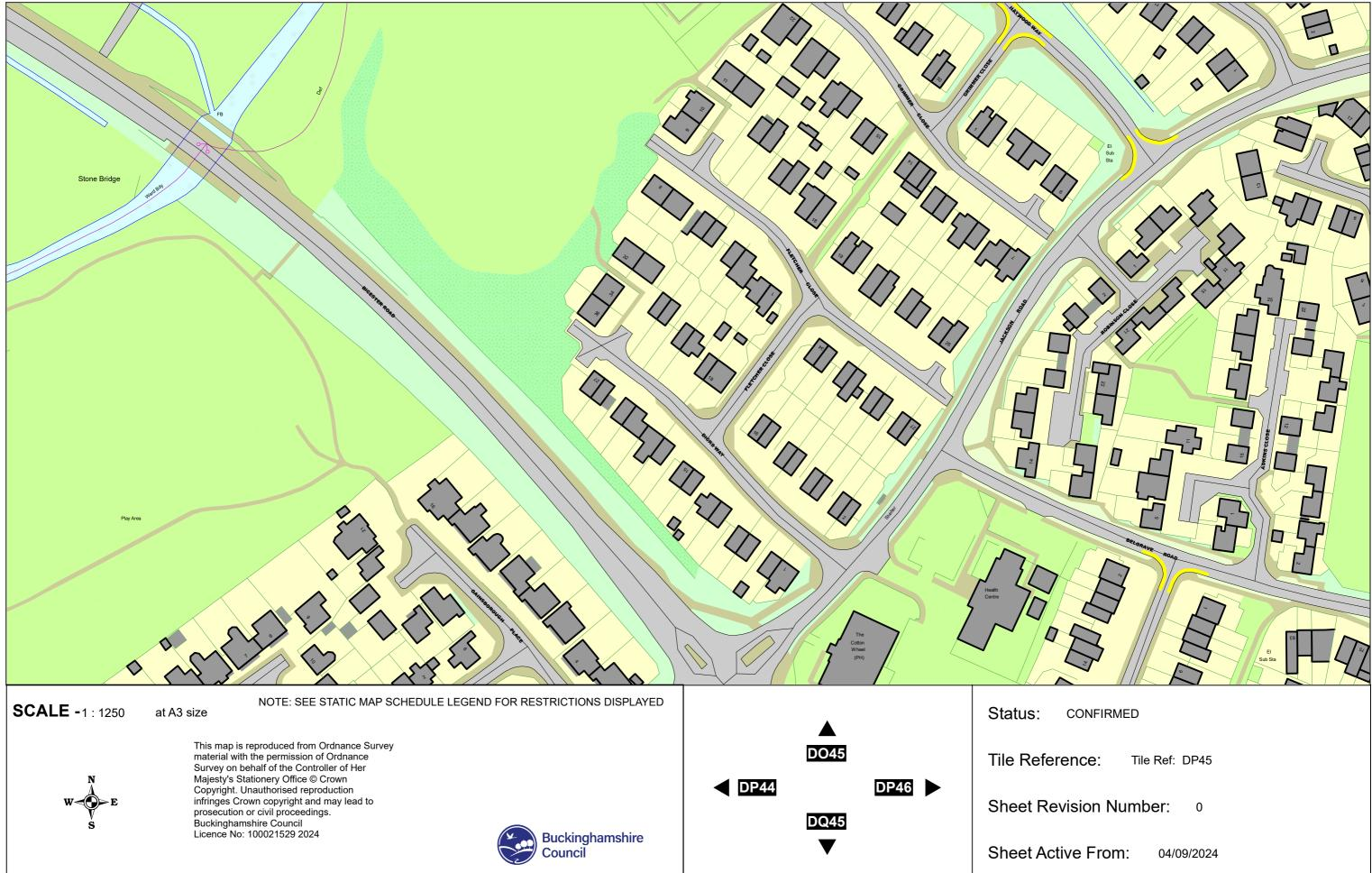


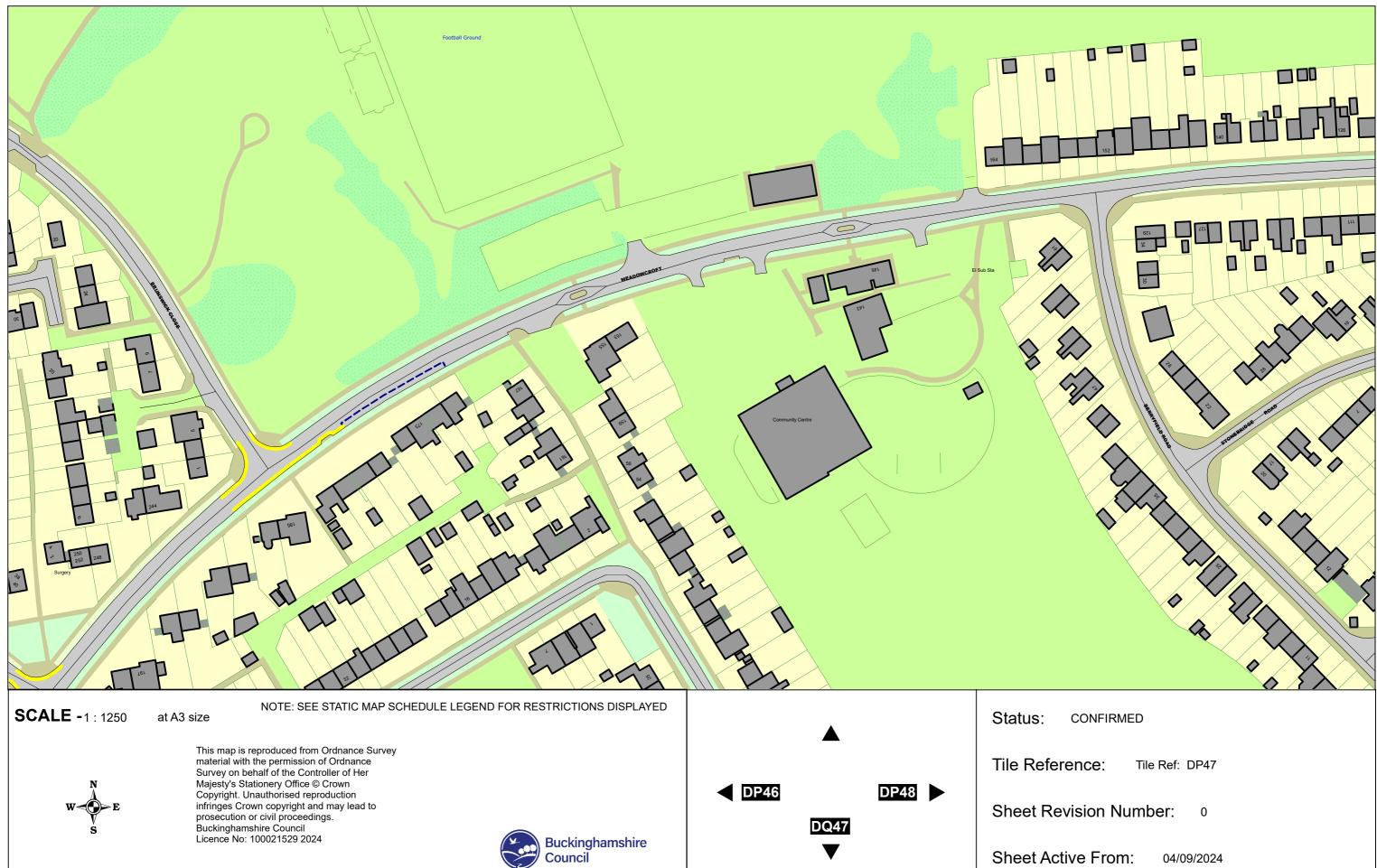


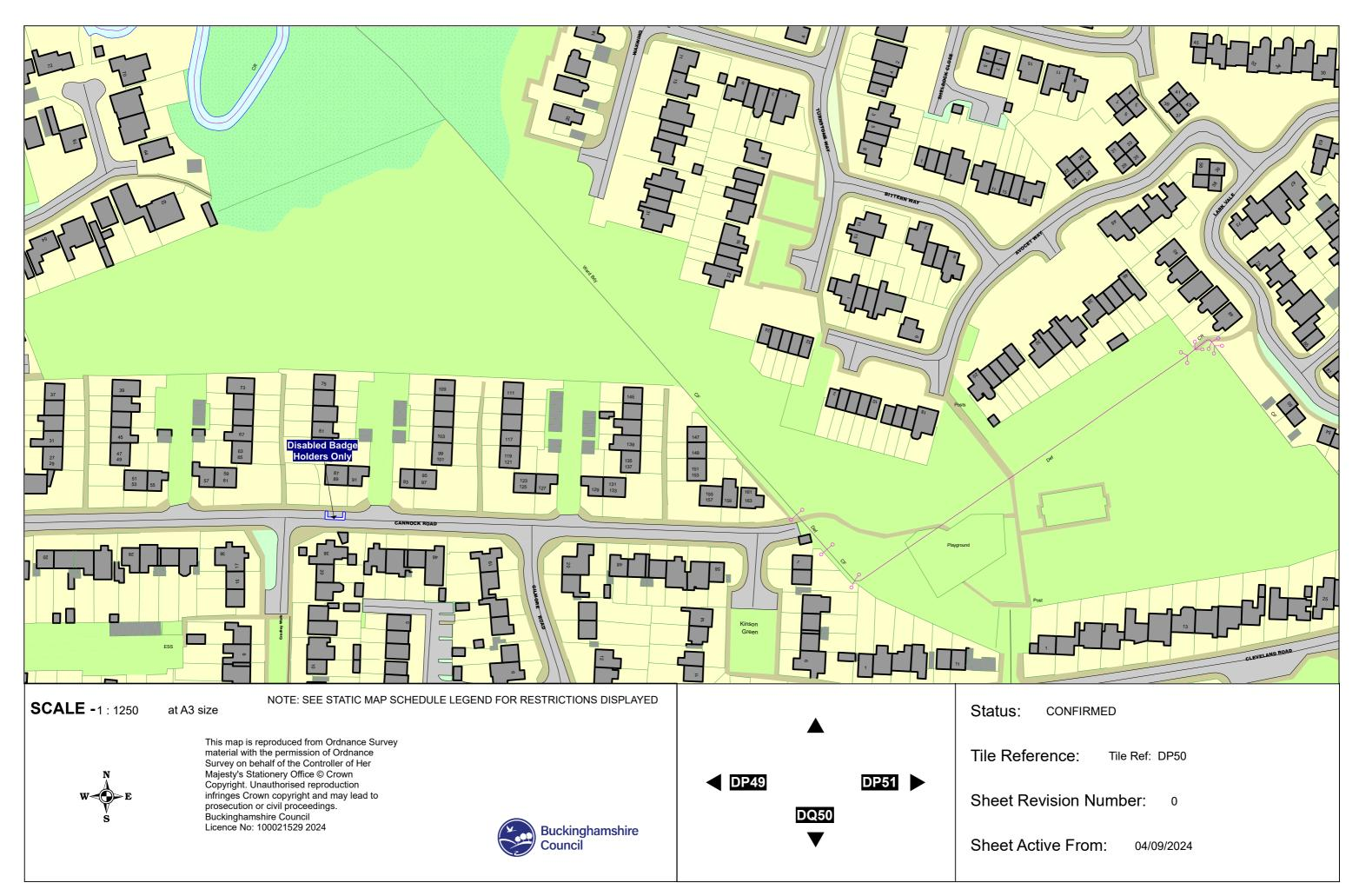


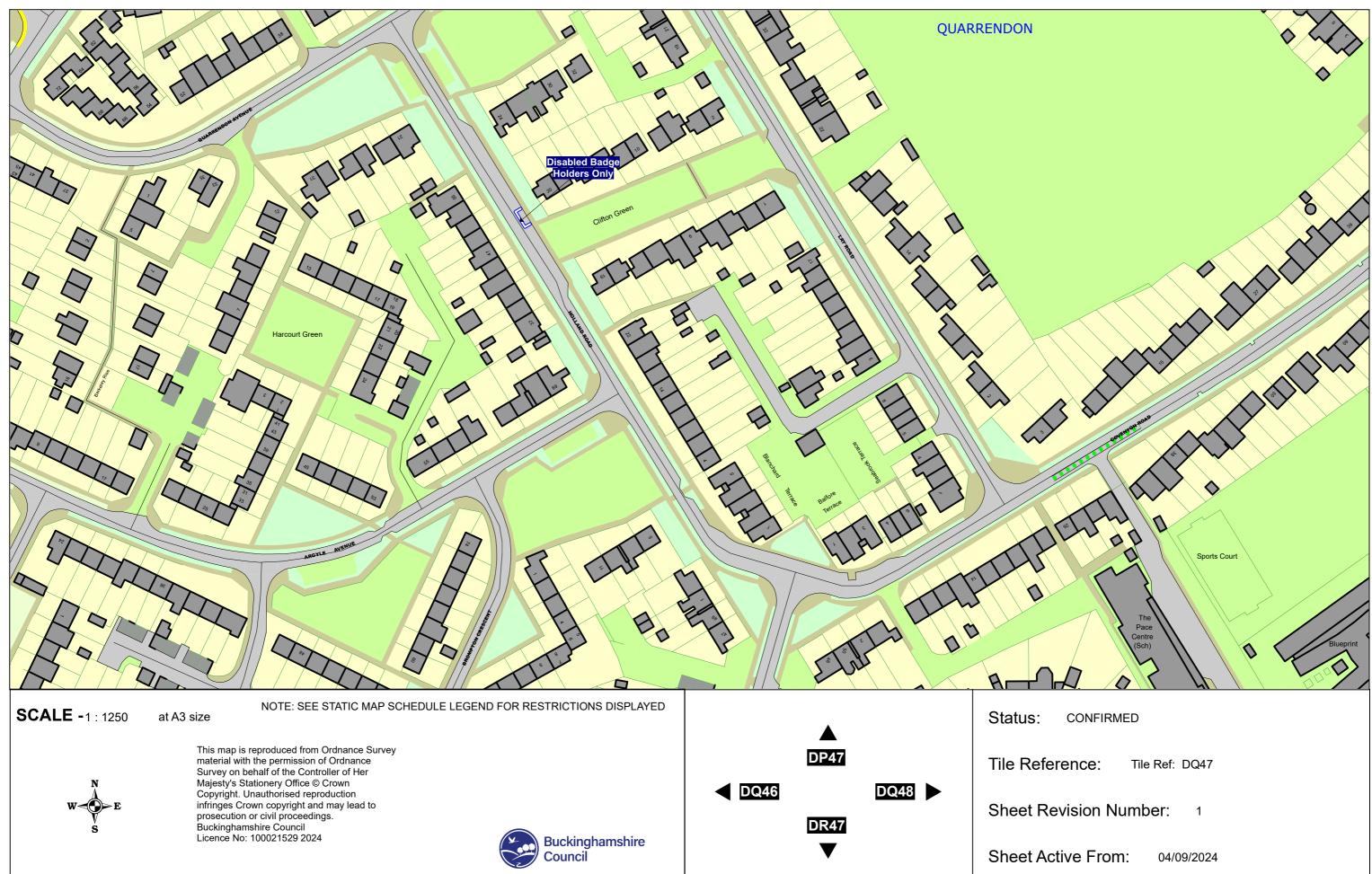


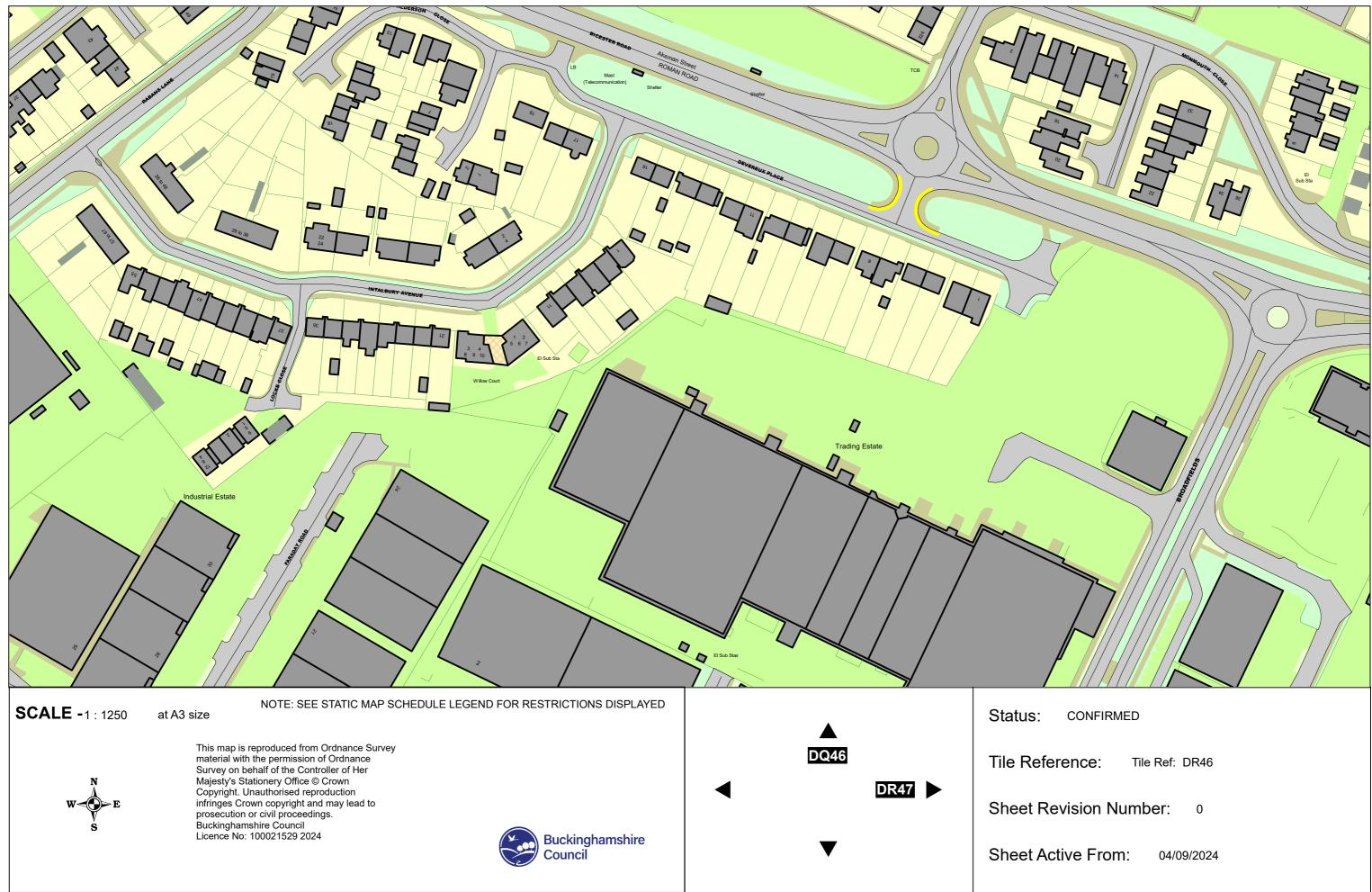


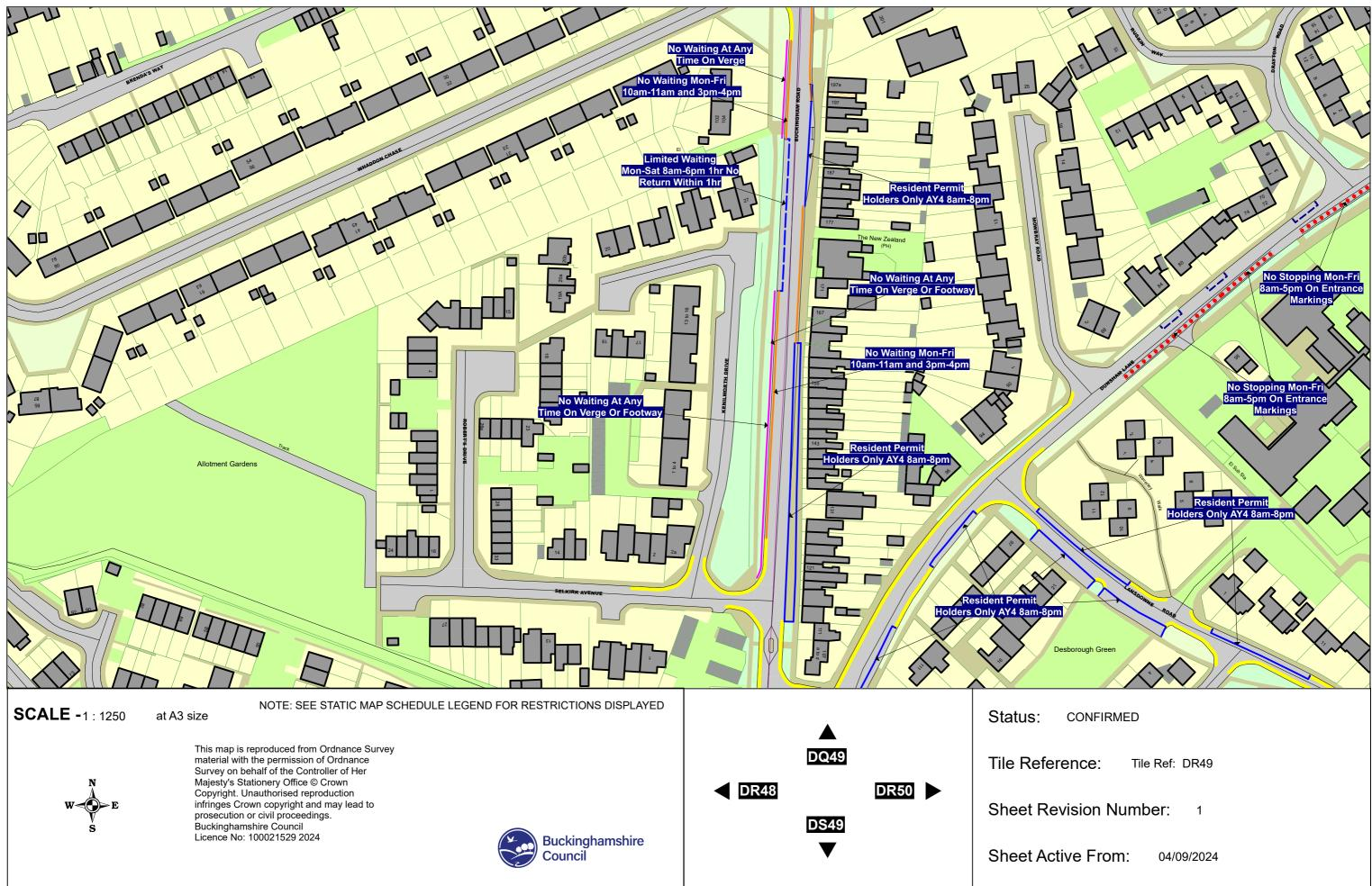




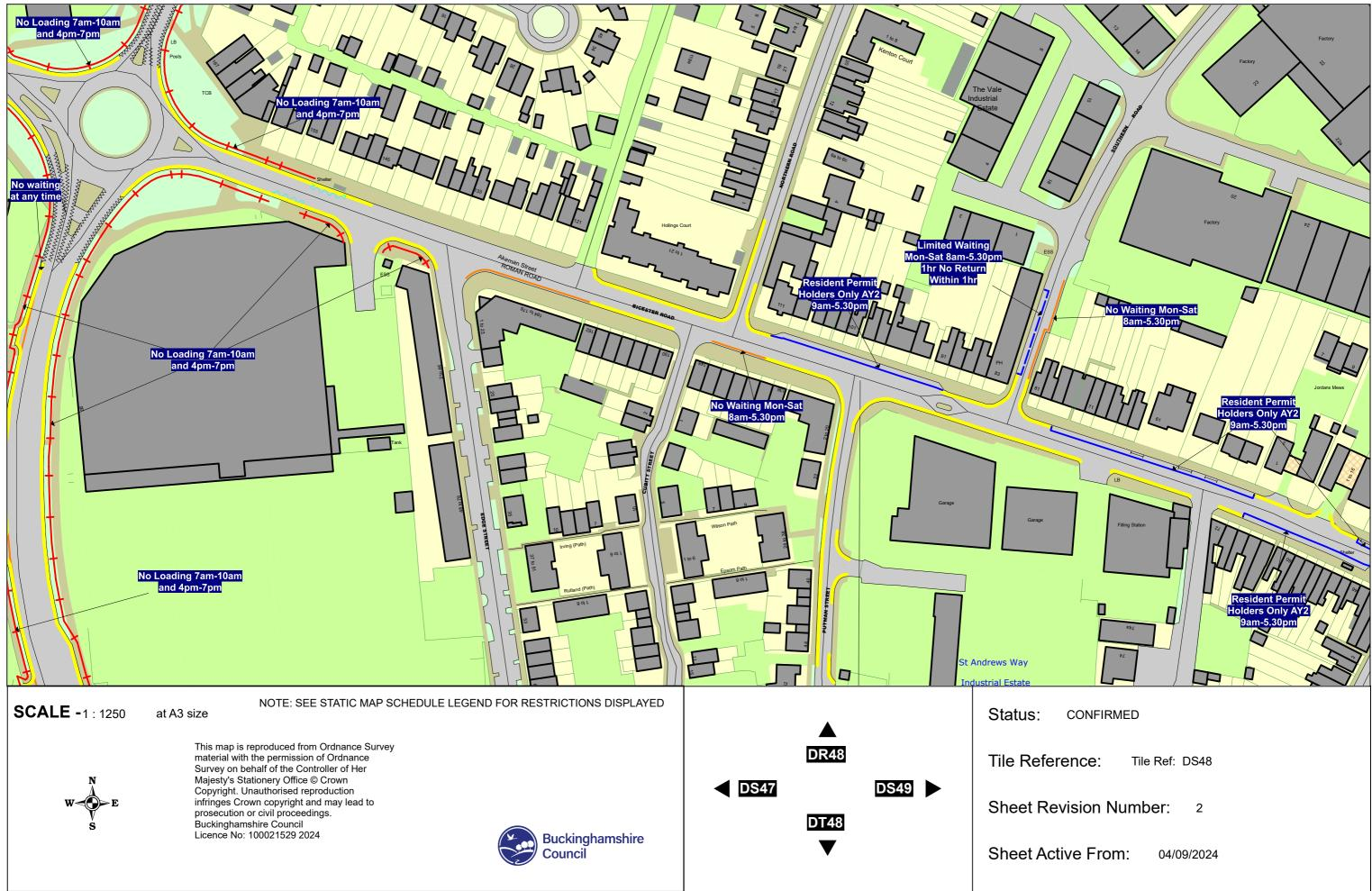


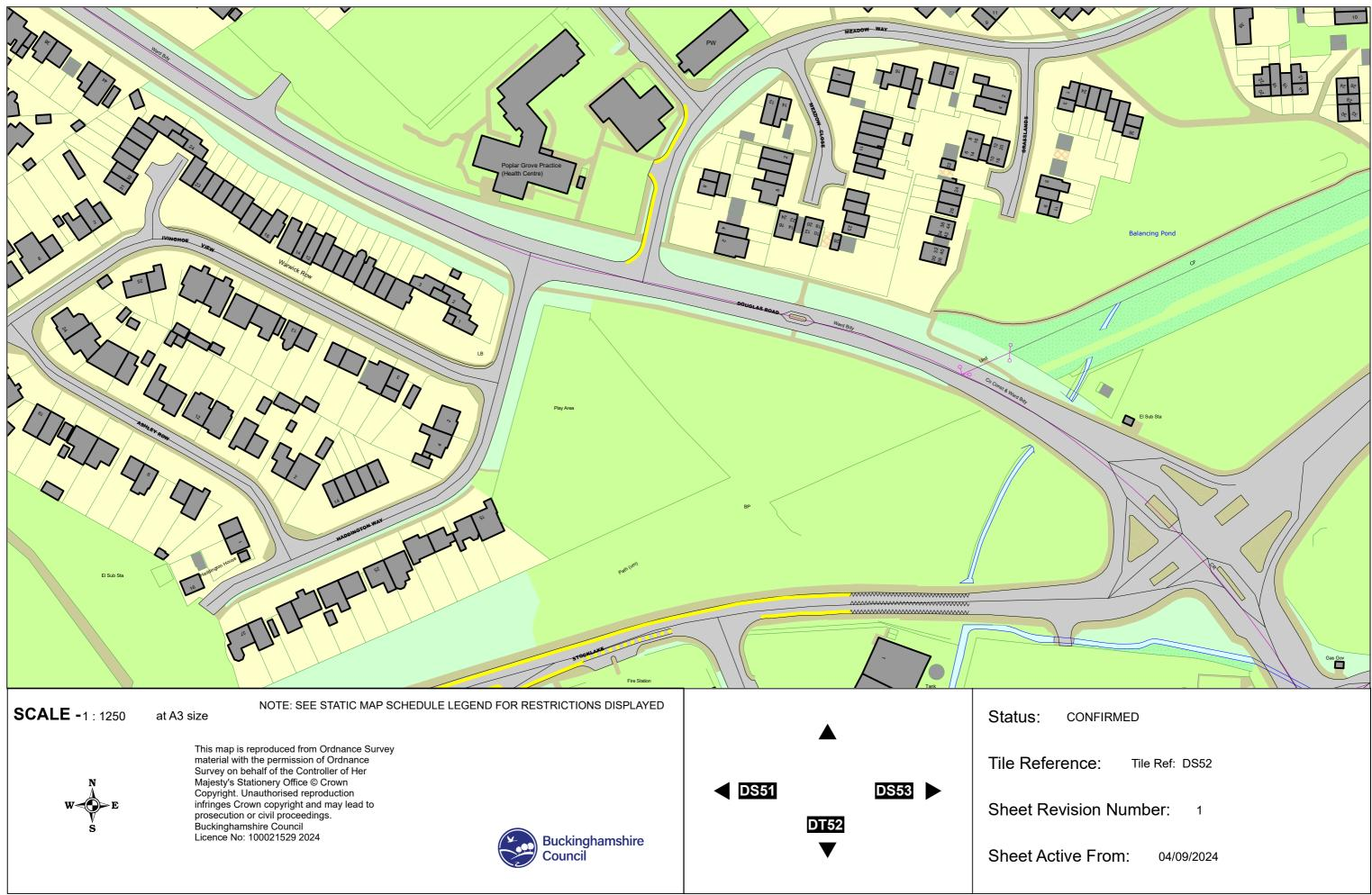


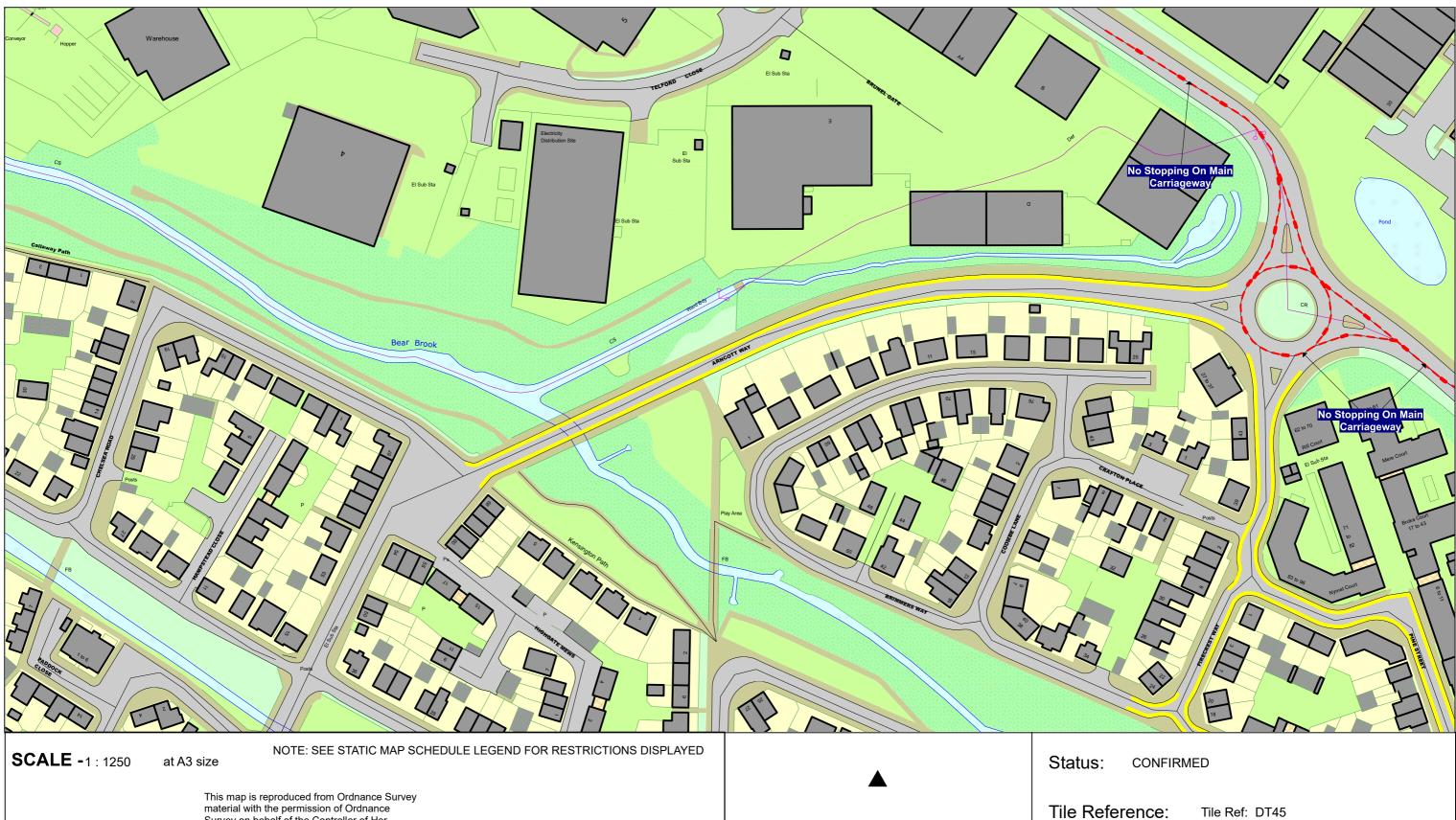












Survey on behalf of the Controller of Her Majesty's Stationery Office © Crown Copyright. Unauthorised reproduction infringes Crown copyright and may lead to prosecution or civil proceedings. Buckinghamshire Council Licence No: 100021529 2024

Buckinghamshire Council

DT46

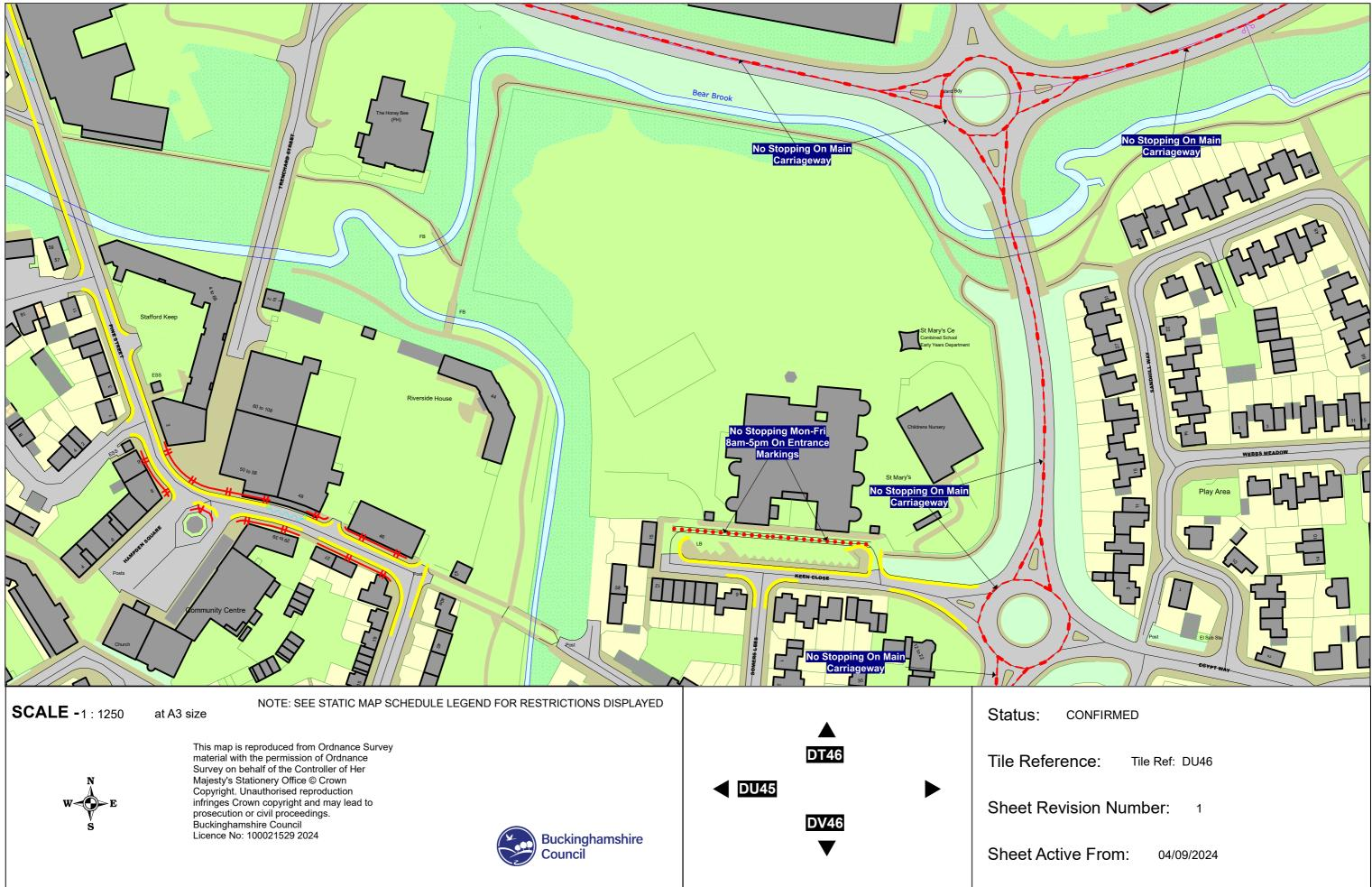
DU45

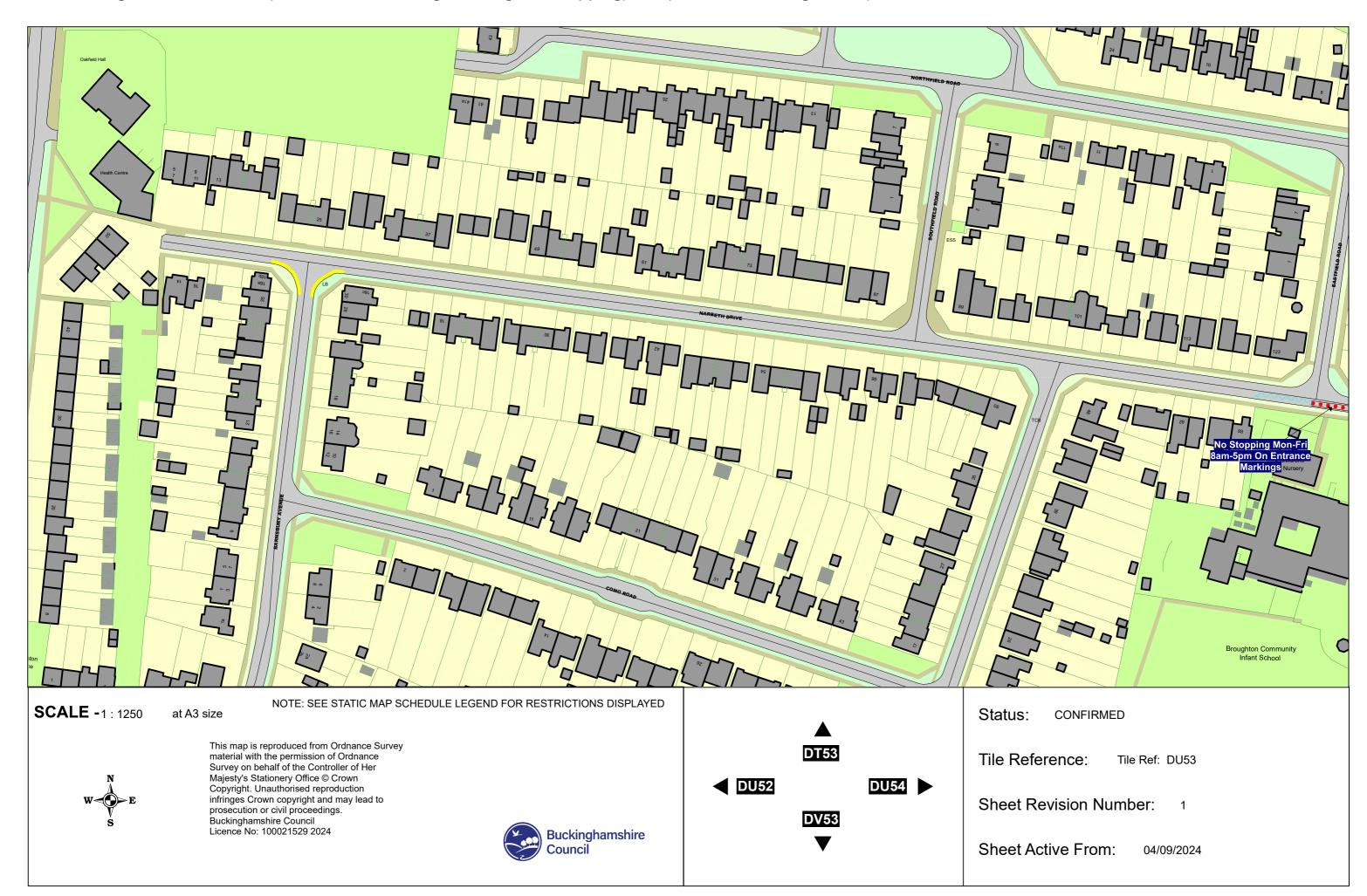
▼

Sheet Revision Number: 1

Sheet Active From: 04/09/2024

Tile Ref: DT45



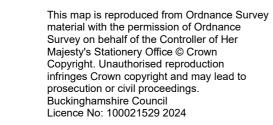


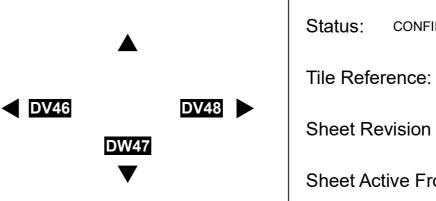


Buckinghamshire

Council





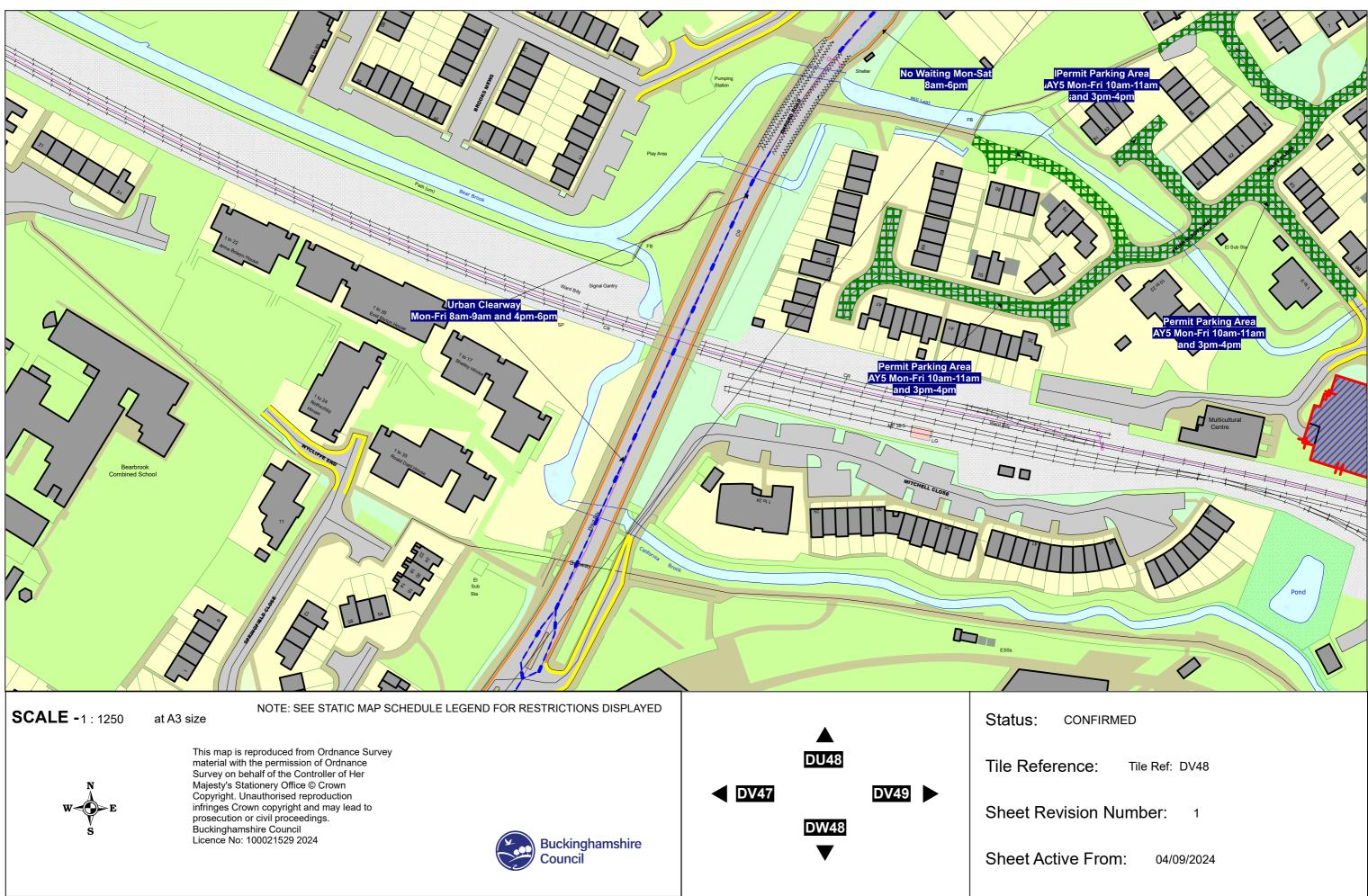


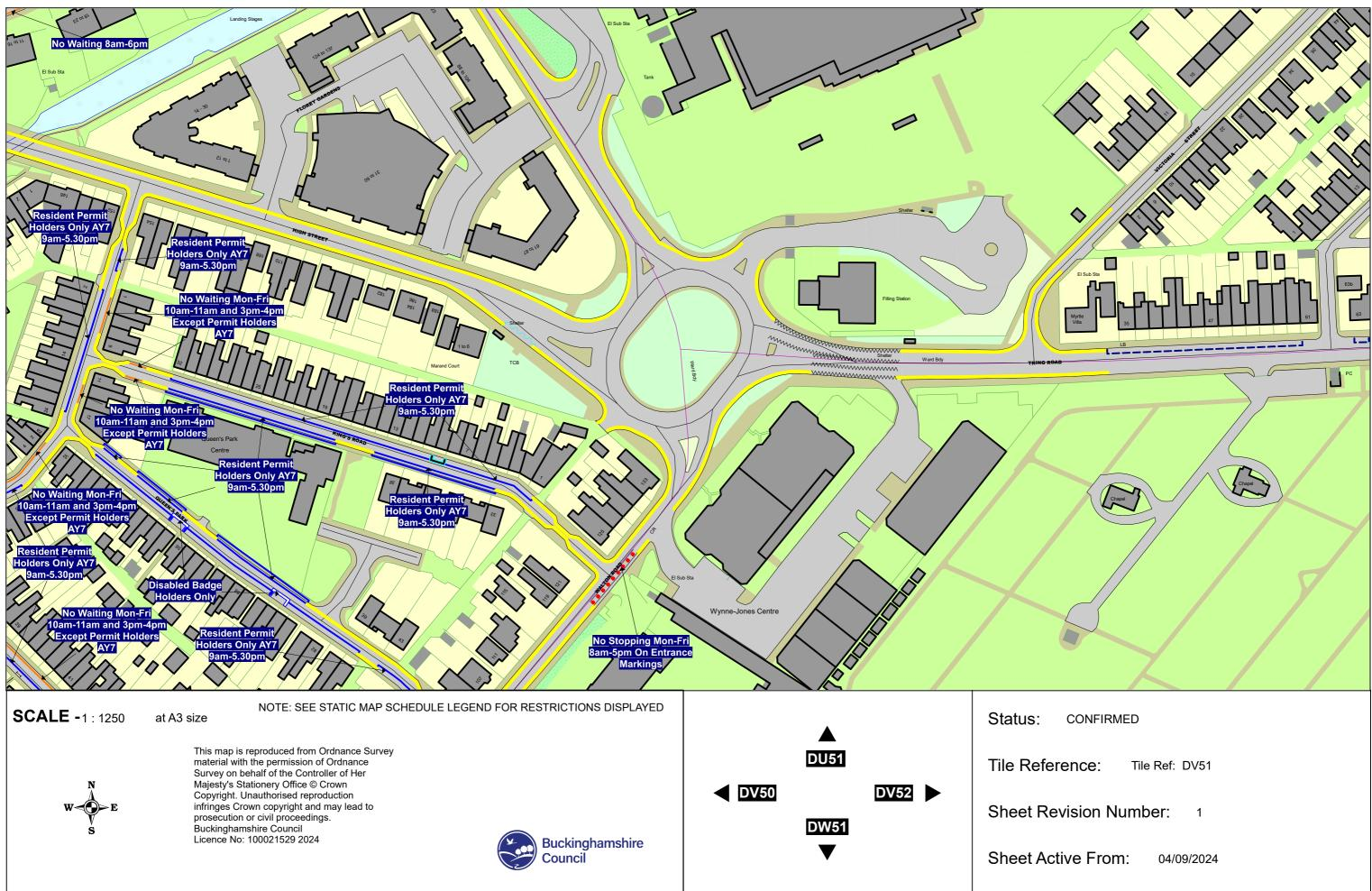
CONFIRMED

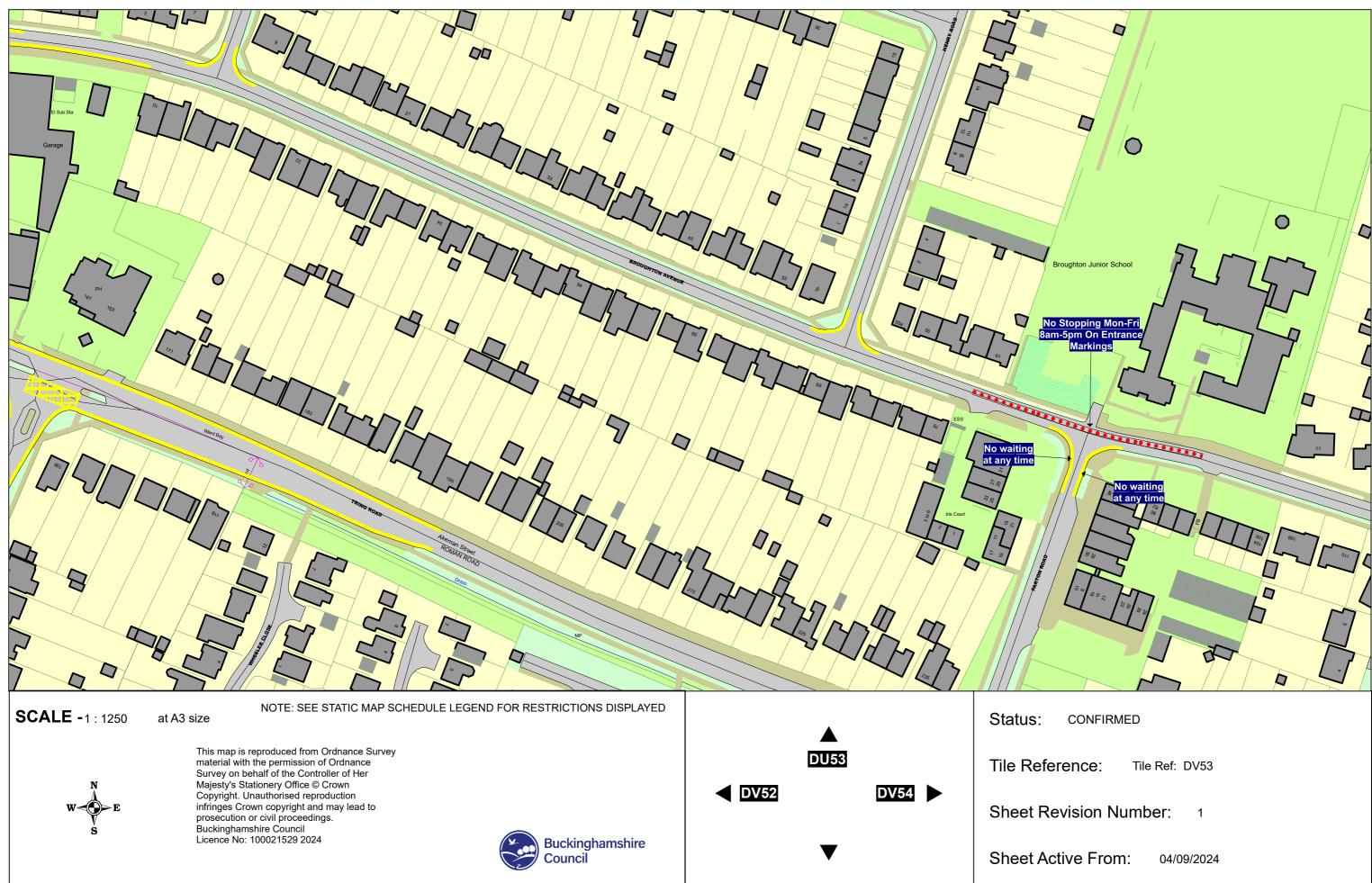
Tile Ref: DV47

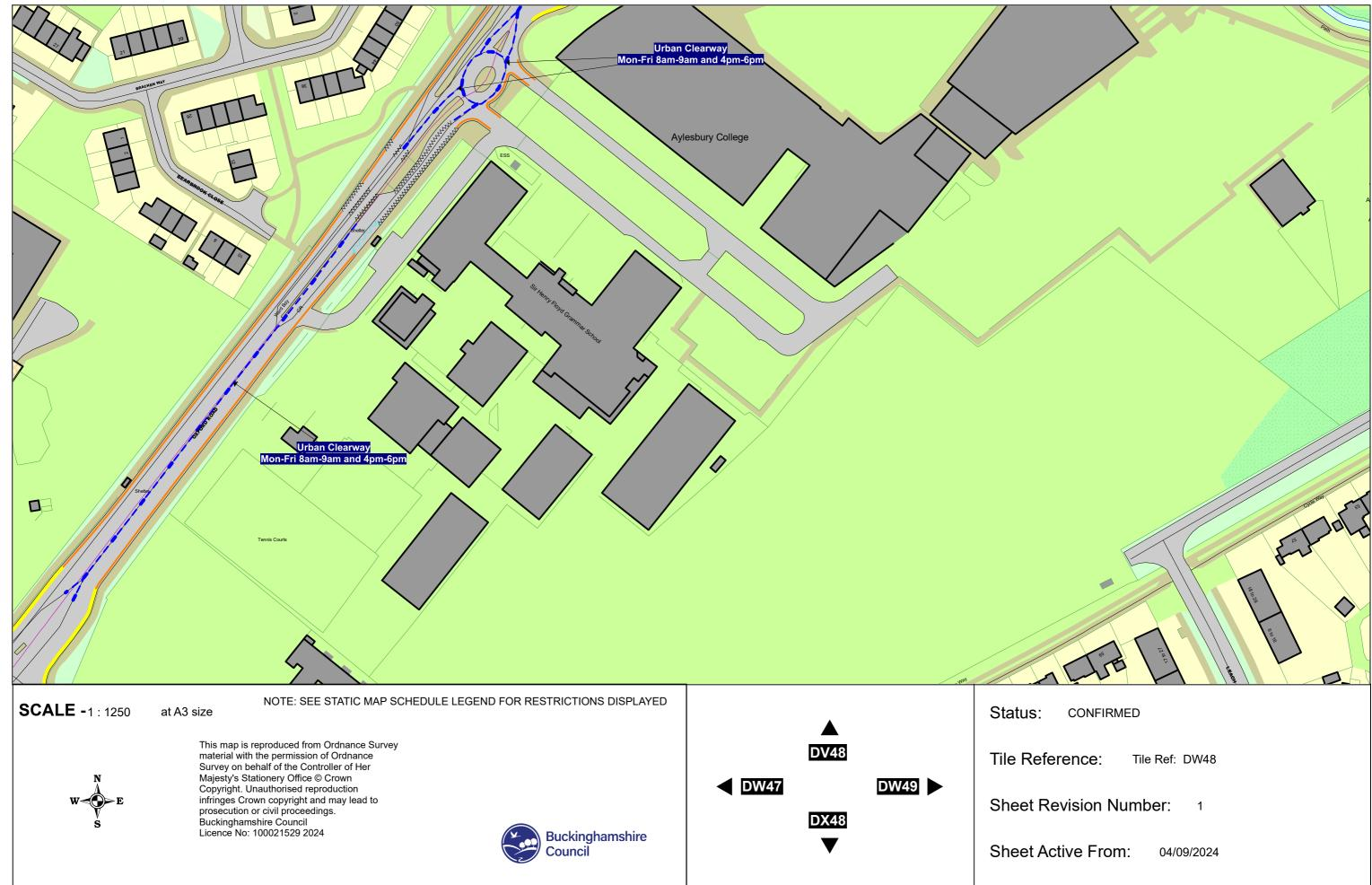
Sheet Revision Number: 1

Sheet Active From: 04/09/2024











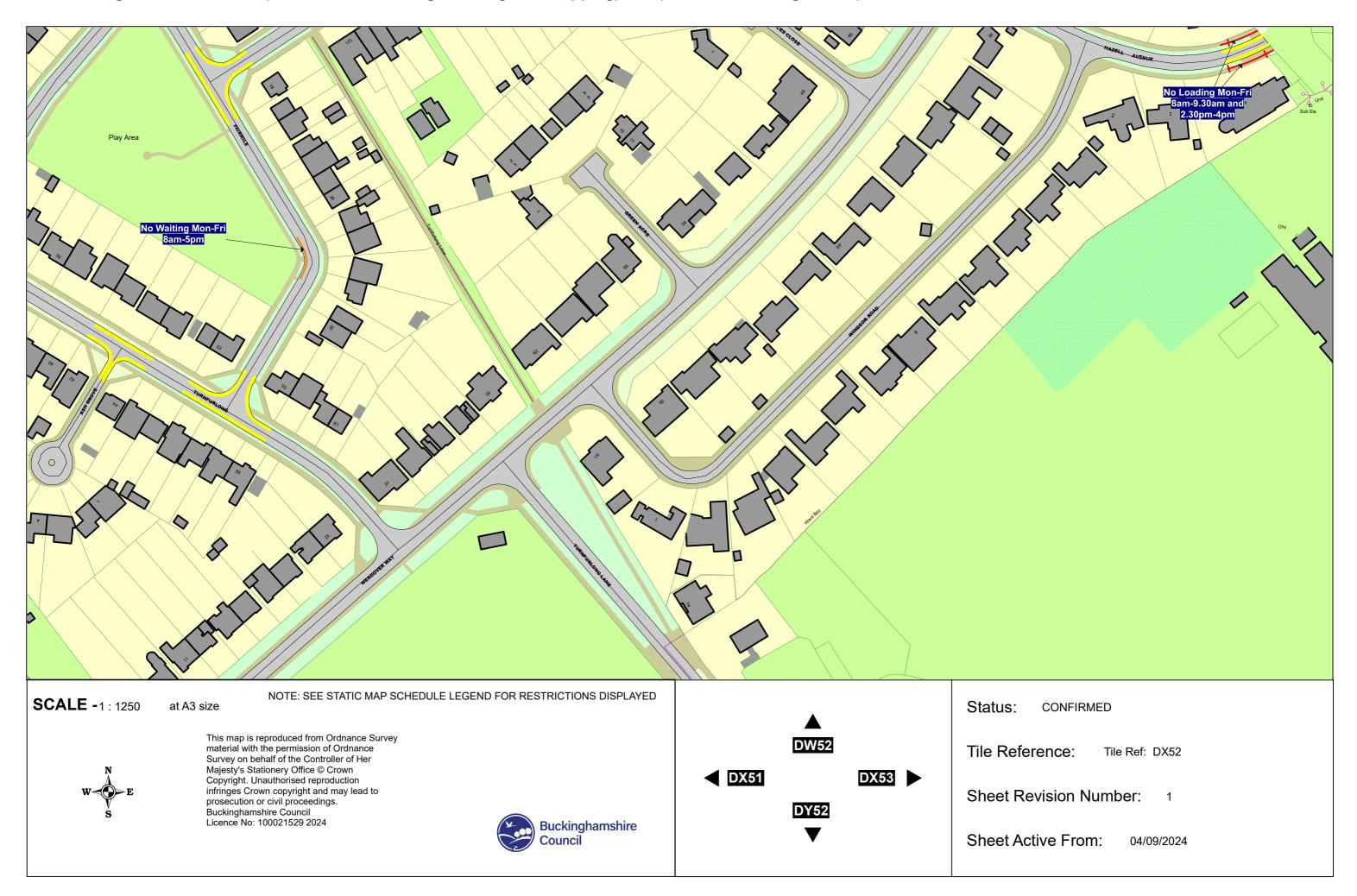


CONFIRMED

Tile Ref: DX47

Sheet Revision Number: 1

04/09/2024







DY46

DZ47

▼

This map is reproduced from Ordnance Survey material with the permission of Ordnance Survey on behalf of the Controller of Her Majesty's Stationery Office © Crown Copyright. Unauthorised reproduction infringes Crown copyright and may lead to prosecution or civil proceedings. Buckinghamshire Council Licence No: 100021529 2024

Buckinghamshire Council

Tile Reference: Tile Ref: DY47

DY48

Sheet Revision Number: 1

Sheet Active From: 04/09/2024



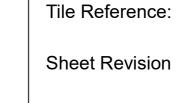
 \diamond DD \Diamond \diamond \bigcirc \otimes ----28 \Box DI H D NOTE: SEE STATIC MAP SCHEDULE LEGEND FOR RESTRICTIONS DISPLAYED **SCALE -**1 : 1250 at A3 size Status:

Buckinghamshire

Council

The Buckinghamshire Council (Prohibition of Waiting, Loading and Stopping) and (On-Street Parking Places) Order 2021

This map is reproduced from Ordnance Survey material with the permission of Ordnance Survey on behalf of the Controller of Her Majesty's Stationery Office © Crown Copyright. Unauthorised reproduction infringes Crown copyright and may lead to prosecution or civil proceedings. Buckinghamshire Council Licence No: 100021529 2024



DX53

DZ53

▼

DY54

DY52

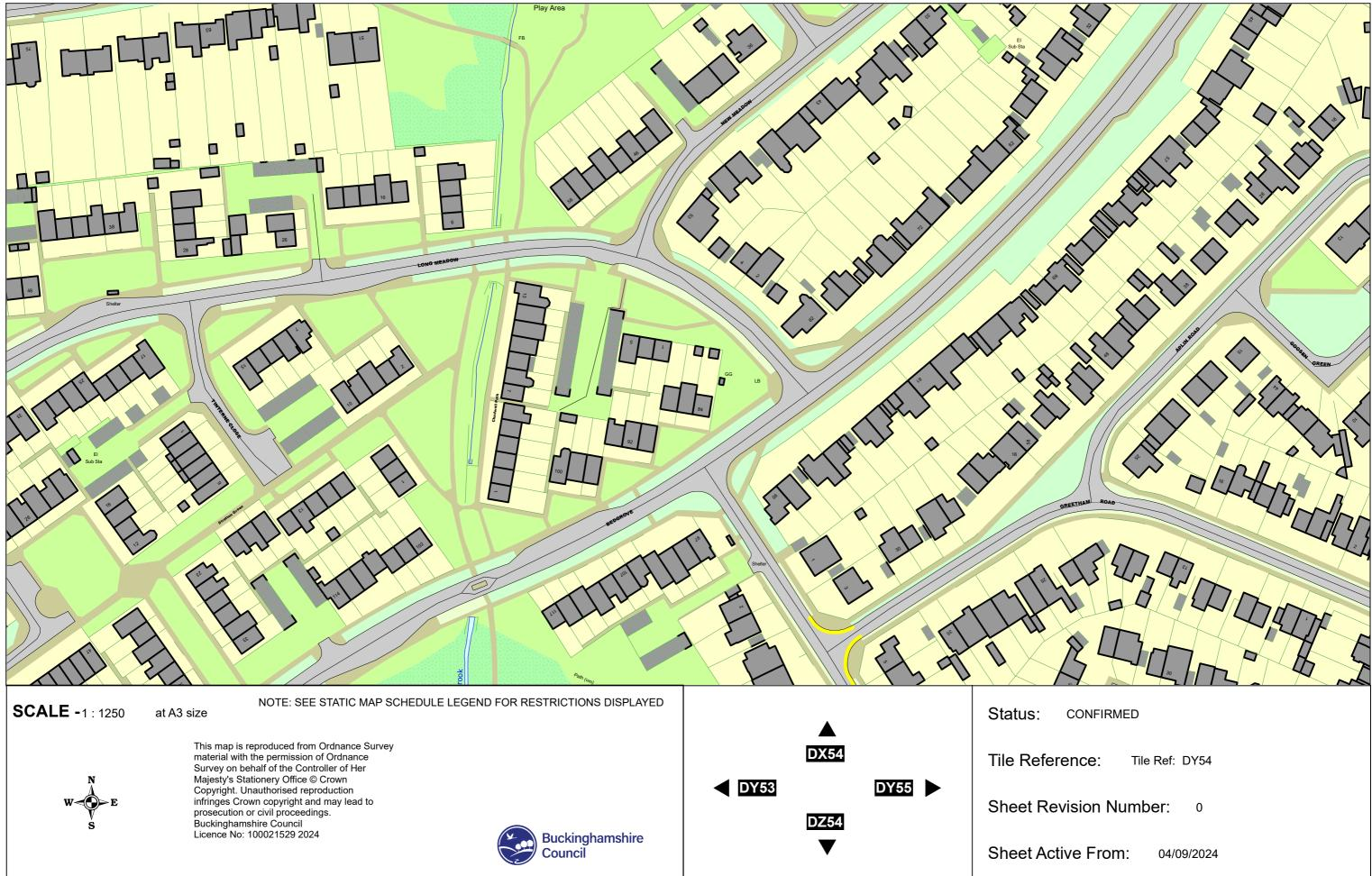
Sheet Active From: 04/09/2024



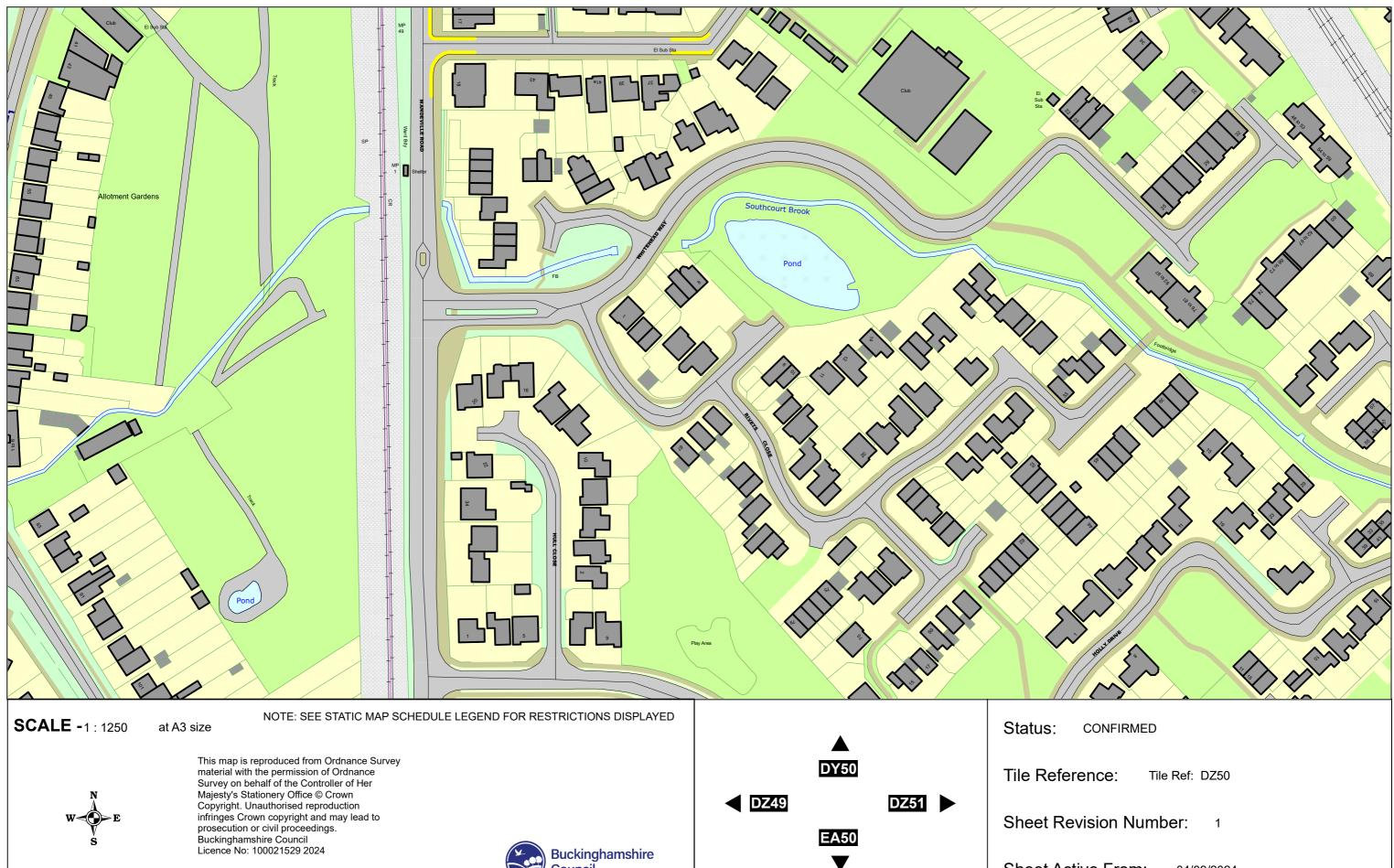
CONFIRMED

Tile Ref: DY53

Sheet Revision Number: 0







Council

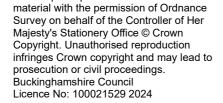
Sheet Active From: 04/09/2024



DZ51

EA52

▼



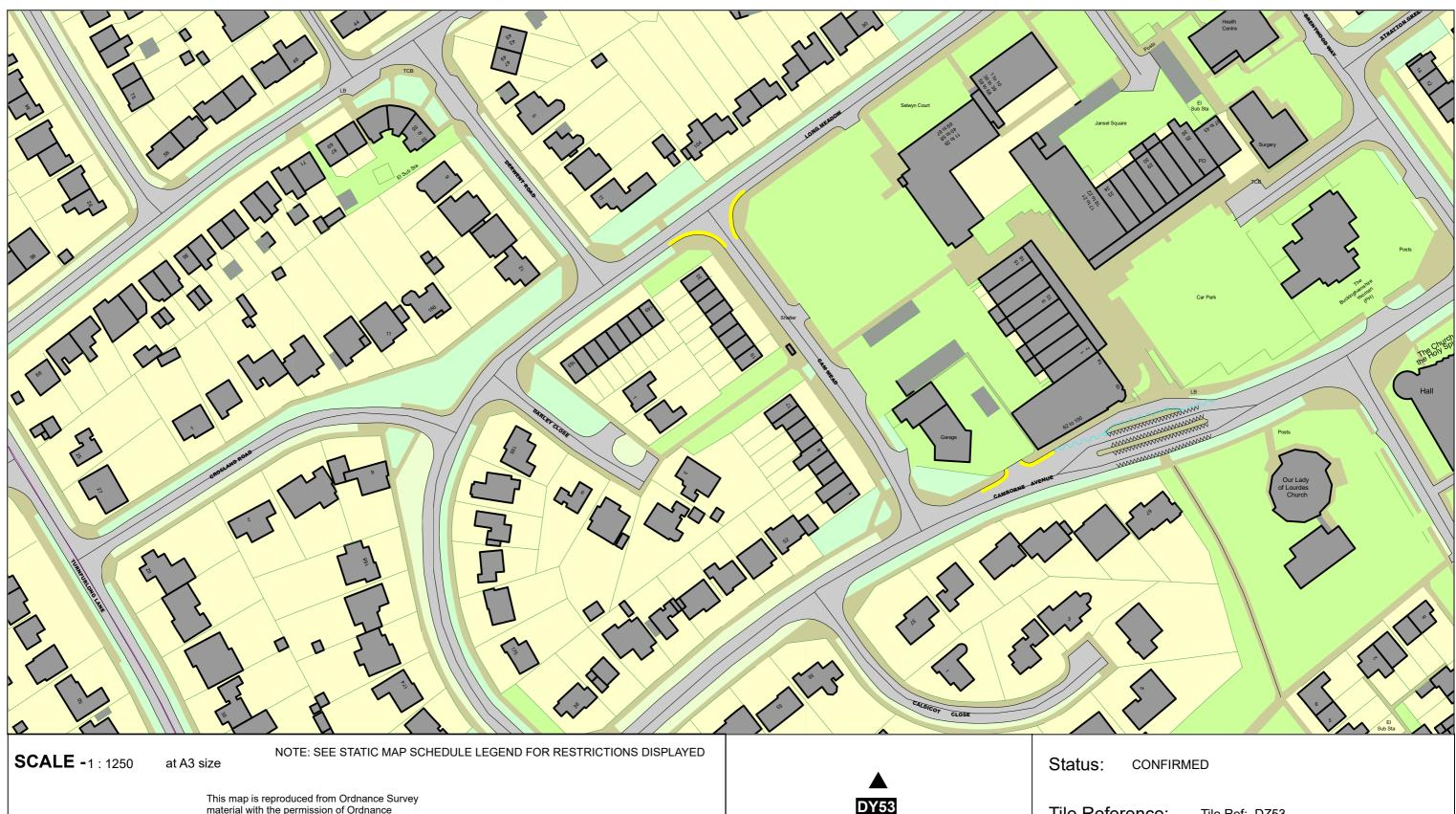


DZ53

Sheet Revision Number: 0

Tile Ref: DZ52

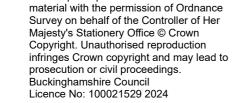
Sheet Active From: 04/09/2024



DZ52

DZ54

▼



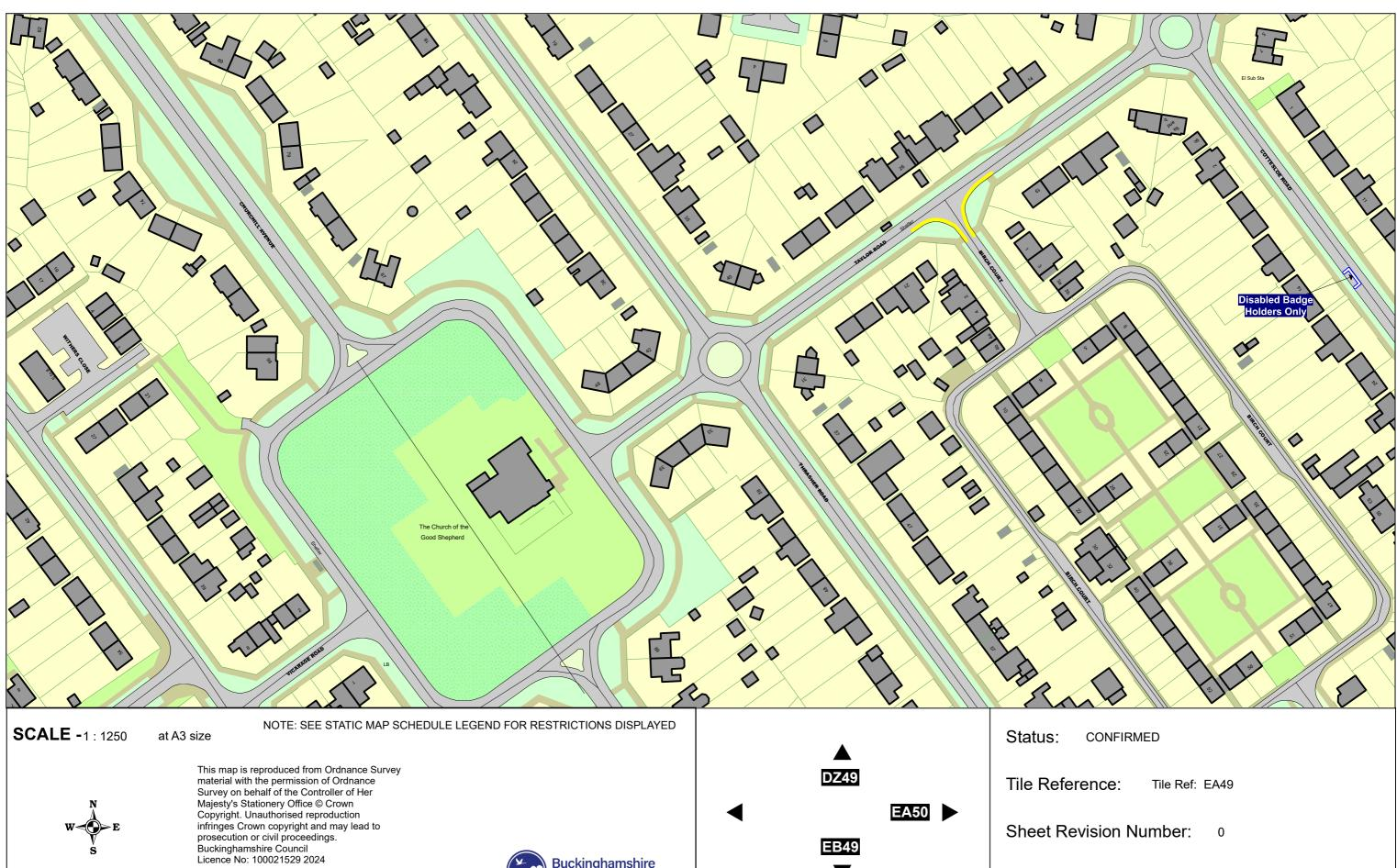


Tile Reference: Tile Ref: DZ53

Sheet Revision Number: 0

Sheet Active From: 04/09/2024

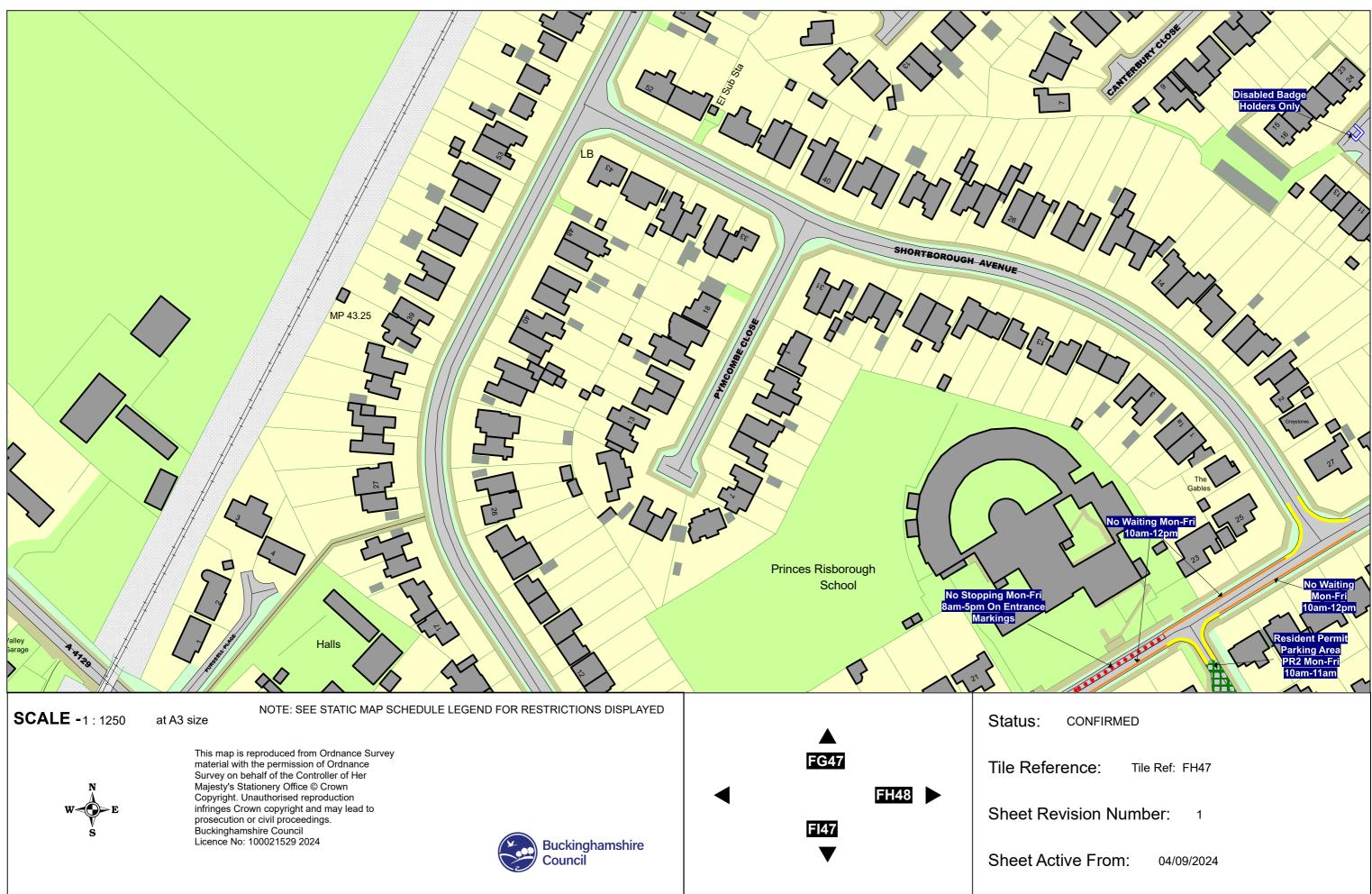


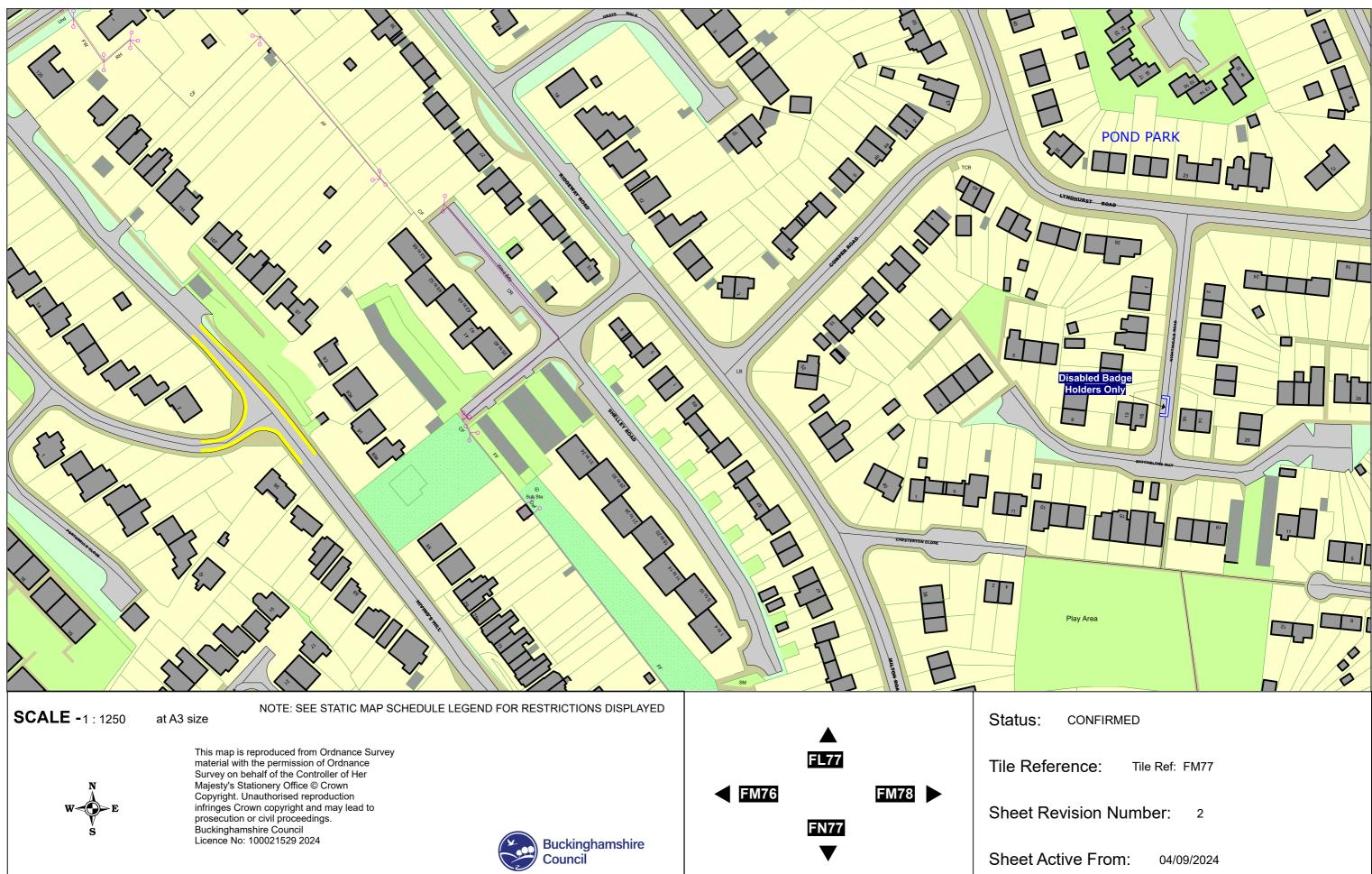


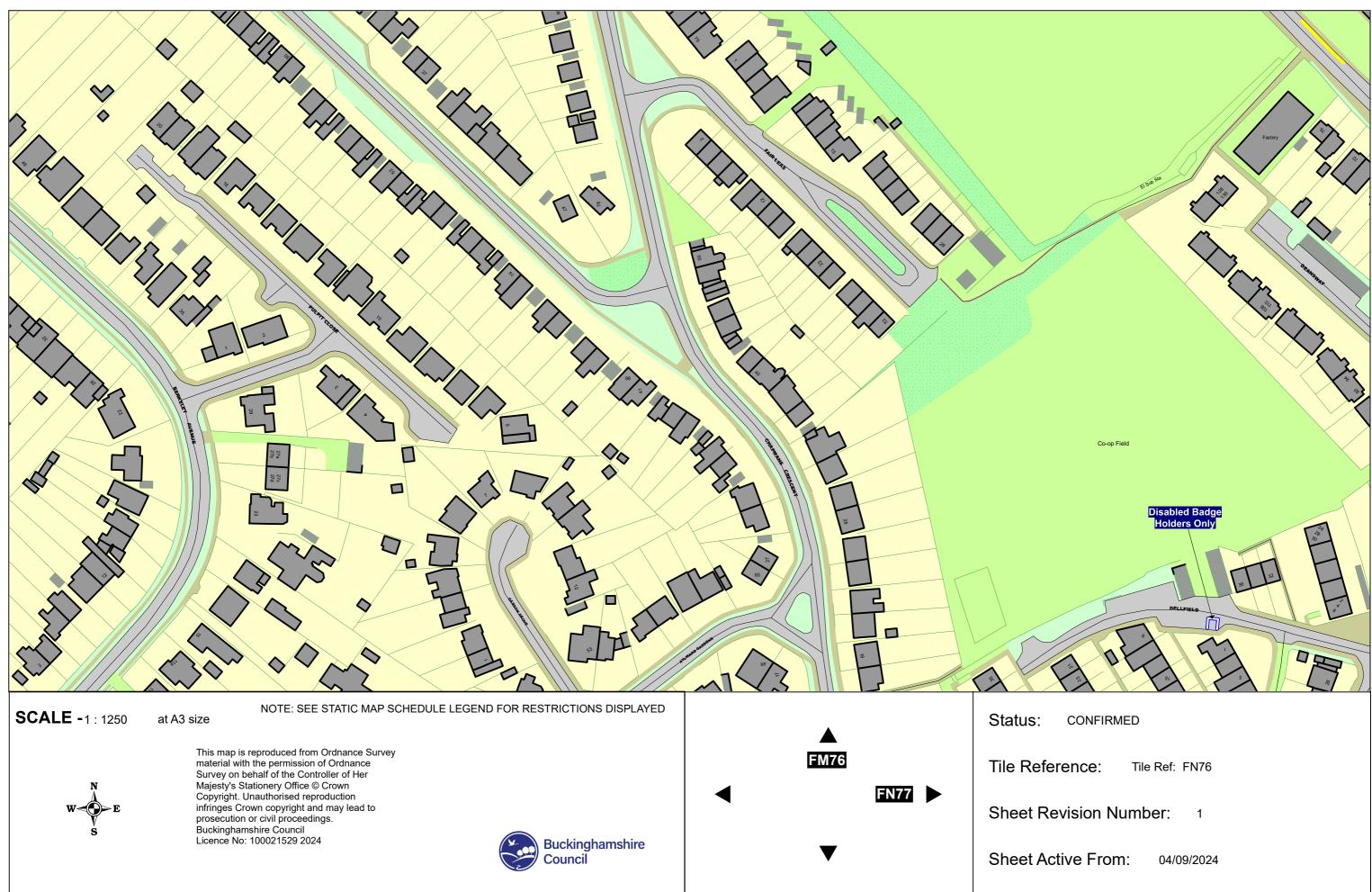
▼

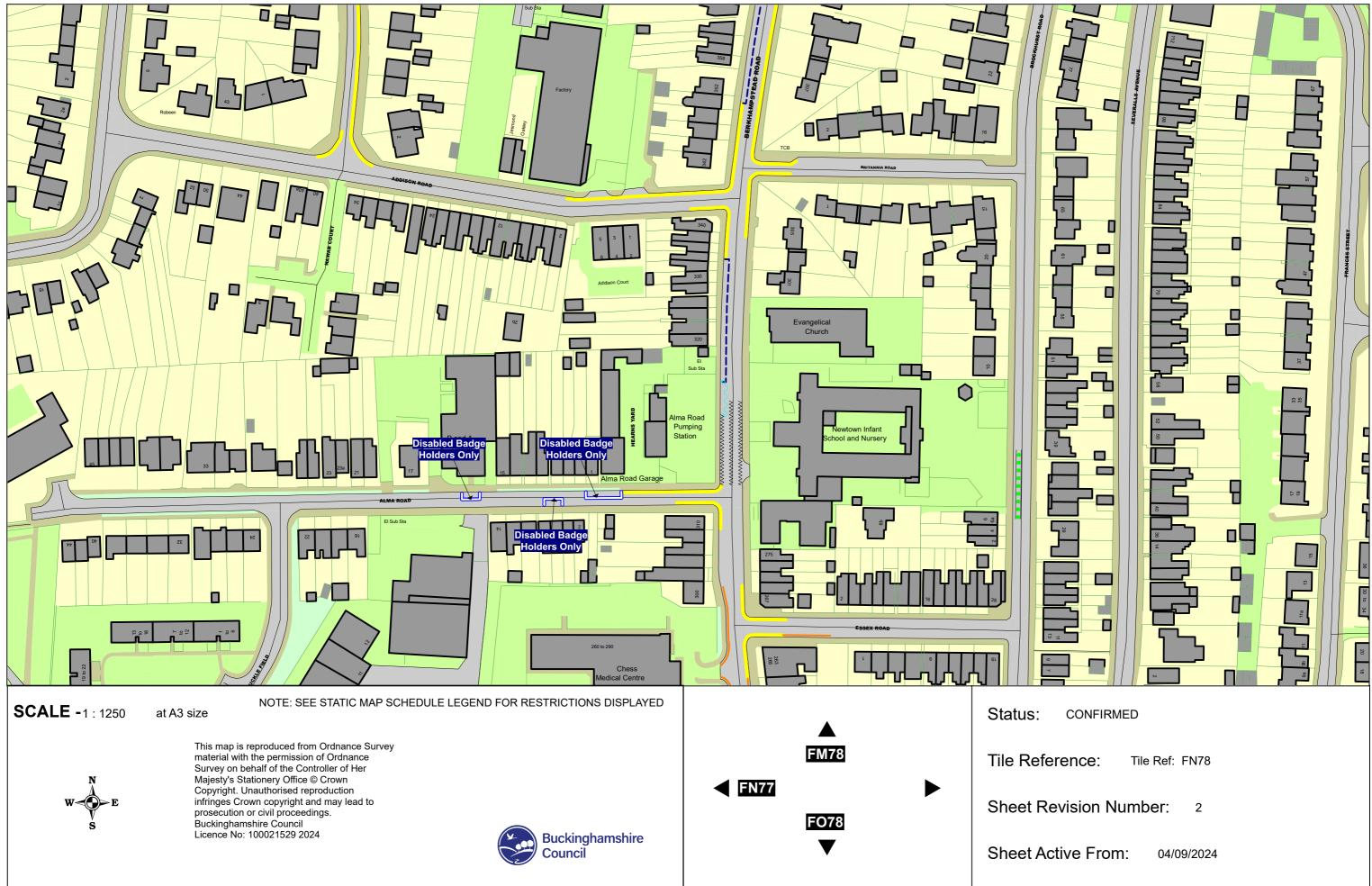
Buckinghamshire Council

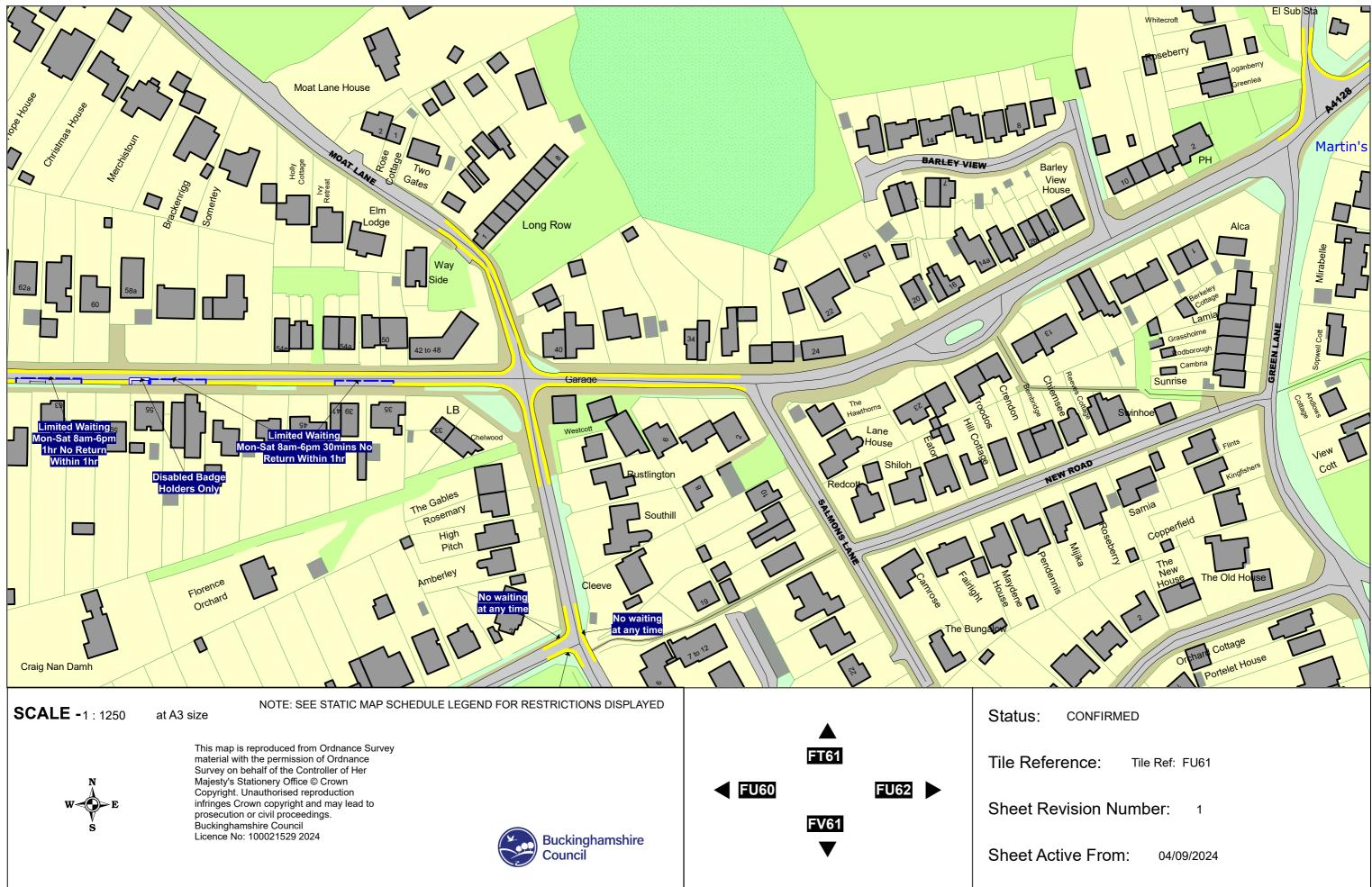
Sheet Active From: 04/09/2024

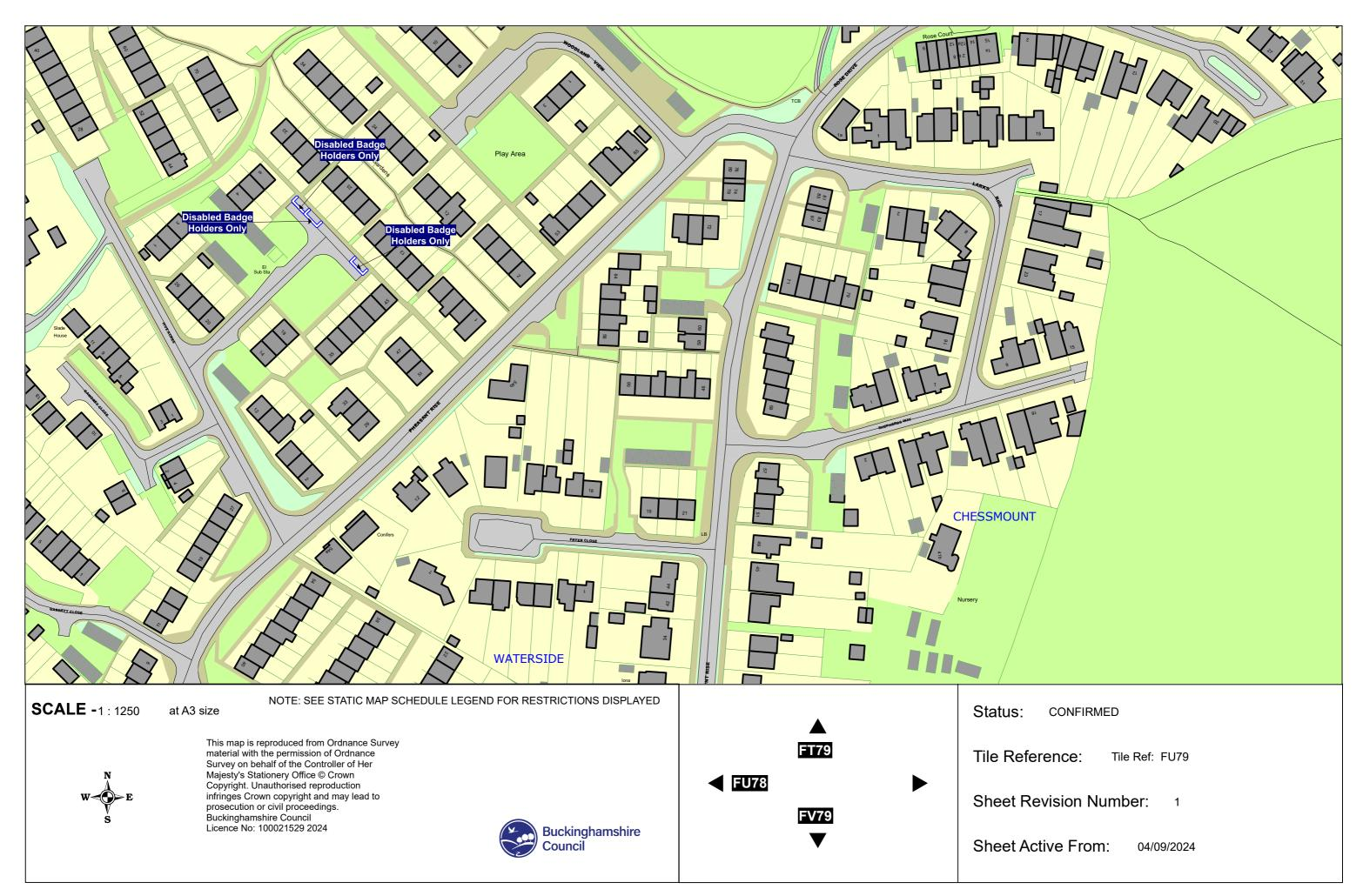


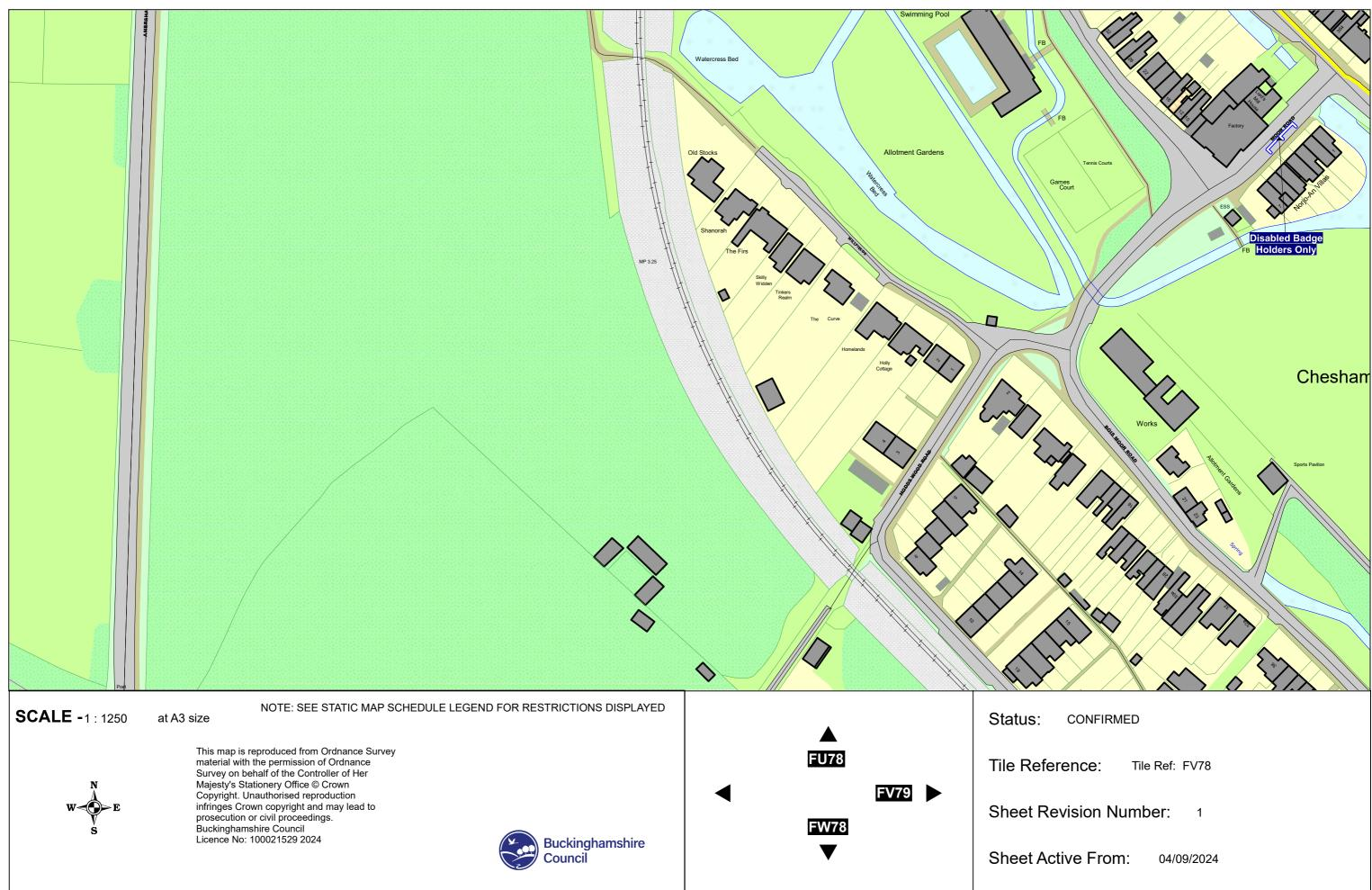


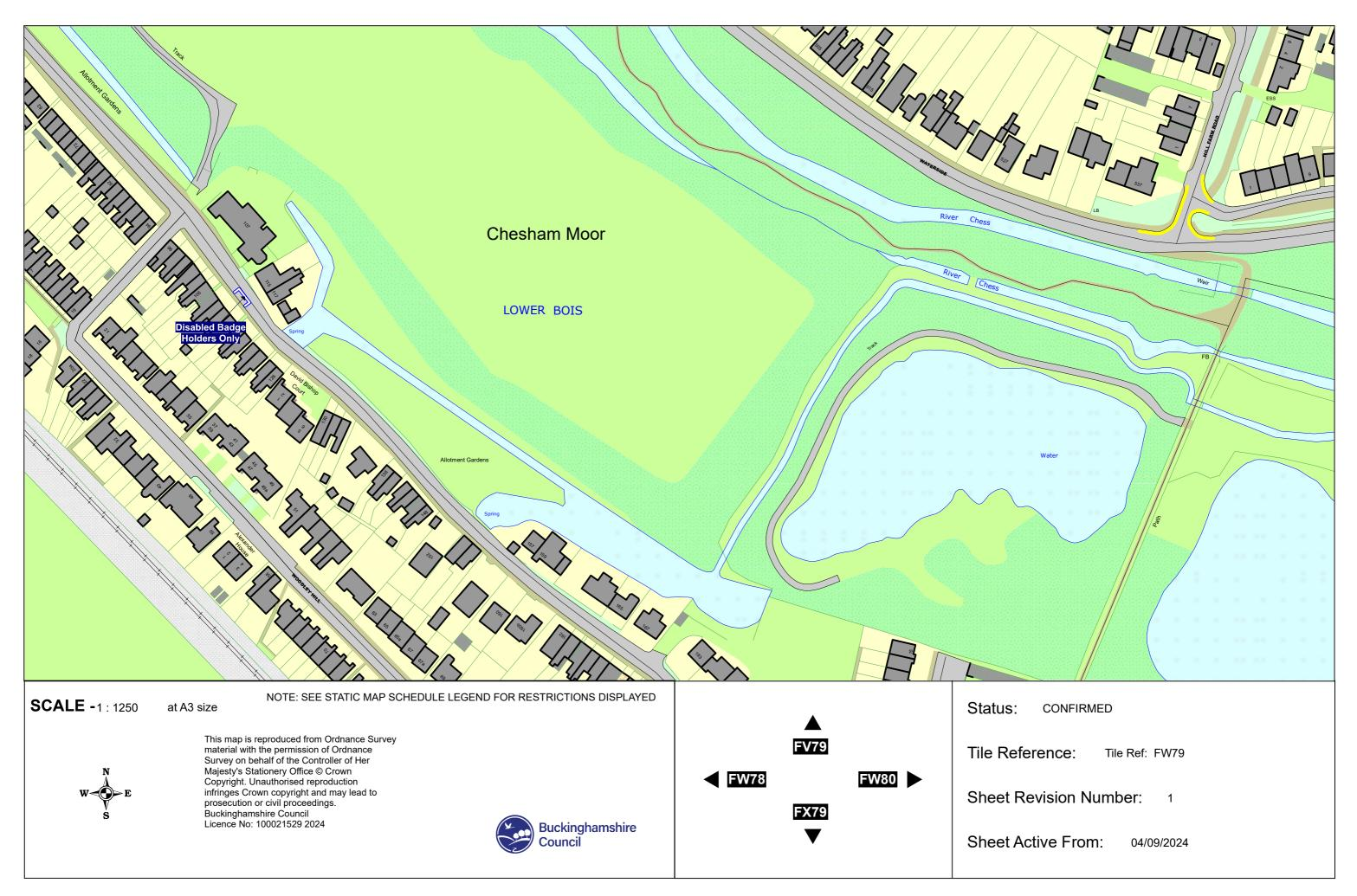


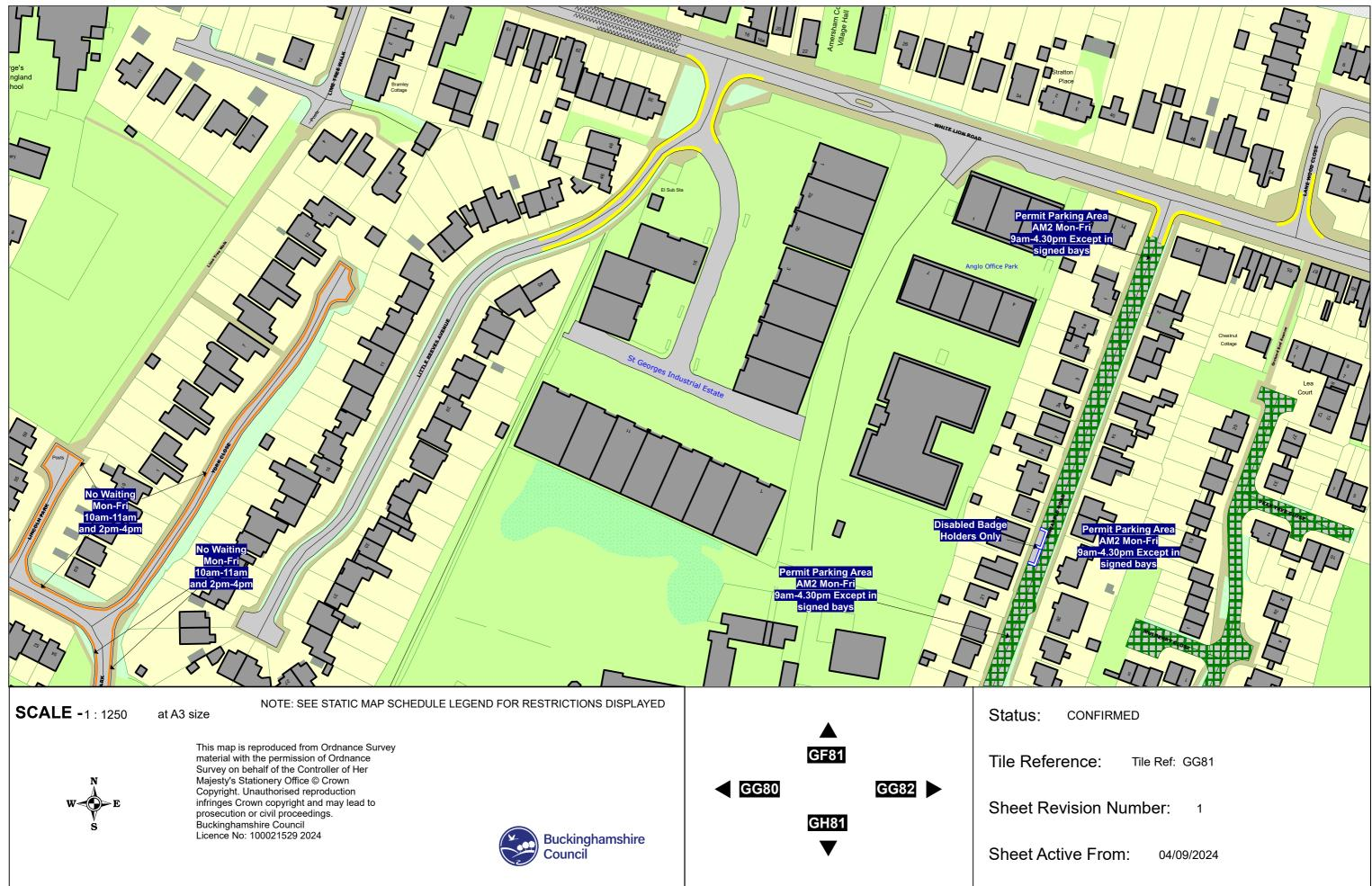


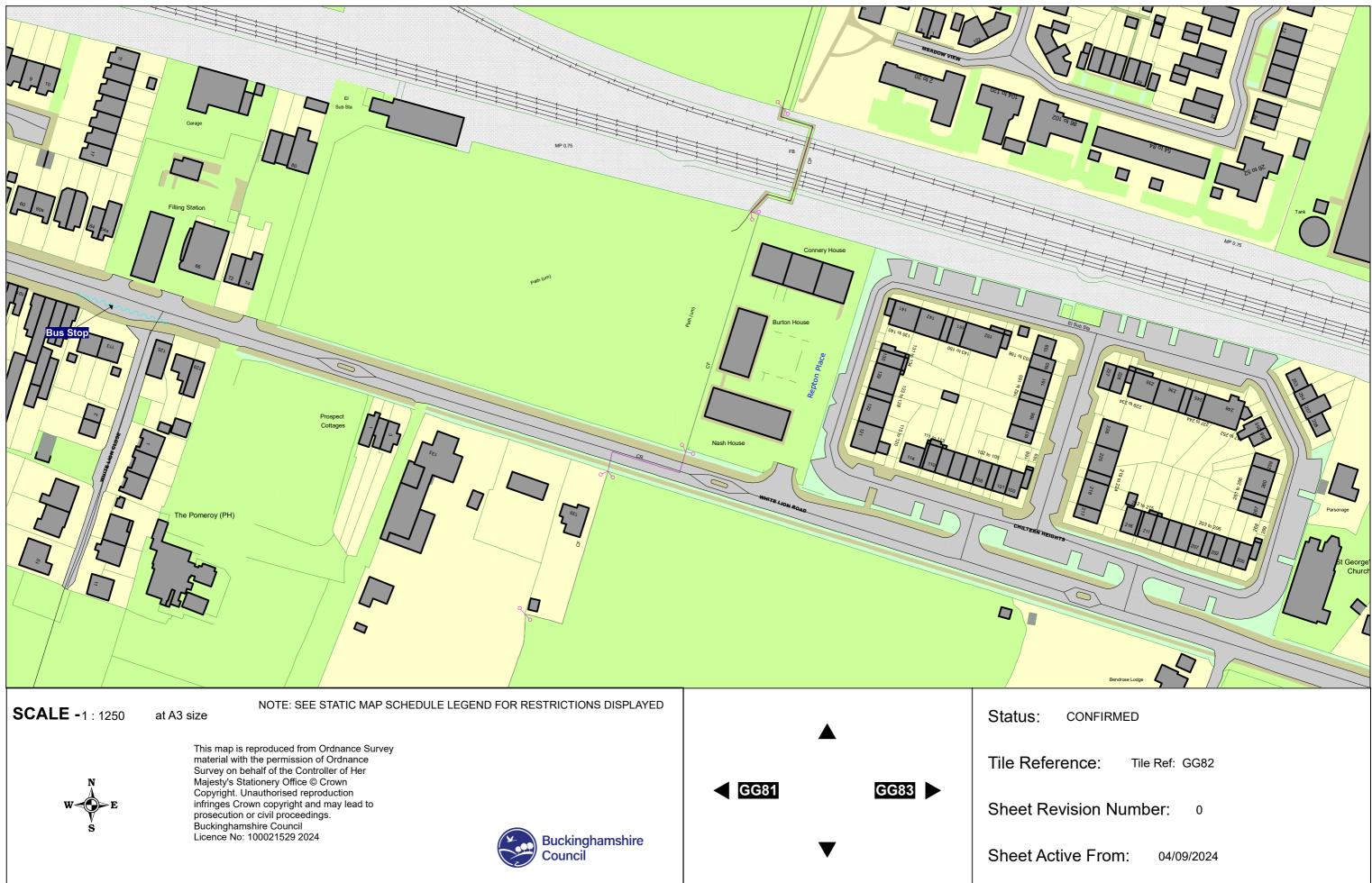


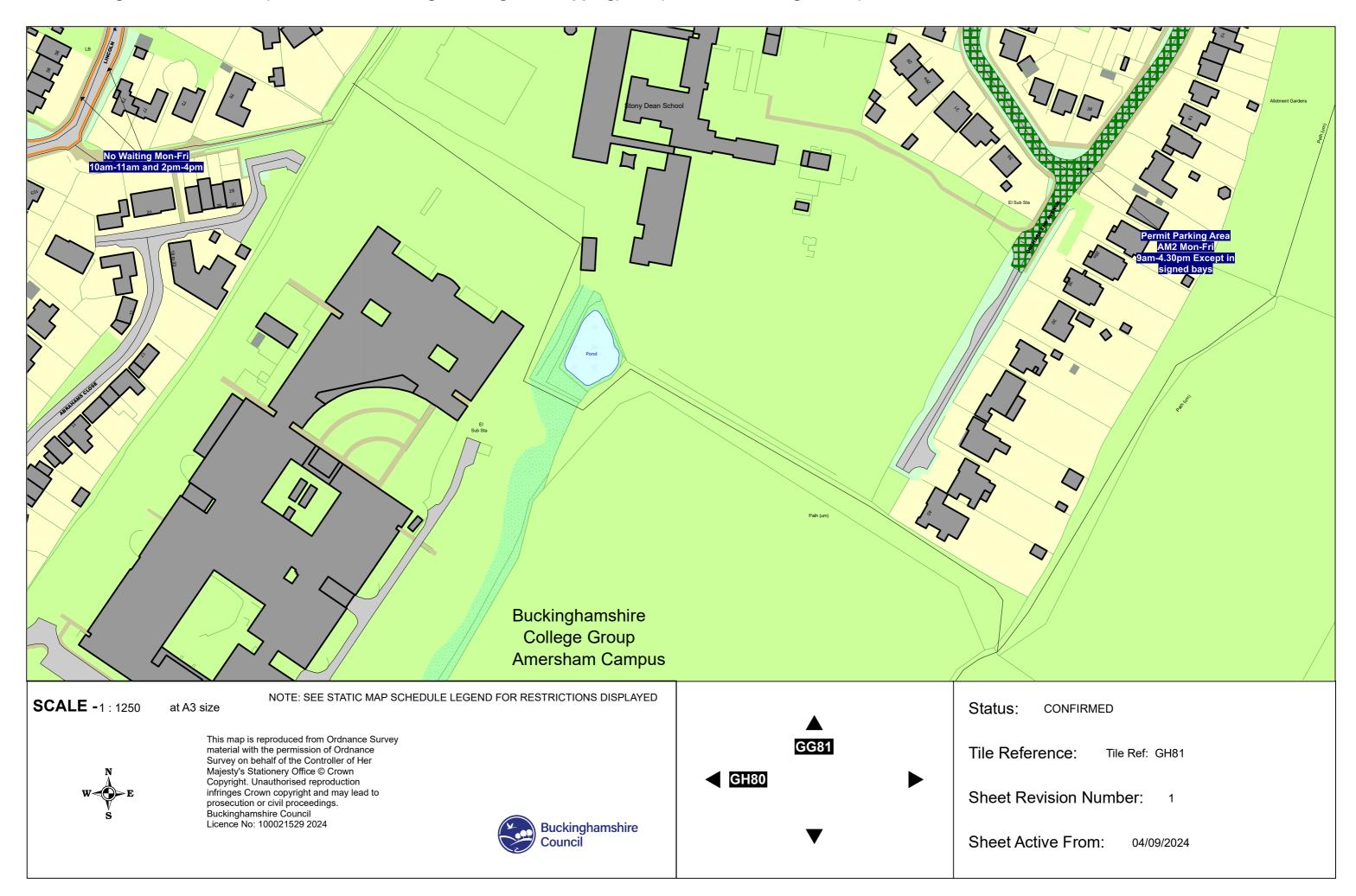


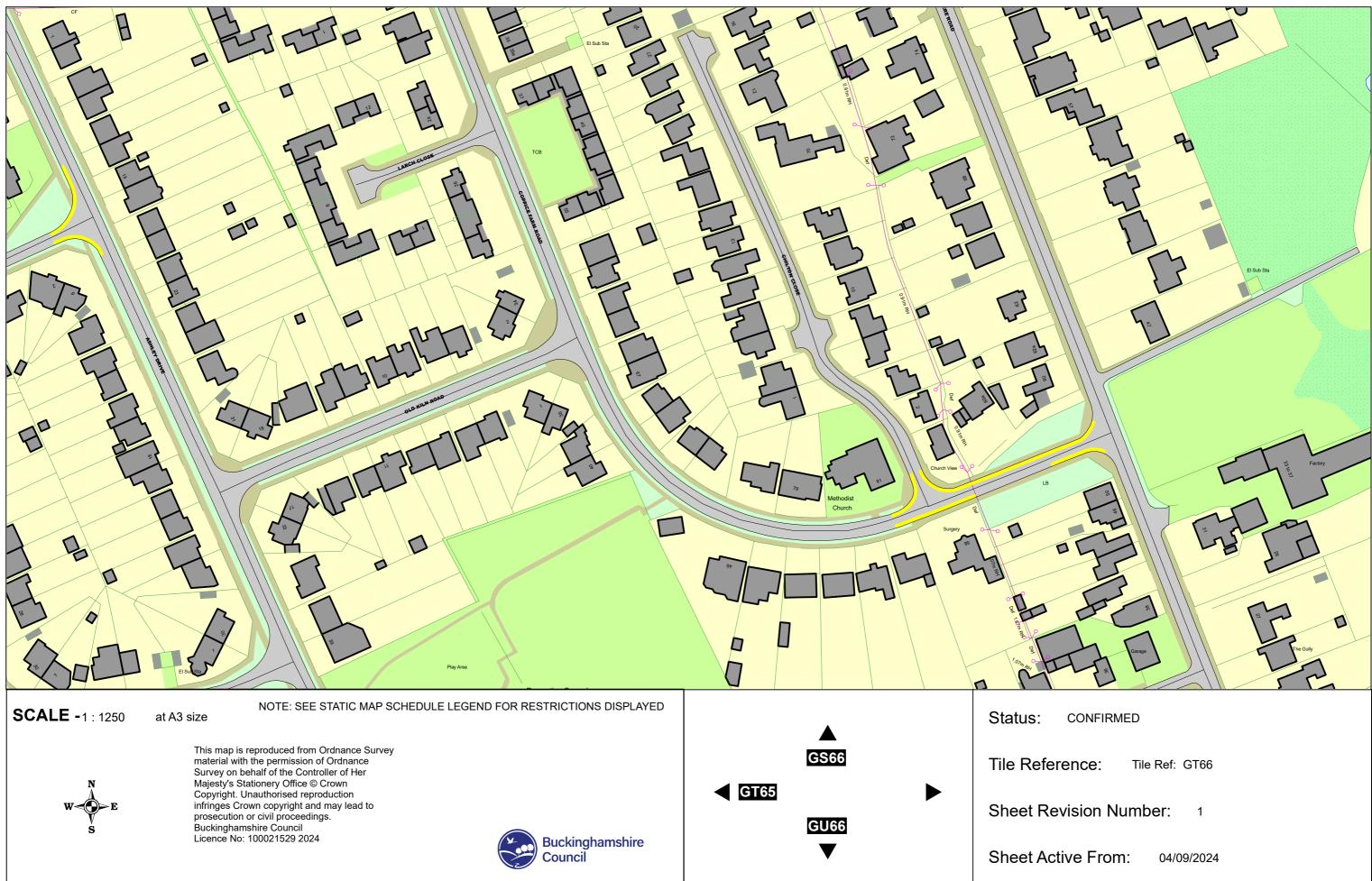




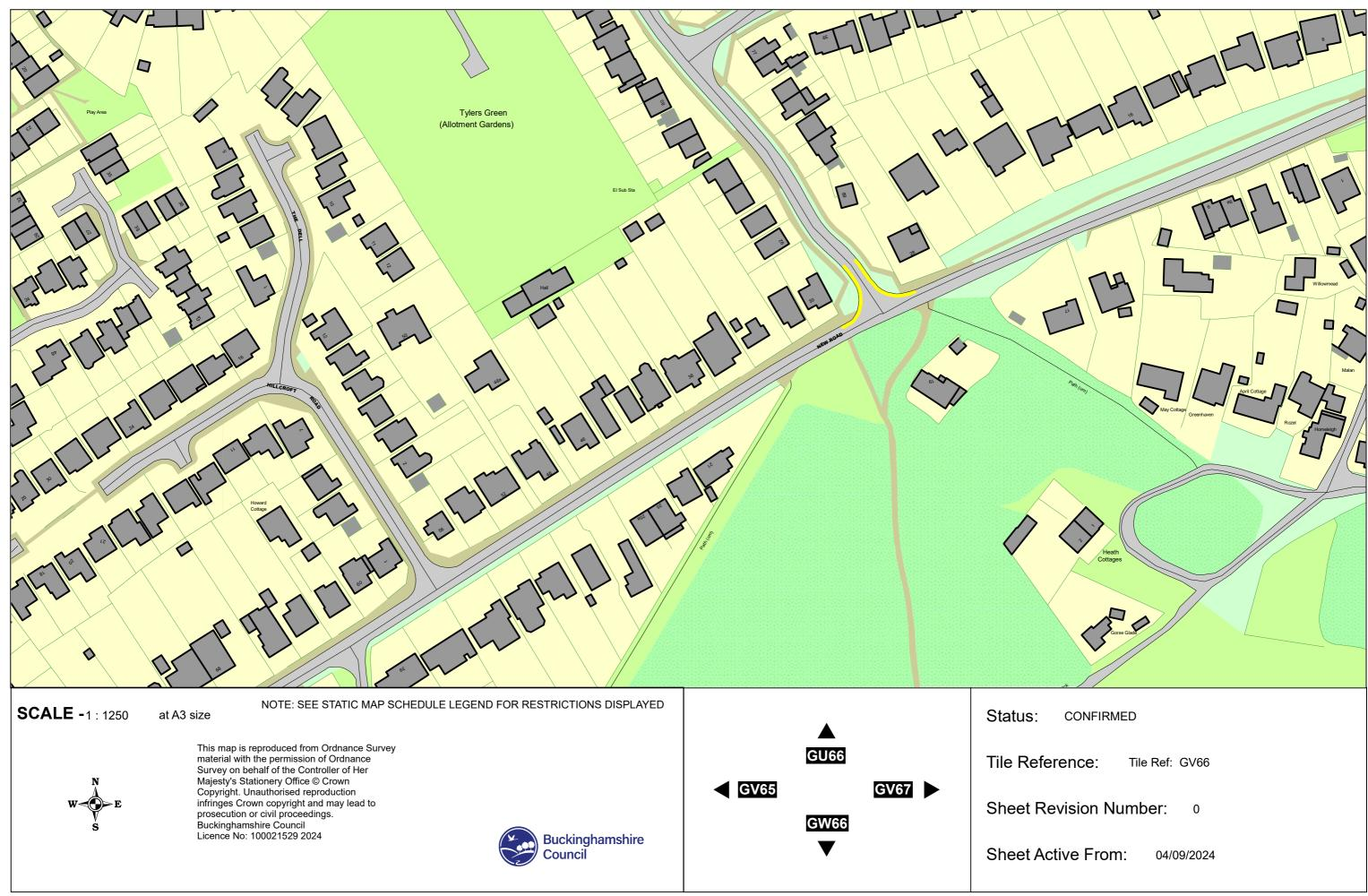


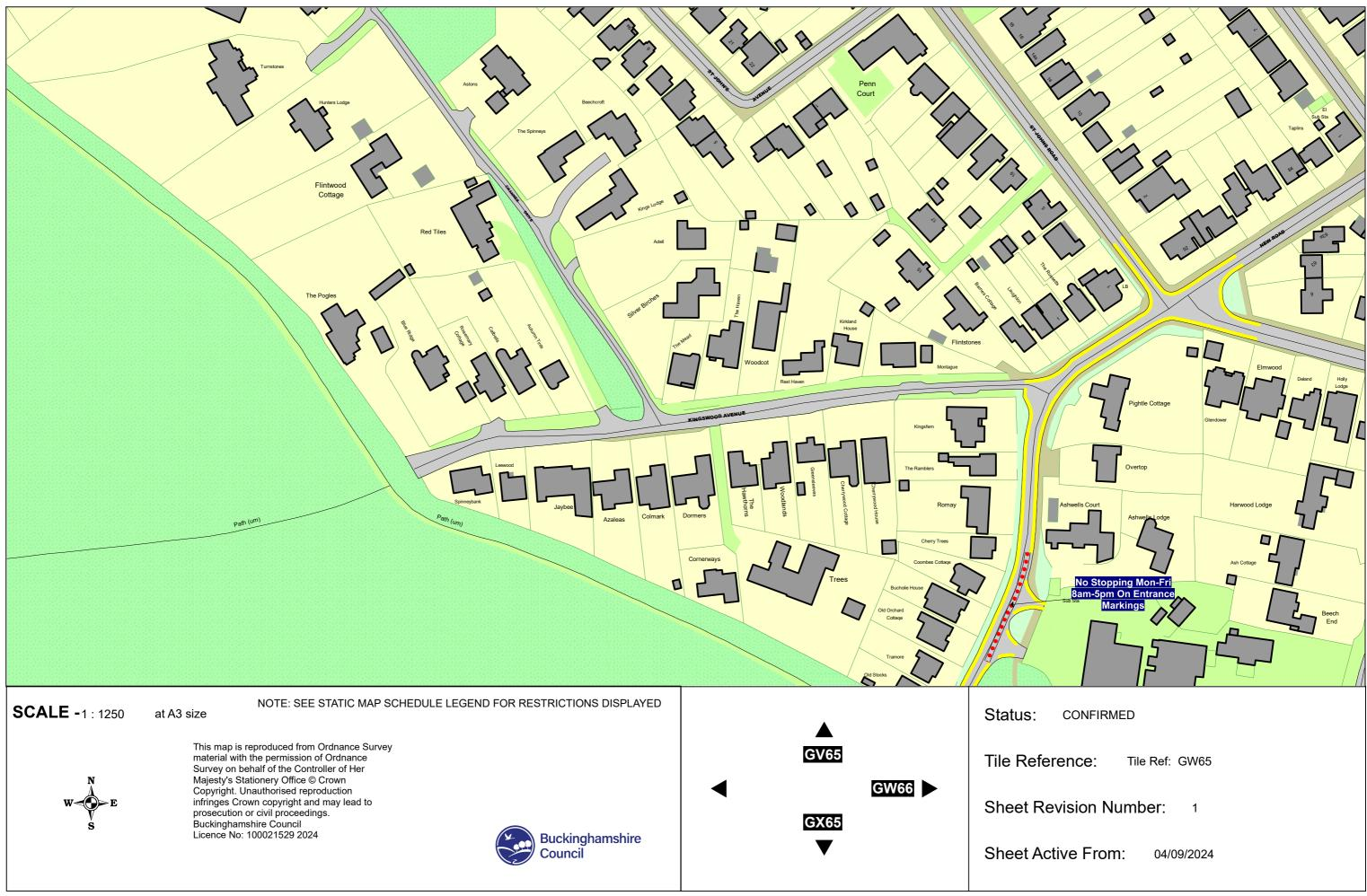


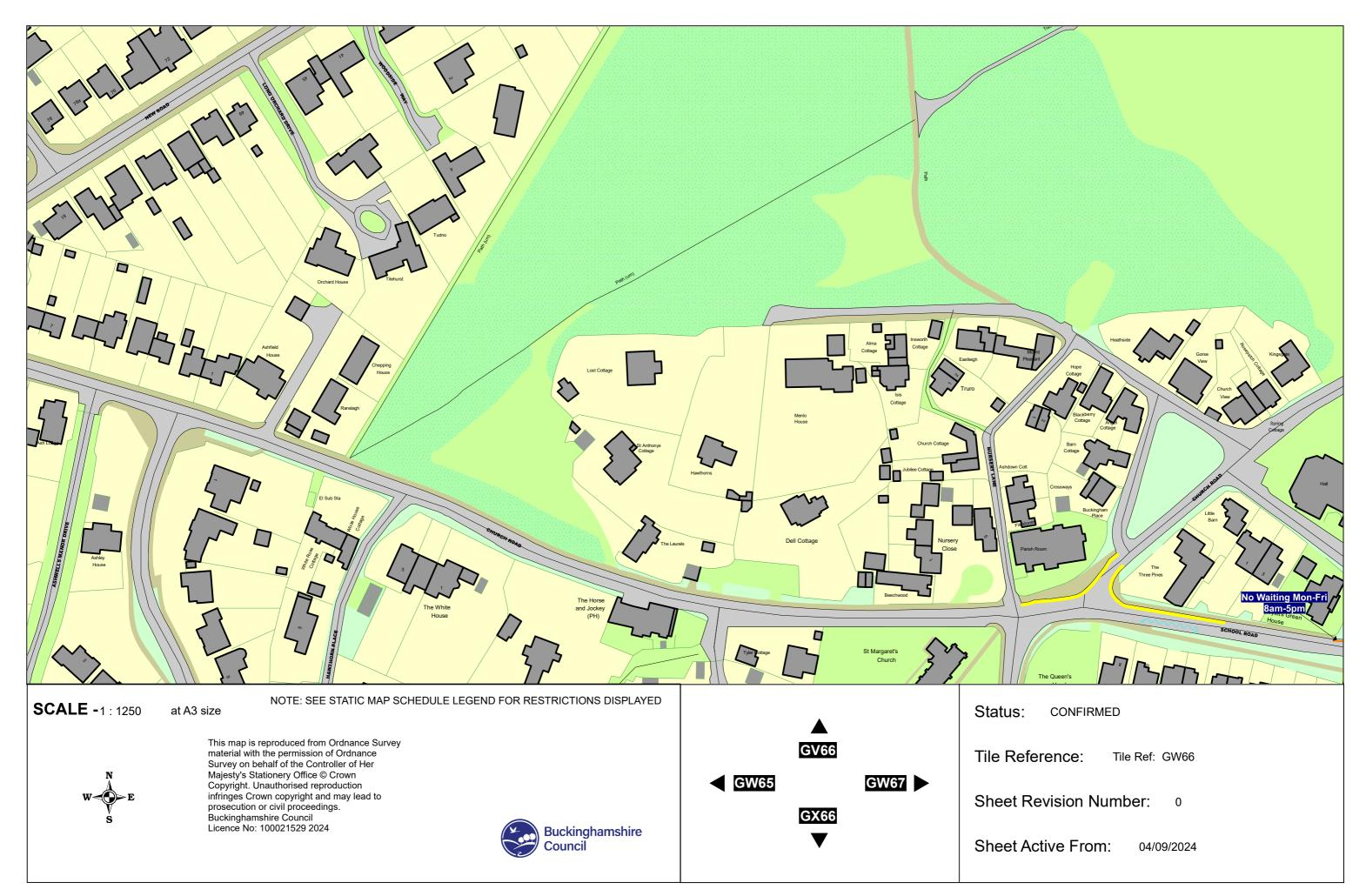


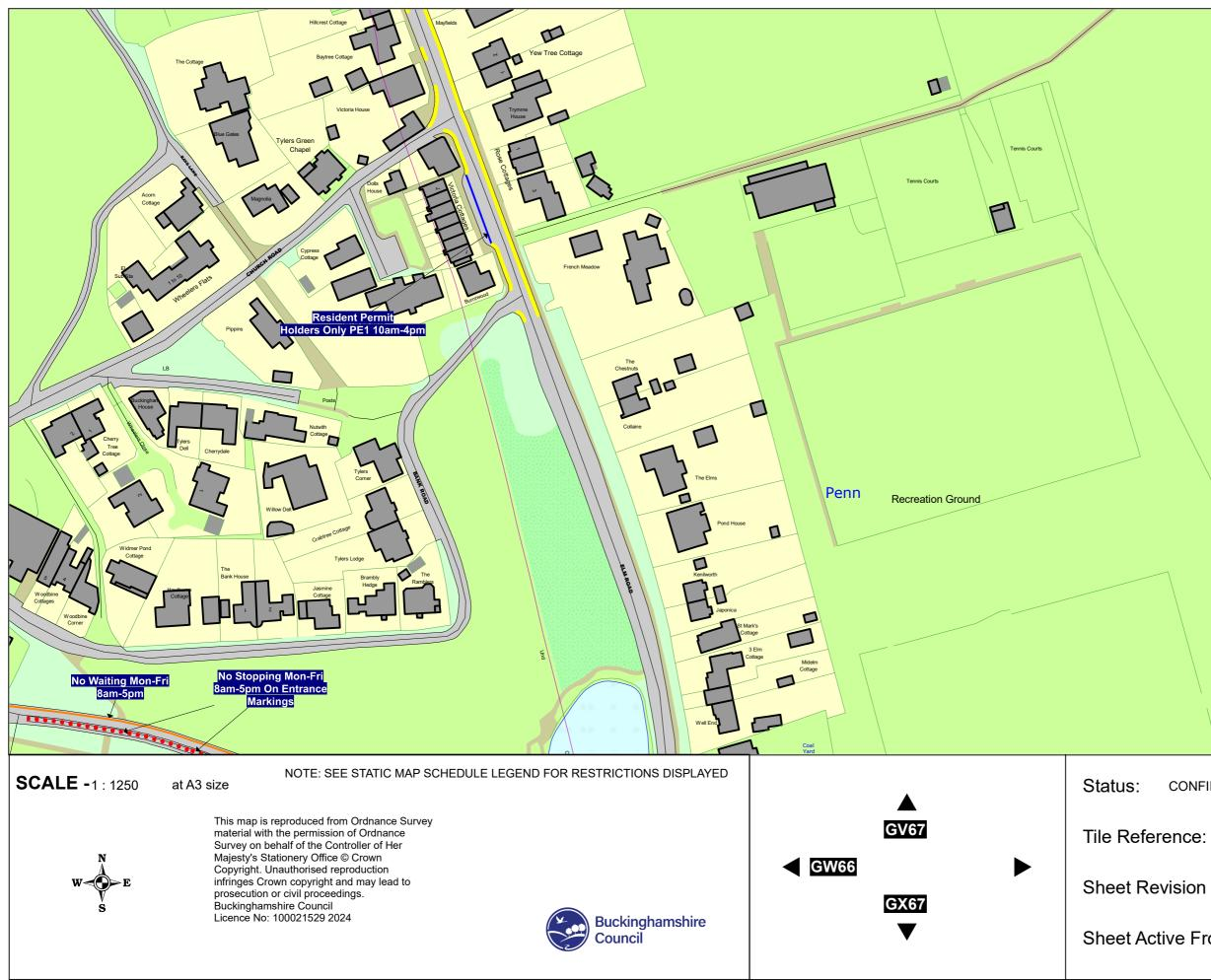












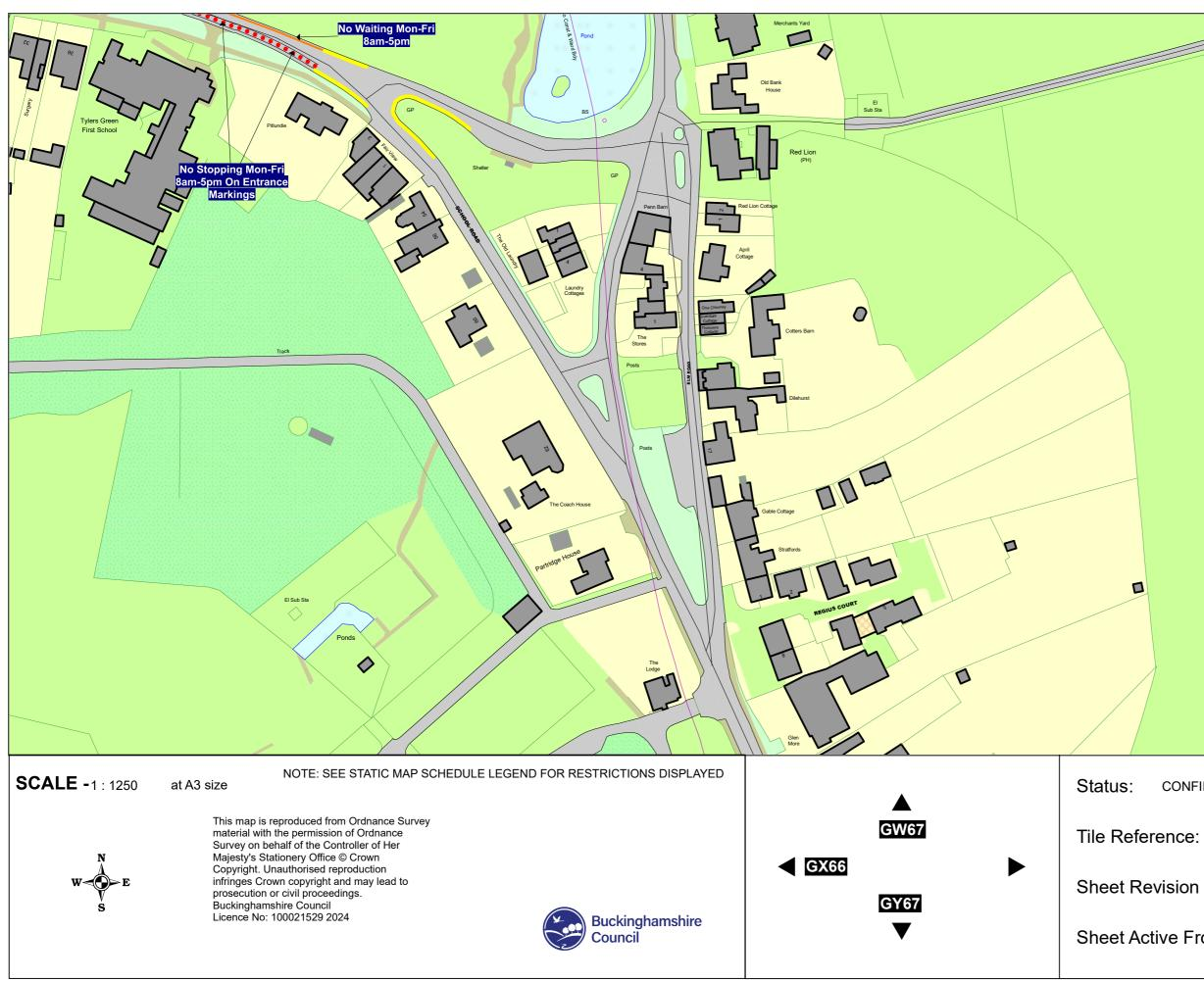
CONFIRMED

Tile Ref: GW67

Sheet Revision Number: 1

Sheet Active From: 04/09/2024



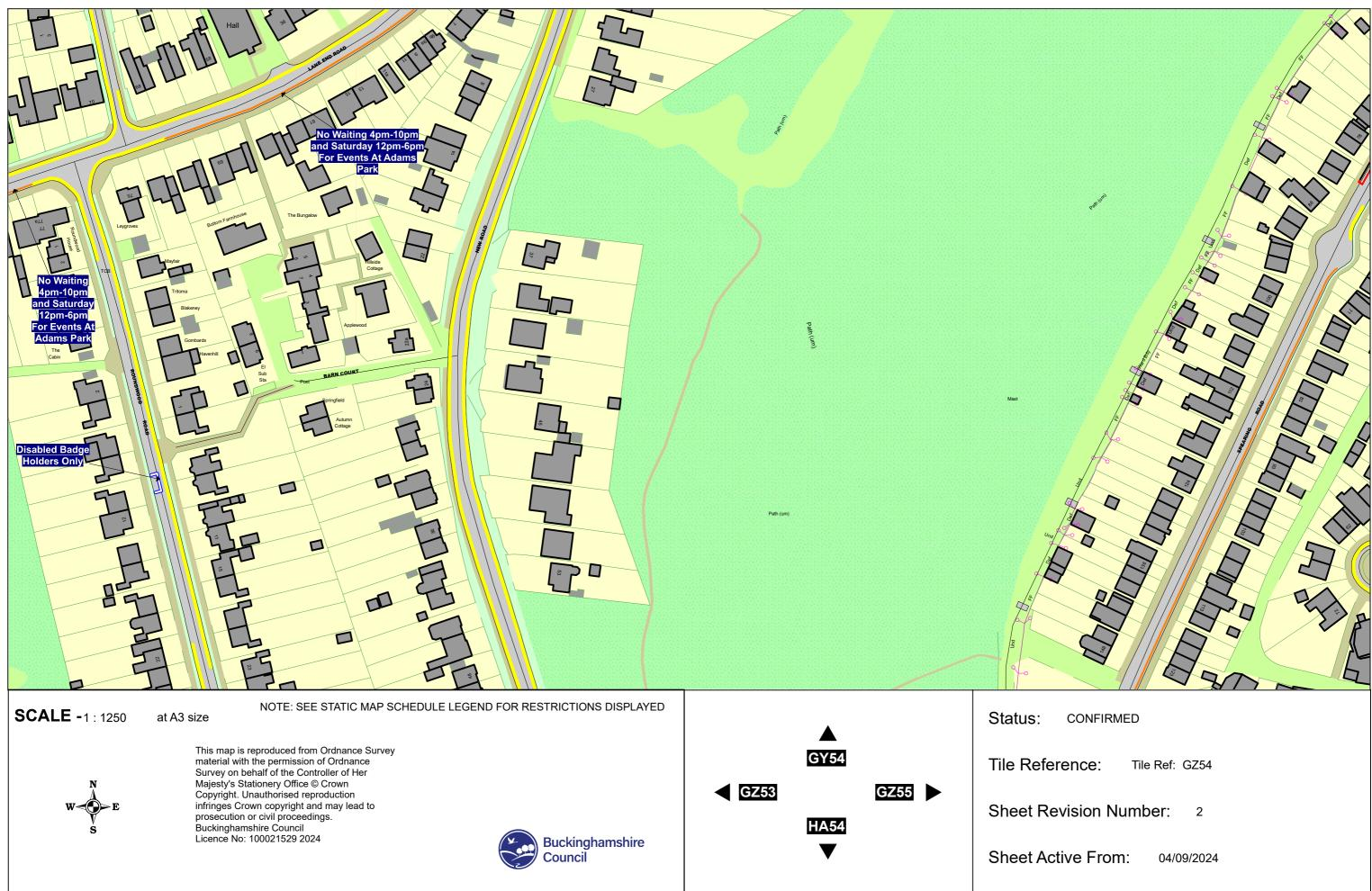


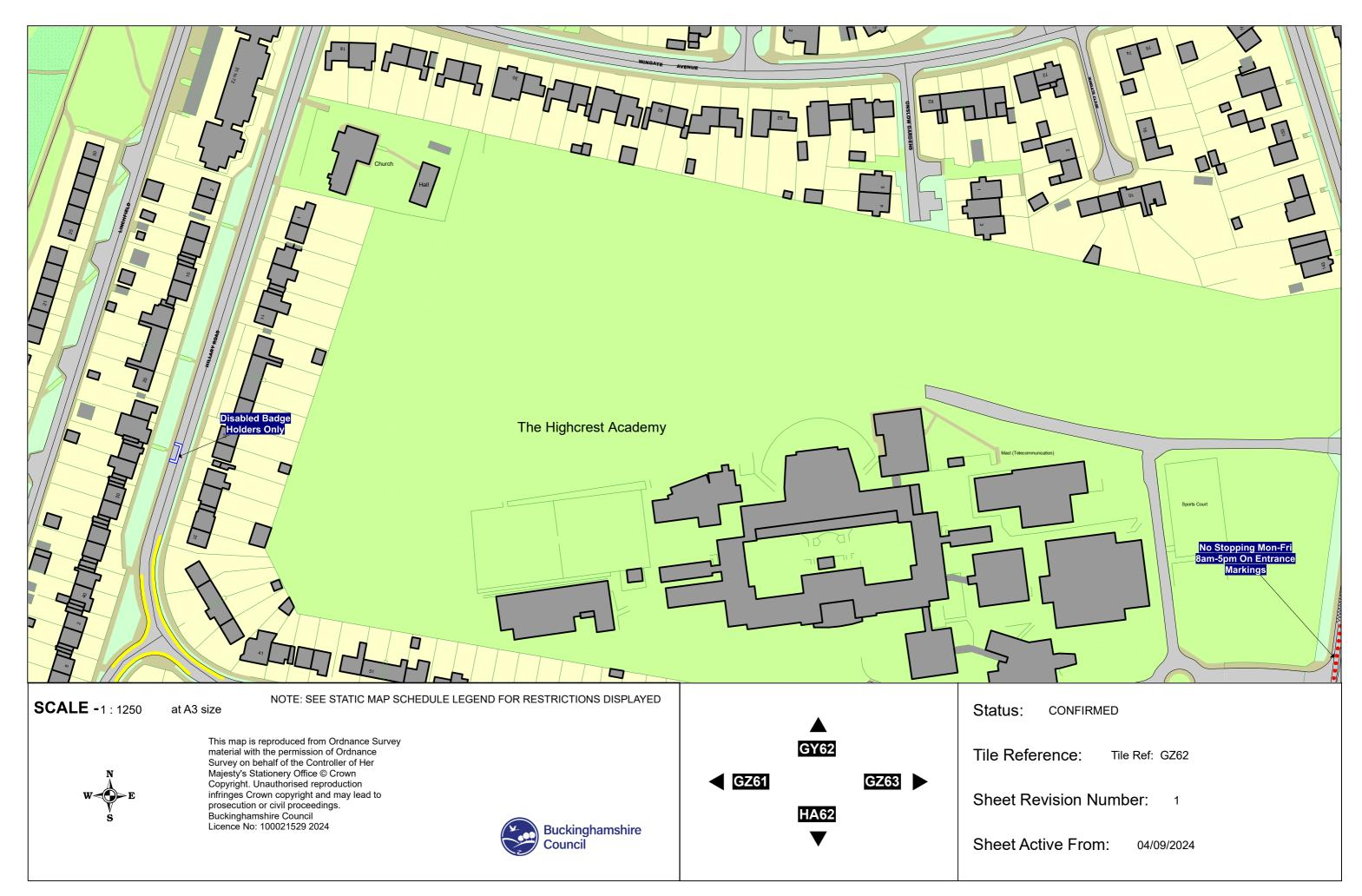


Tile Ref: GX67

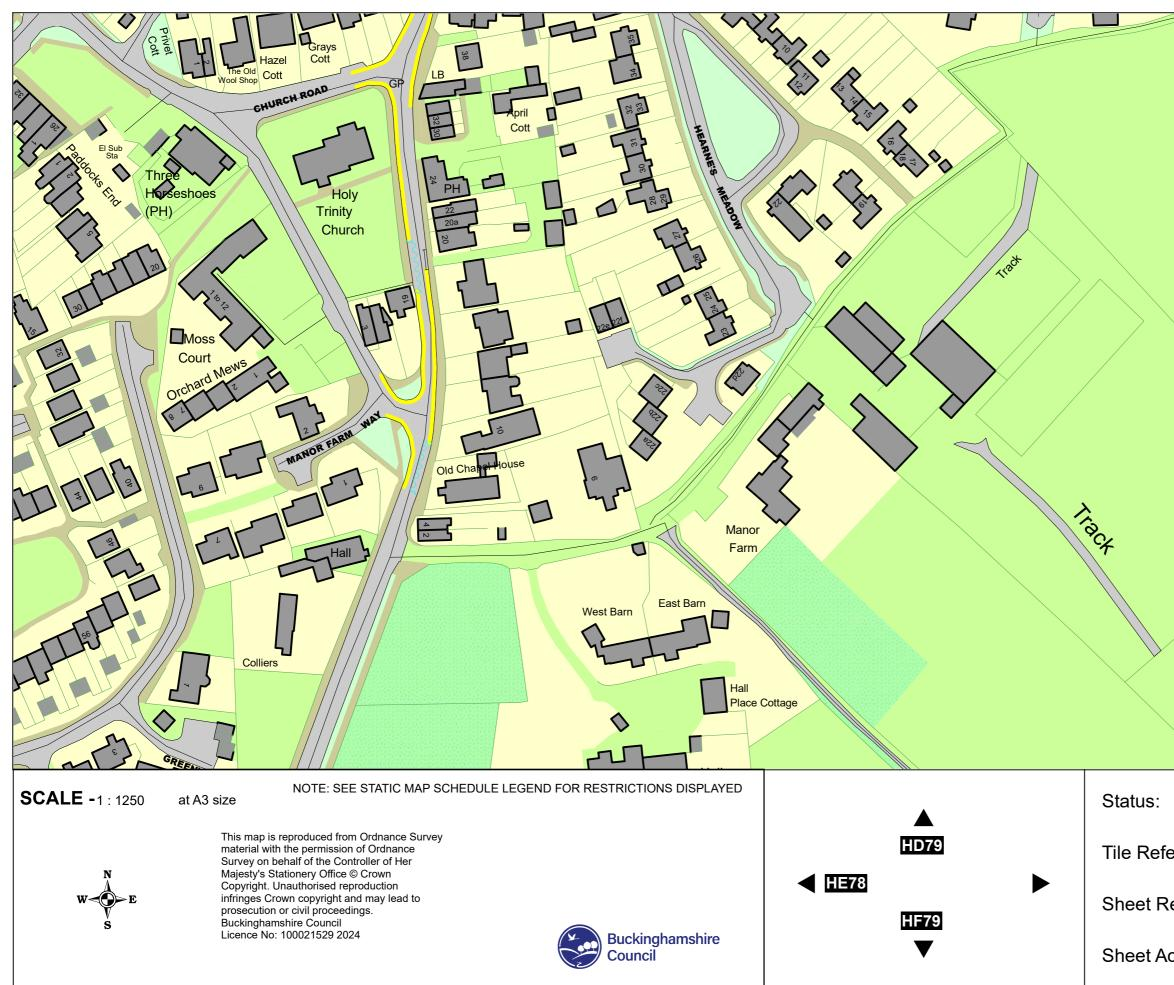
Sheet Revision Number: 1

Sheet Active From: 04/09/2024

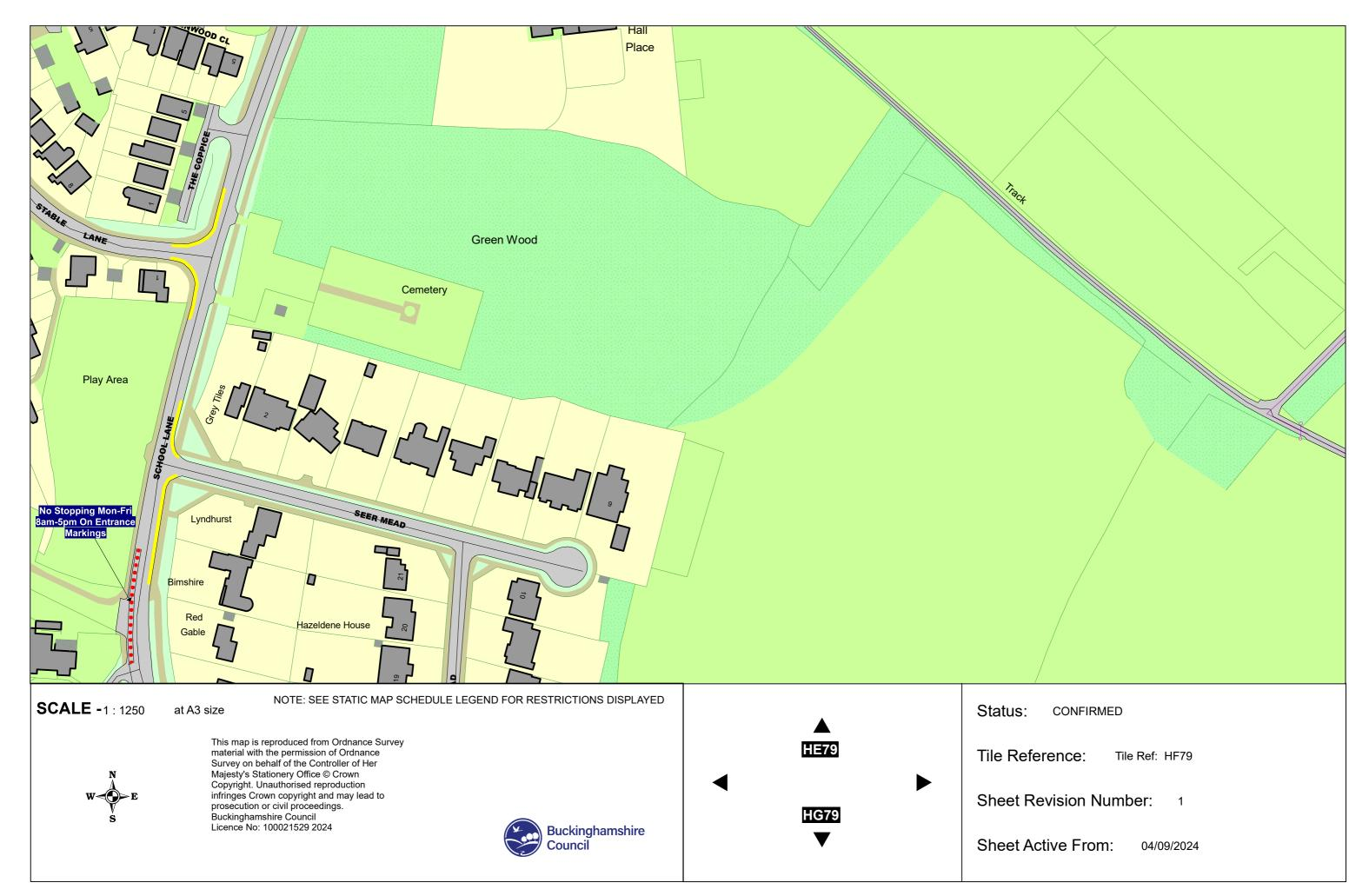


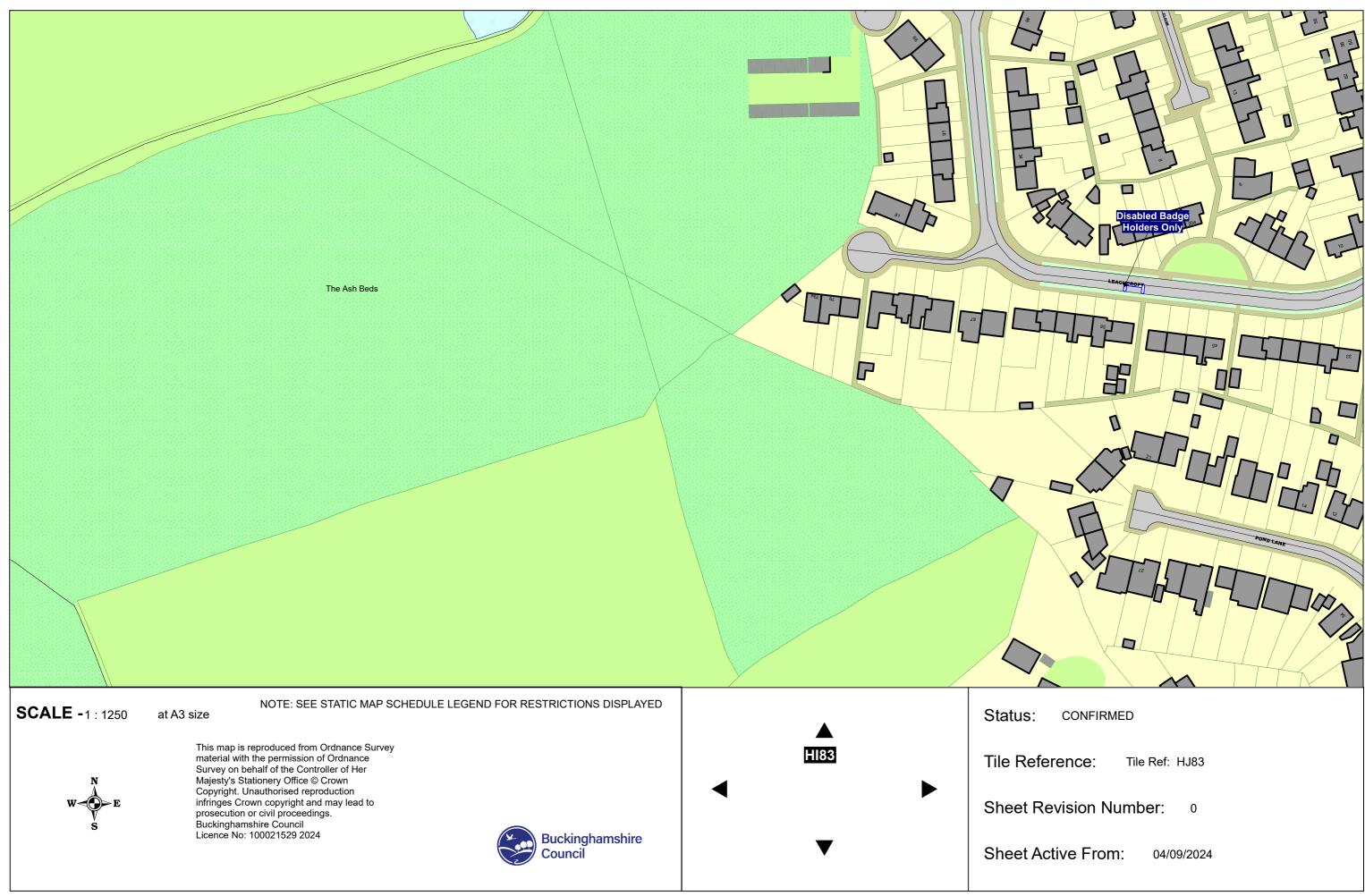


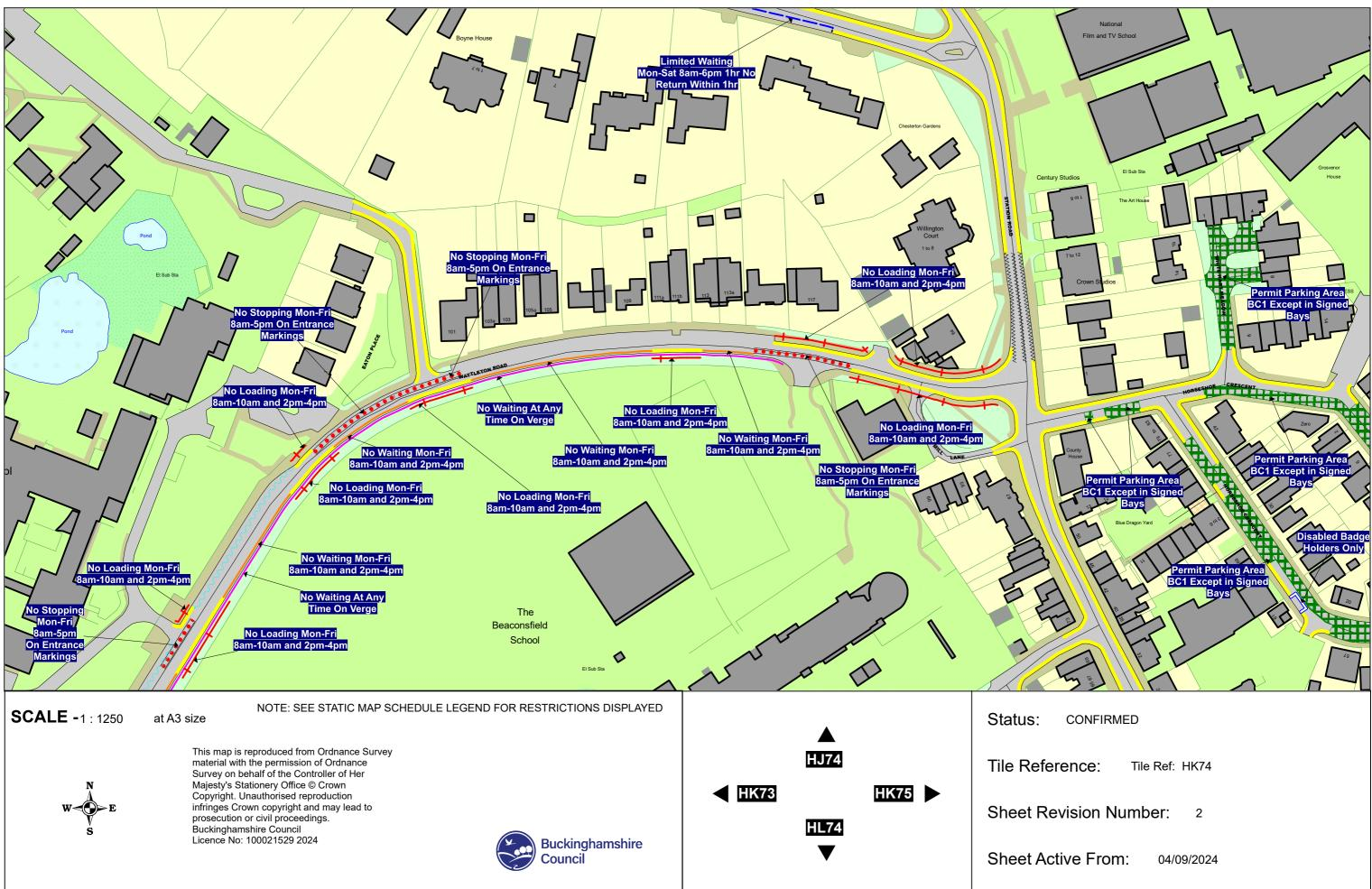


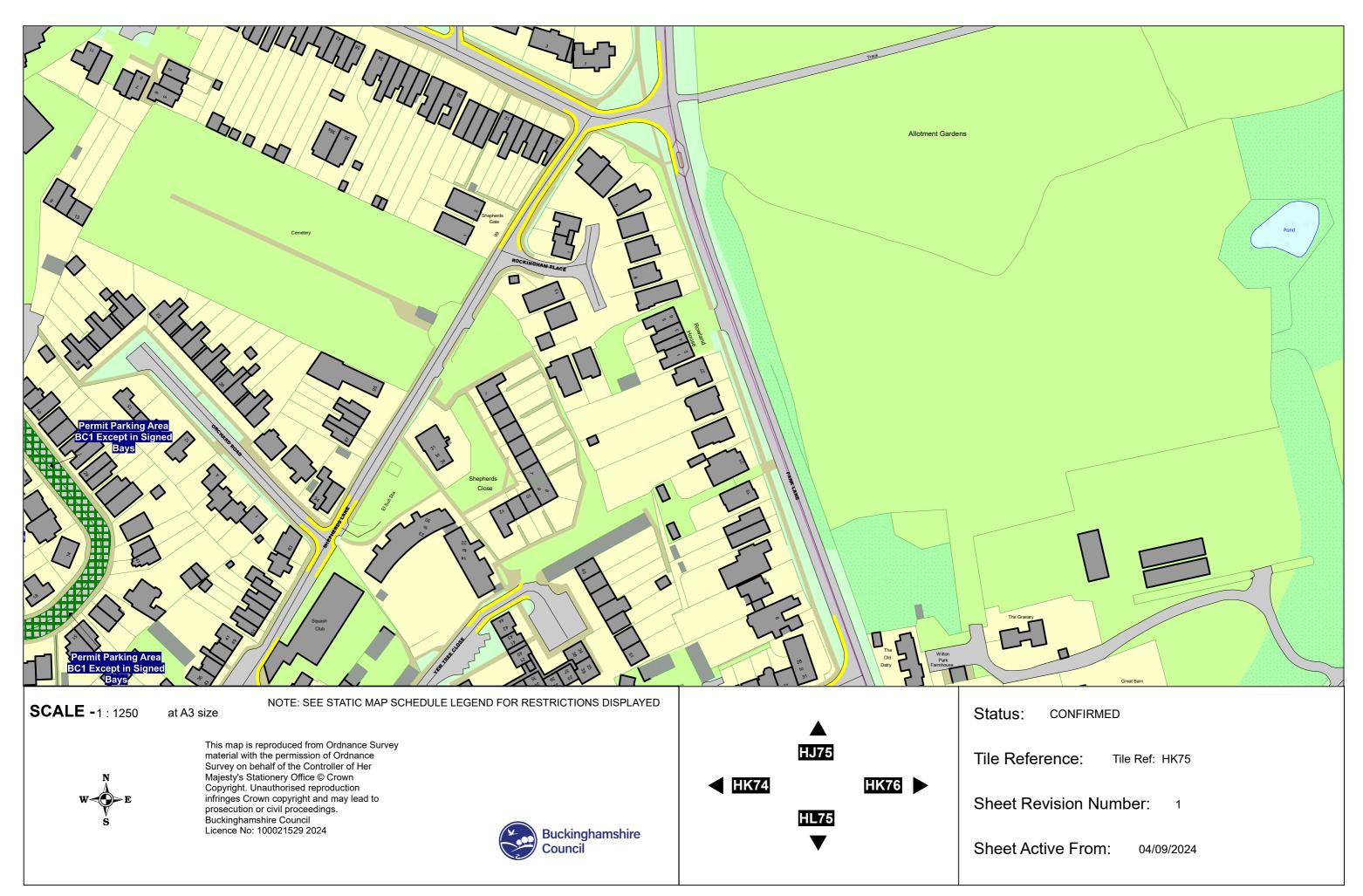


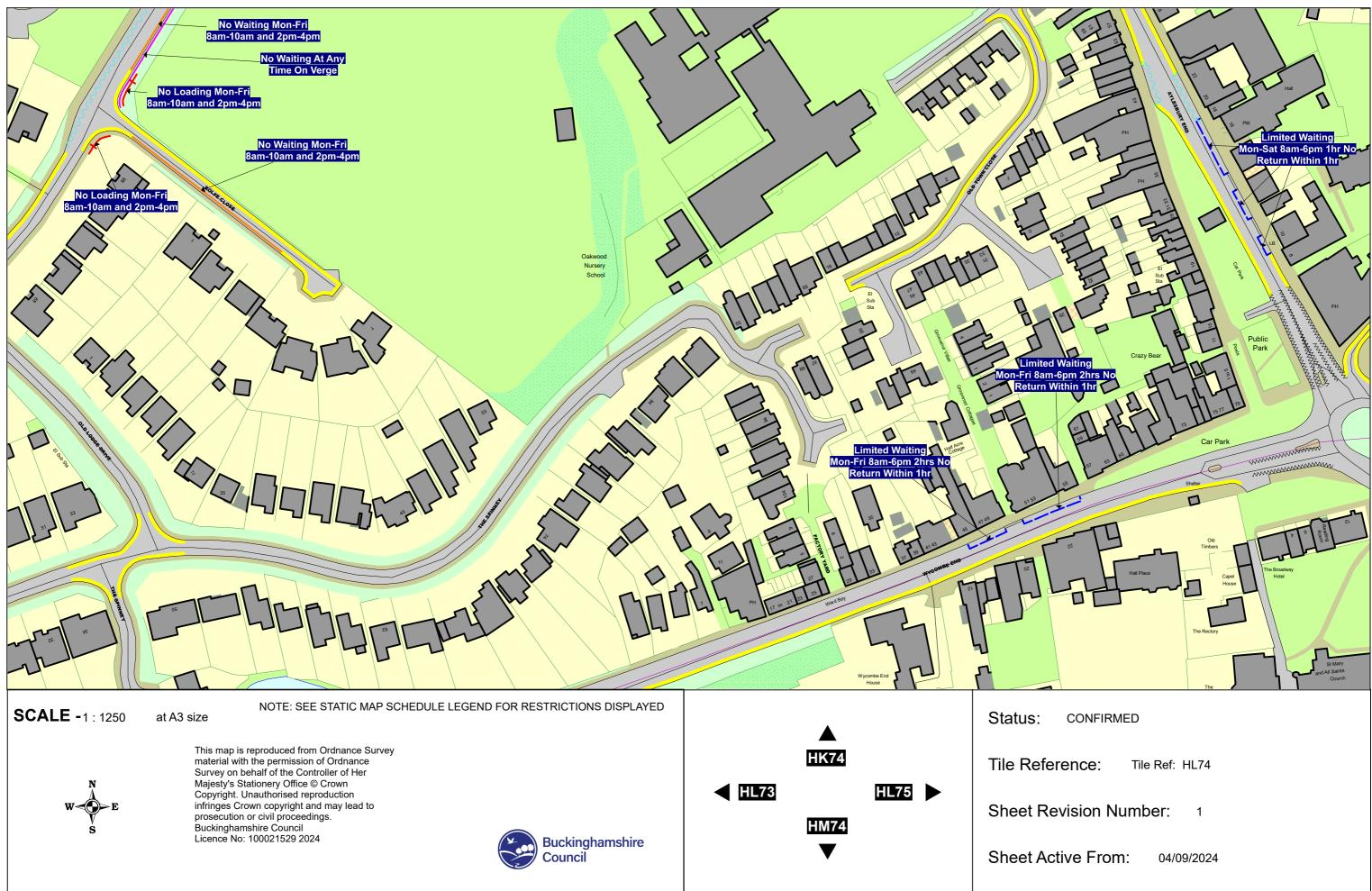
CONFIRMED
ference: Tile Ref: HE79
Revision Number: 1
Active From: 04/09/2024

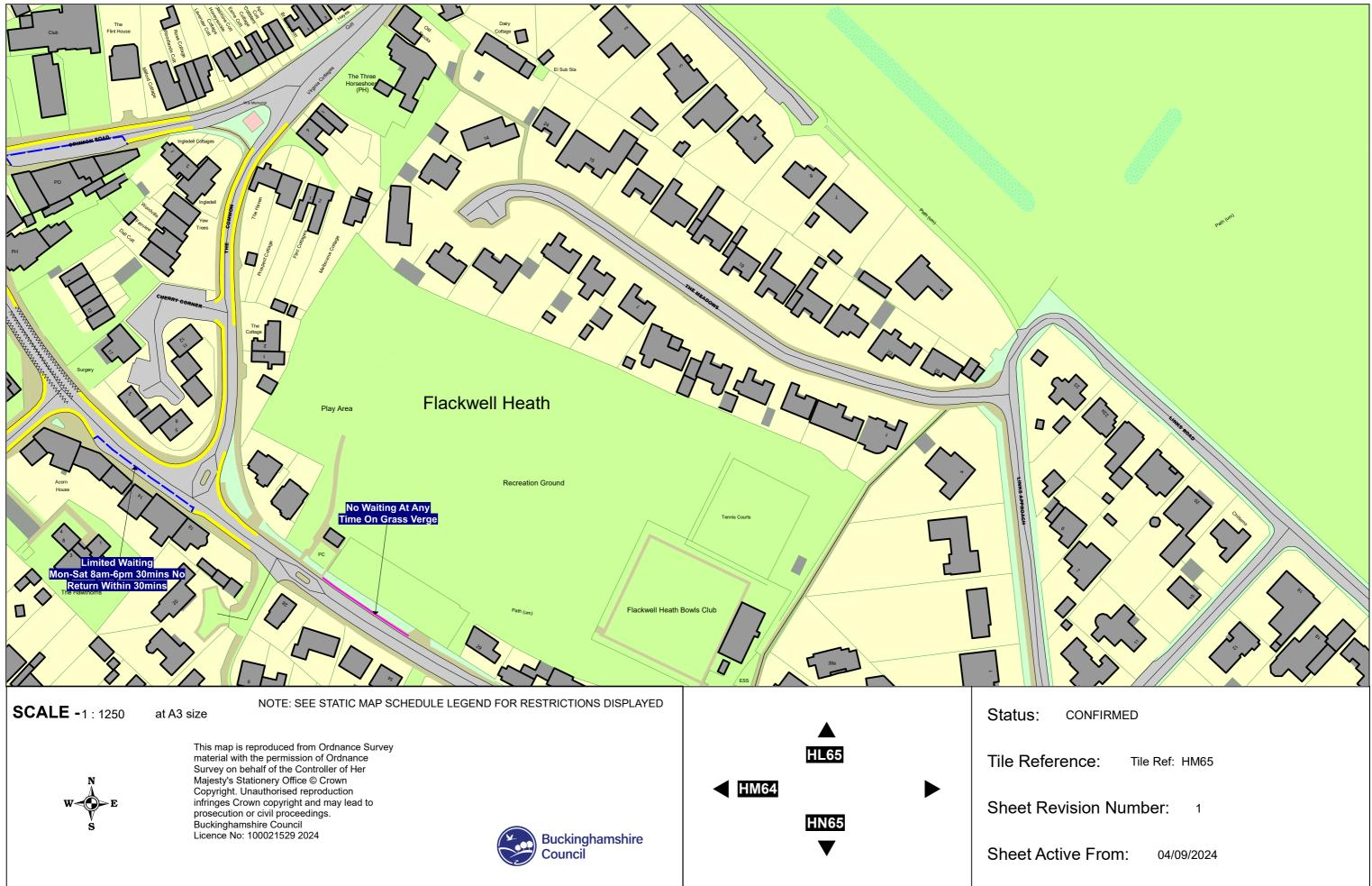


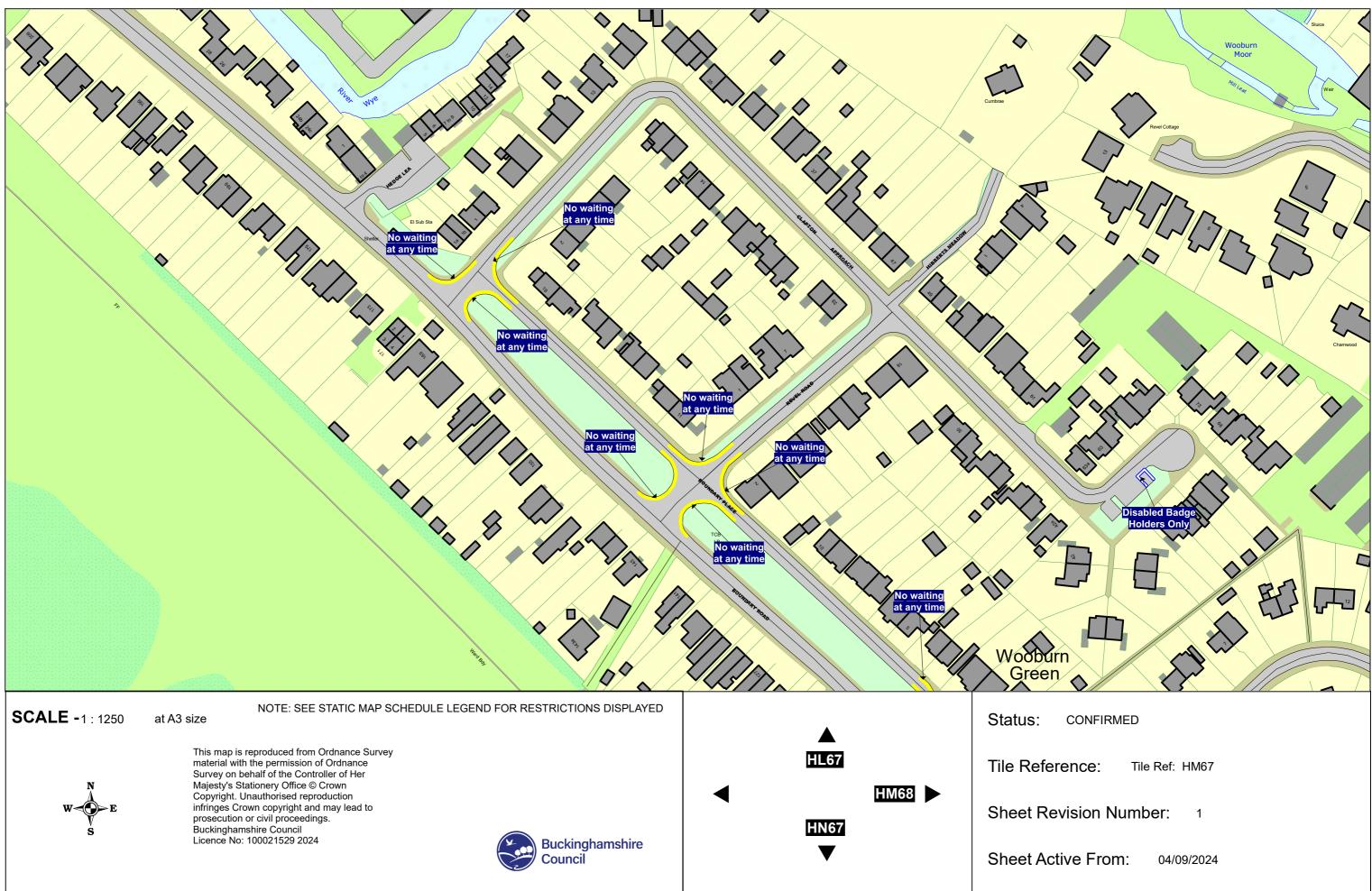


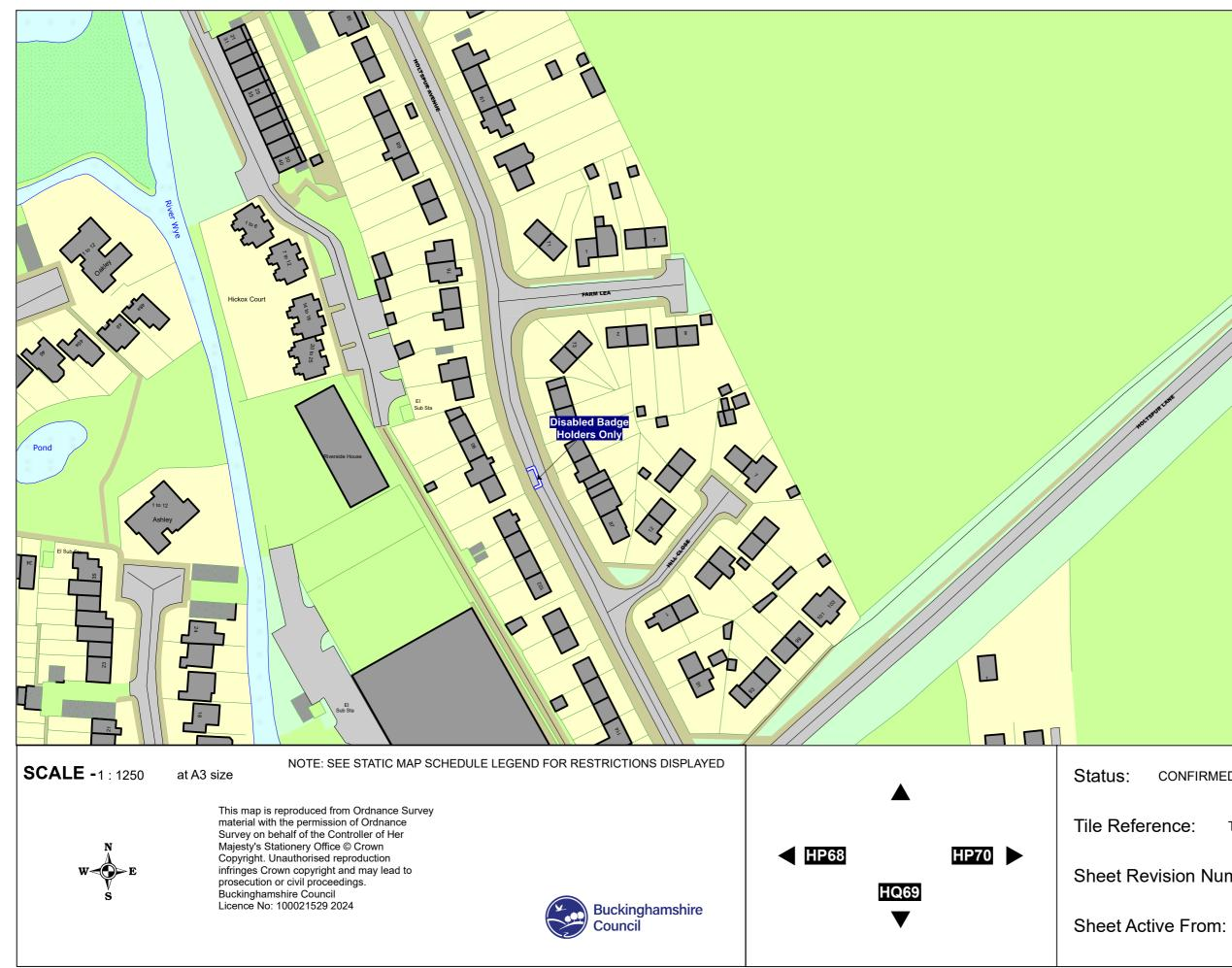










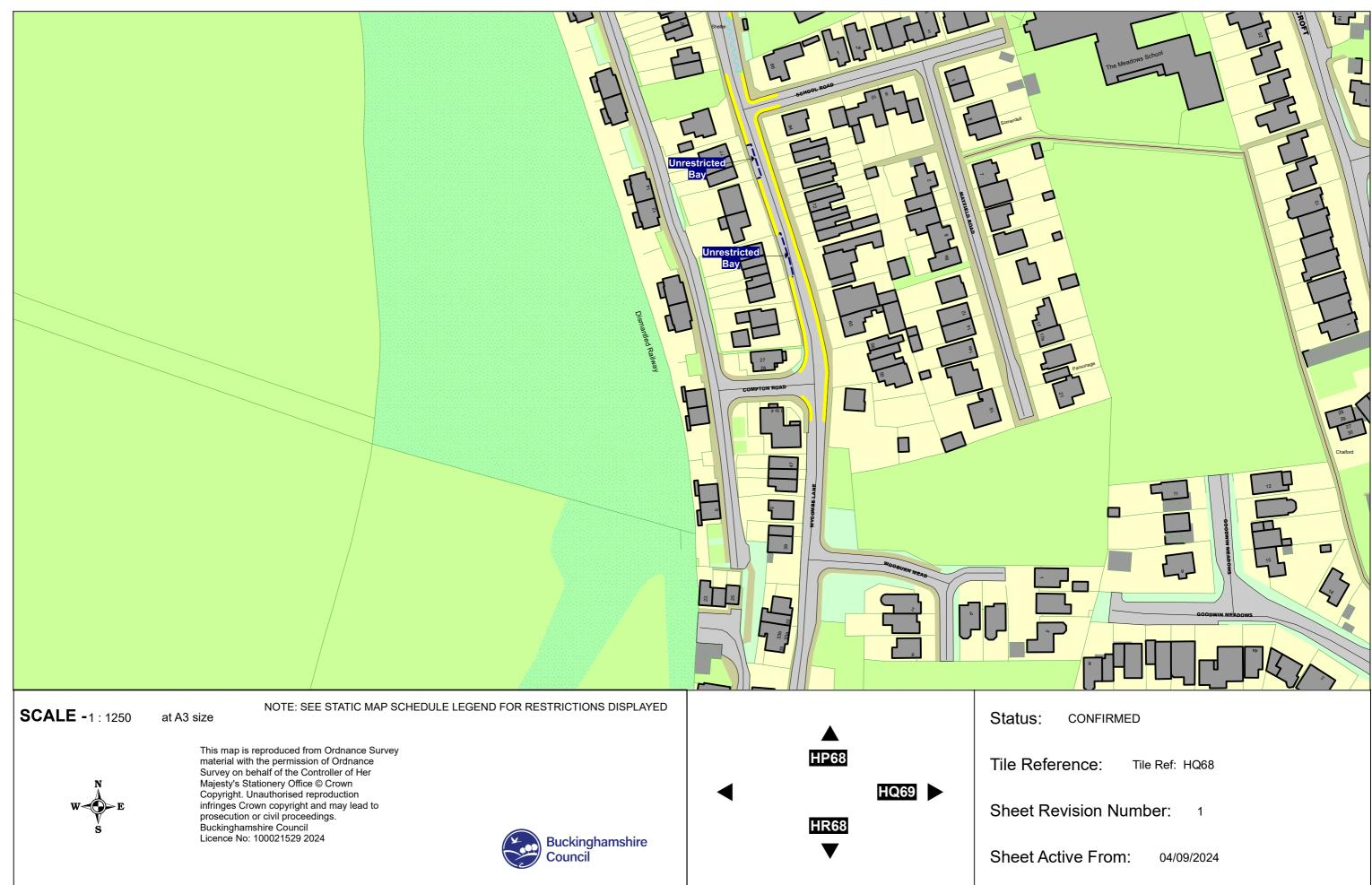


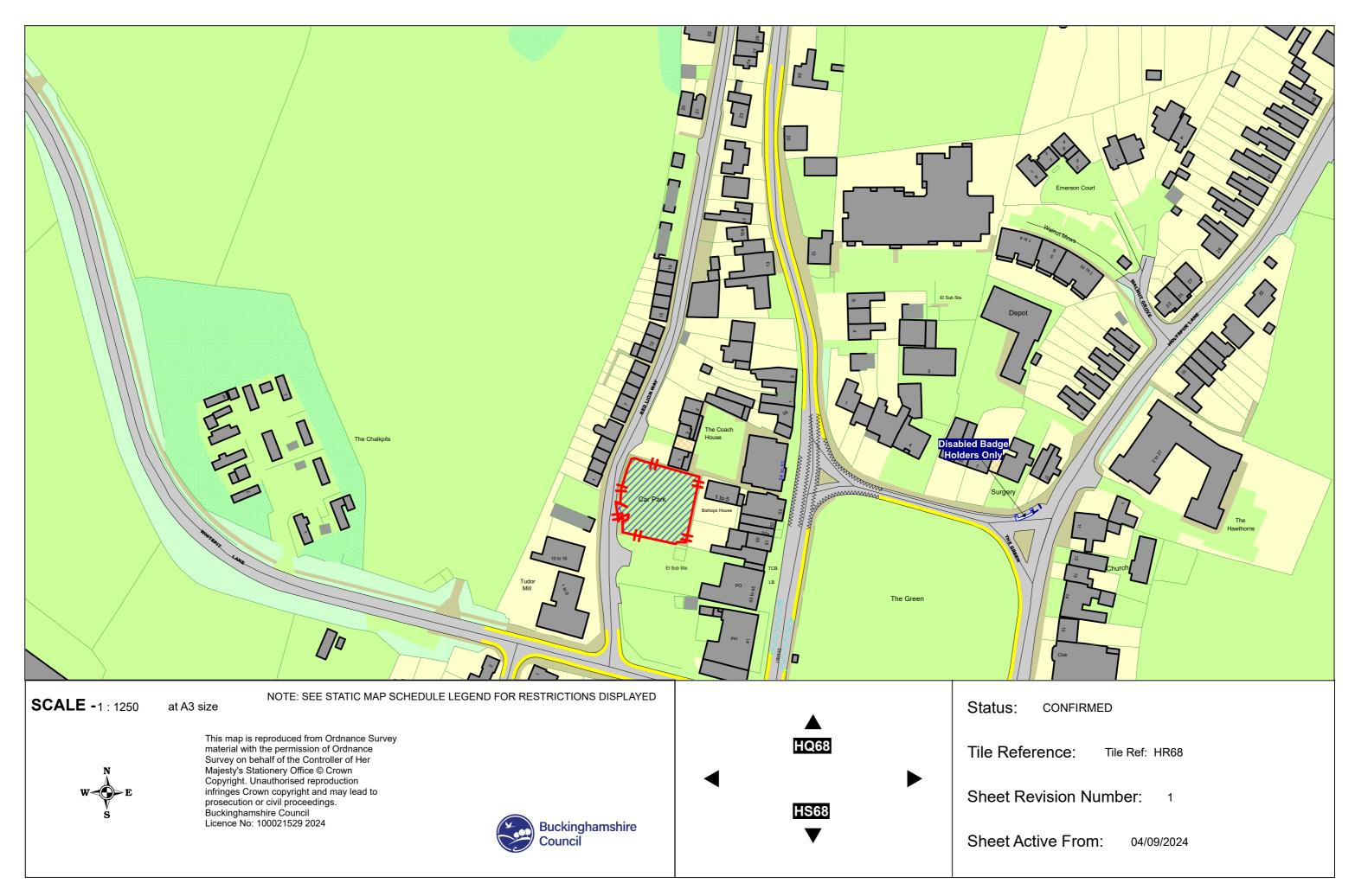
CONFIRMED

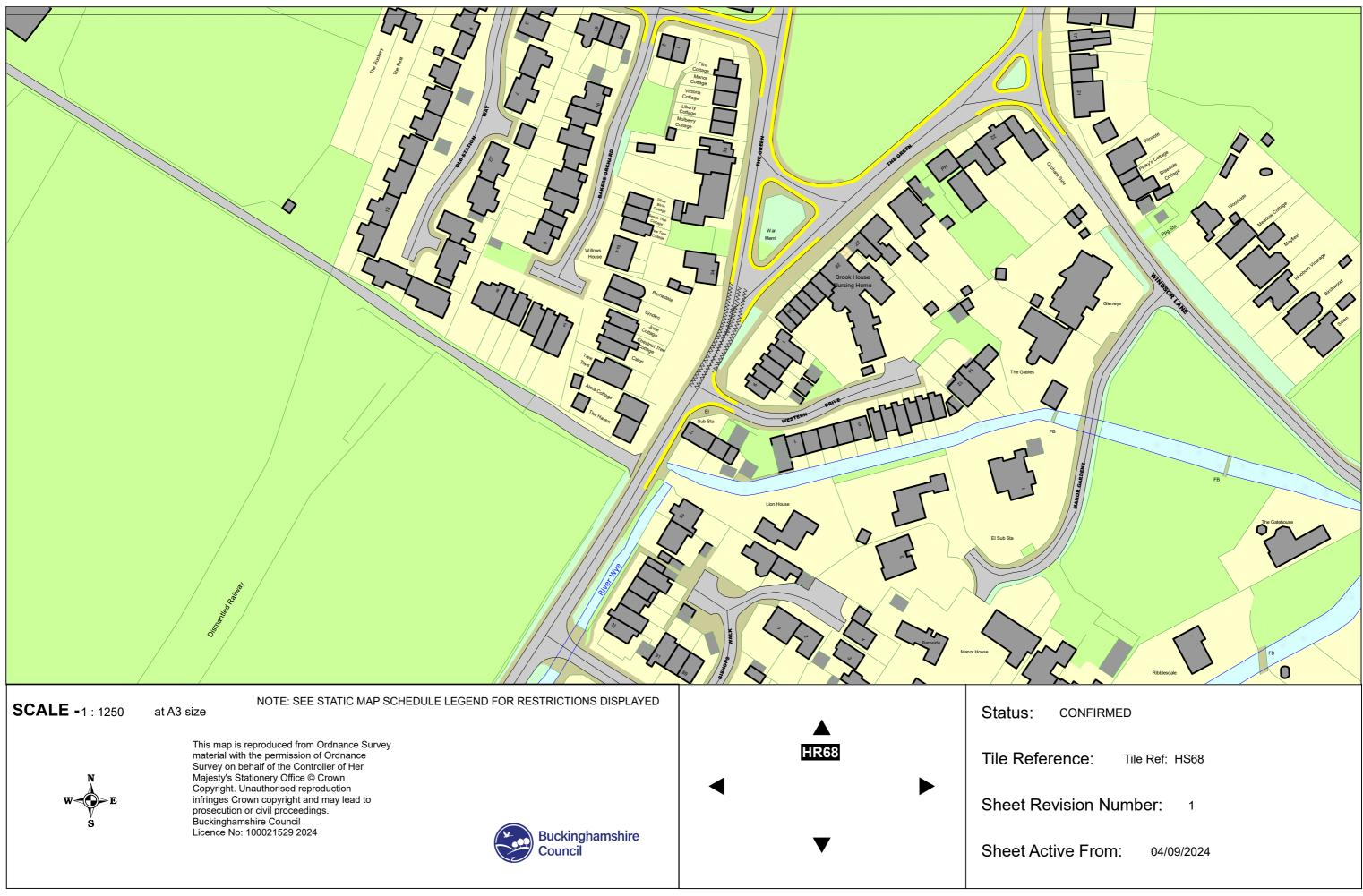
Tile Ref: HP69

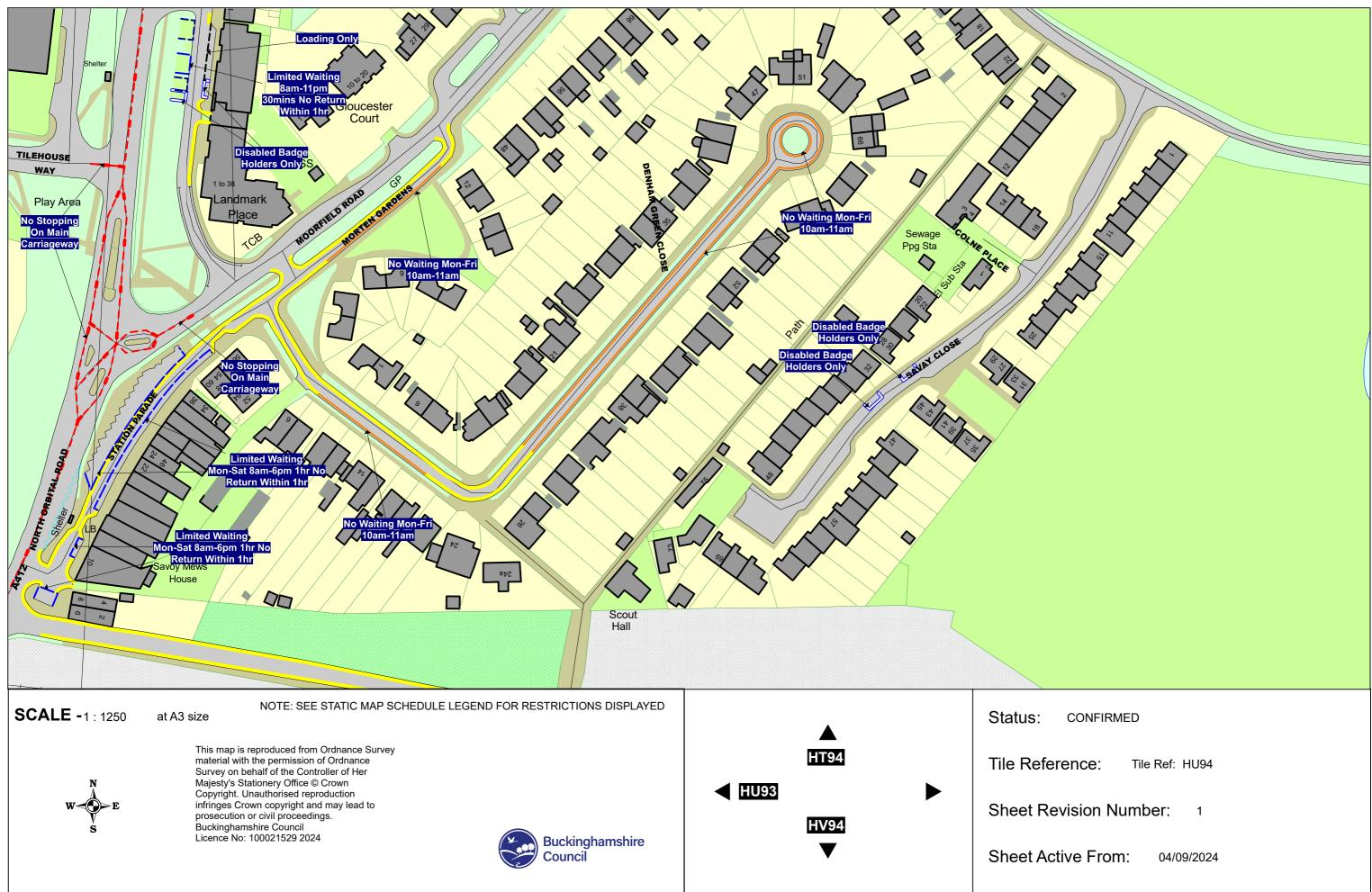
Sheet Revision Number: 0

04/09/2024













This map is reproduced from Ordnance Survey material with the permission of Ordnance Survey on behalf of the Controller of Her Majesty's Stationery Office © Crown Copyright. Unauthorised reproduction infringes Crown copyright and may lead to prosecution or civil proceedings. Buckinghamshire Council Licence No: 100021529 2024



Tile Reference: Tile Ref: HV64

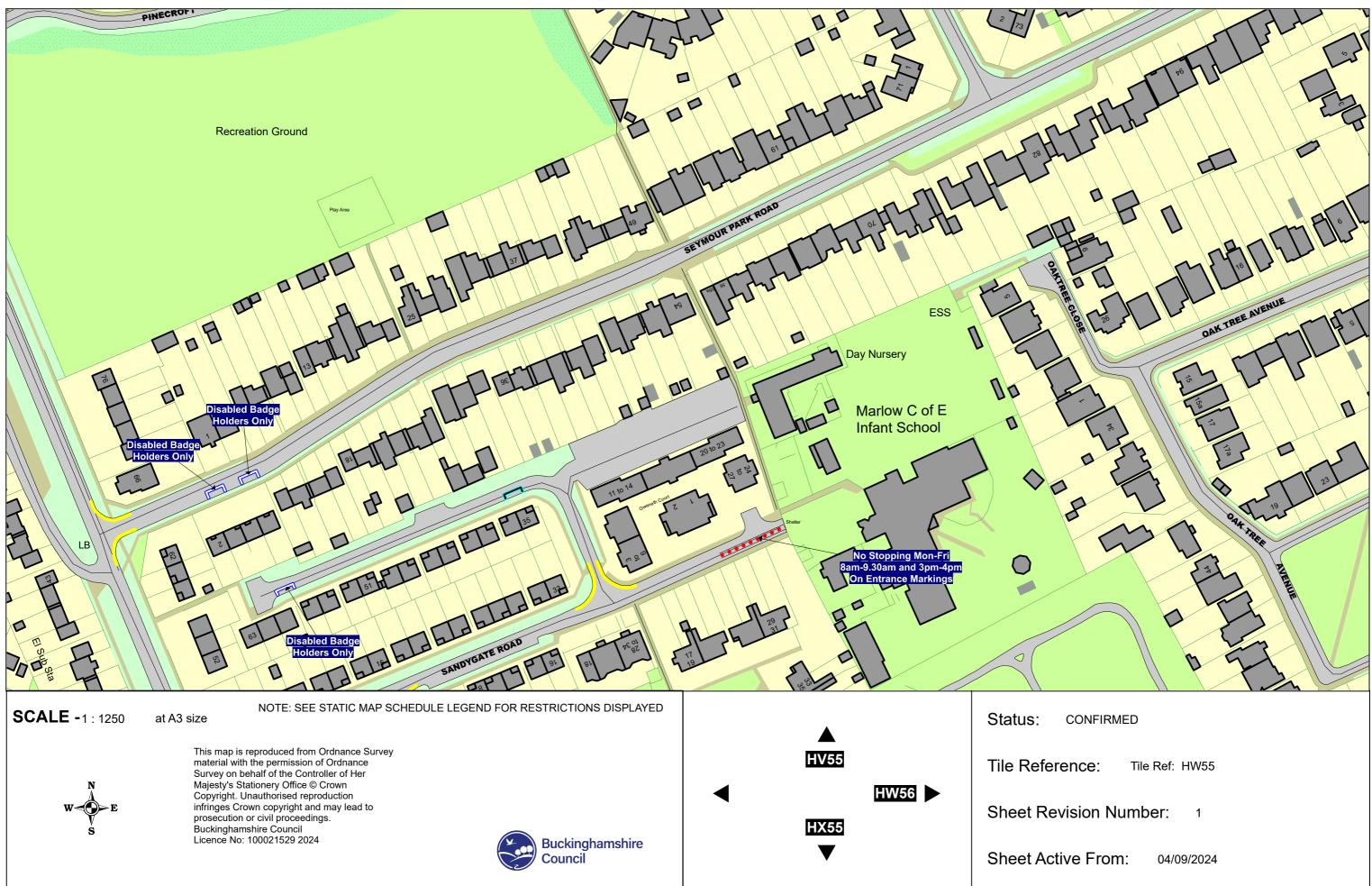
HV65

HW64

▼

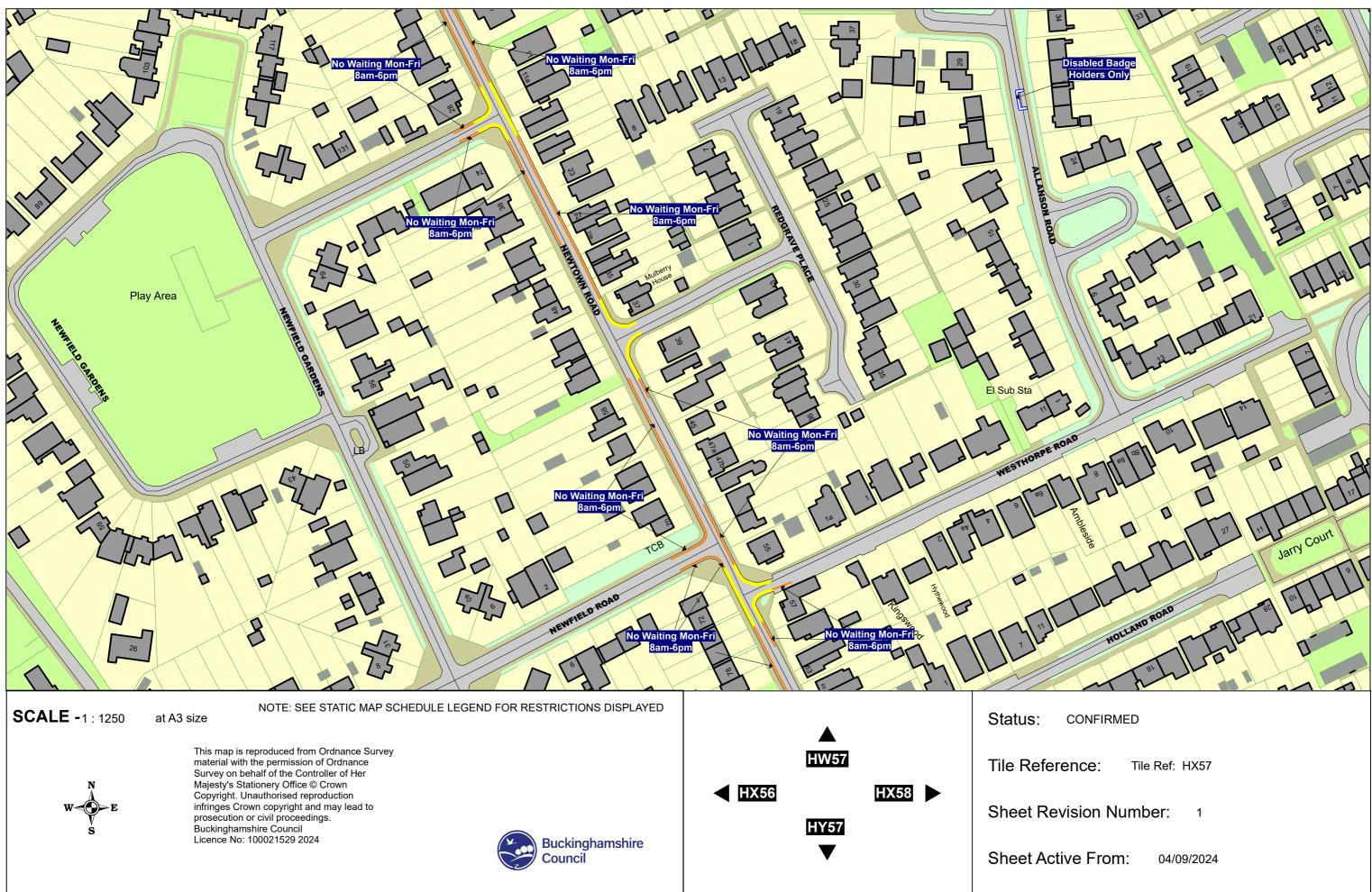
Sheet Active From: 04/09/2024

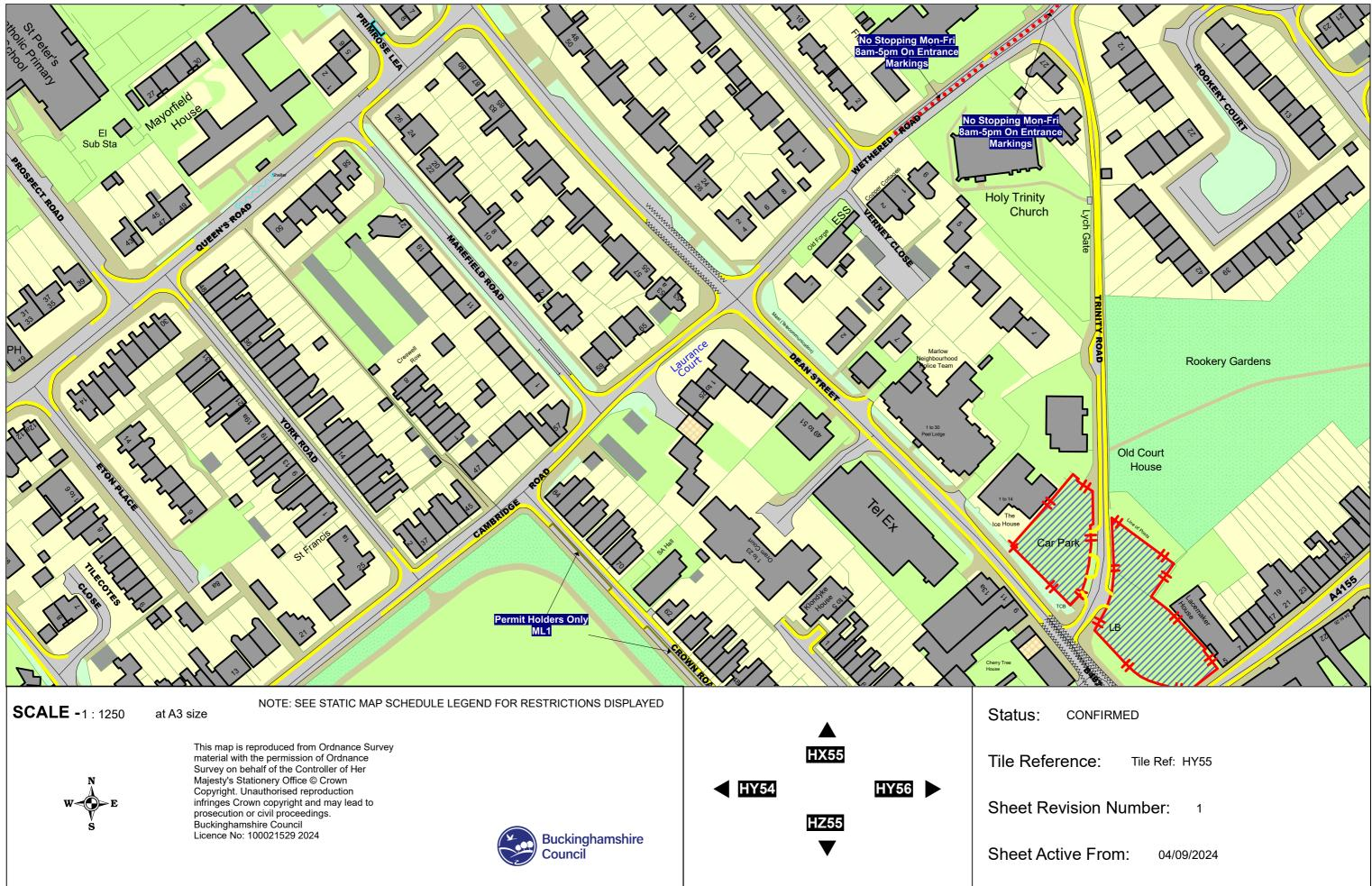
Sheet Revision Number: 1

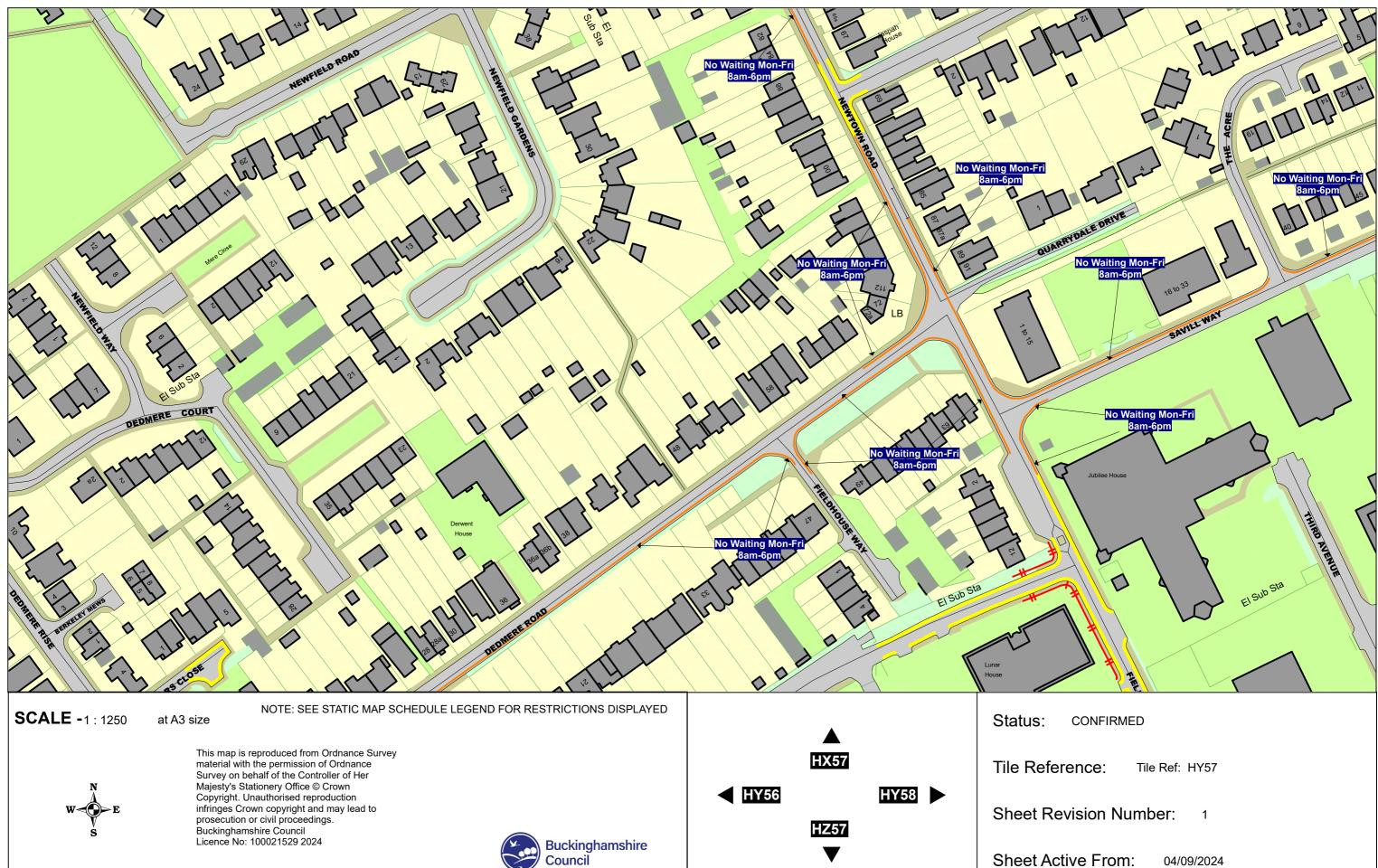


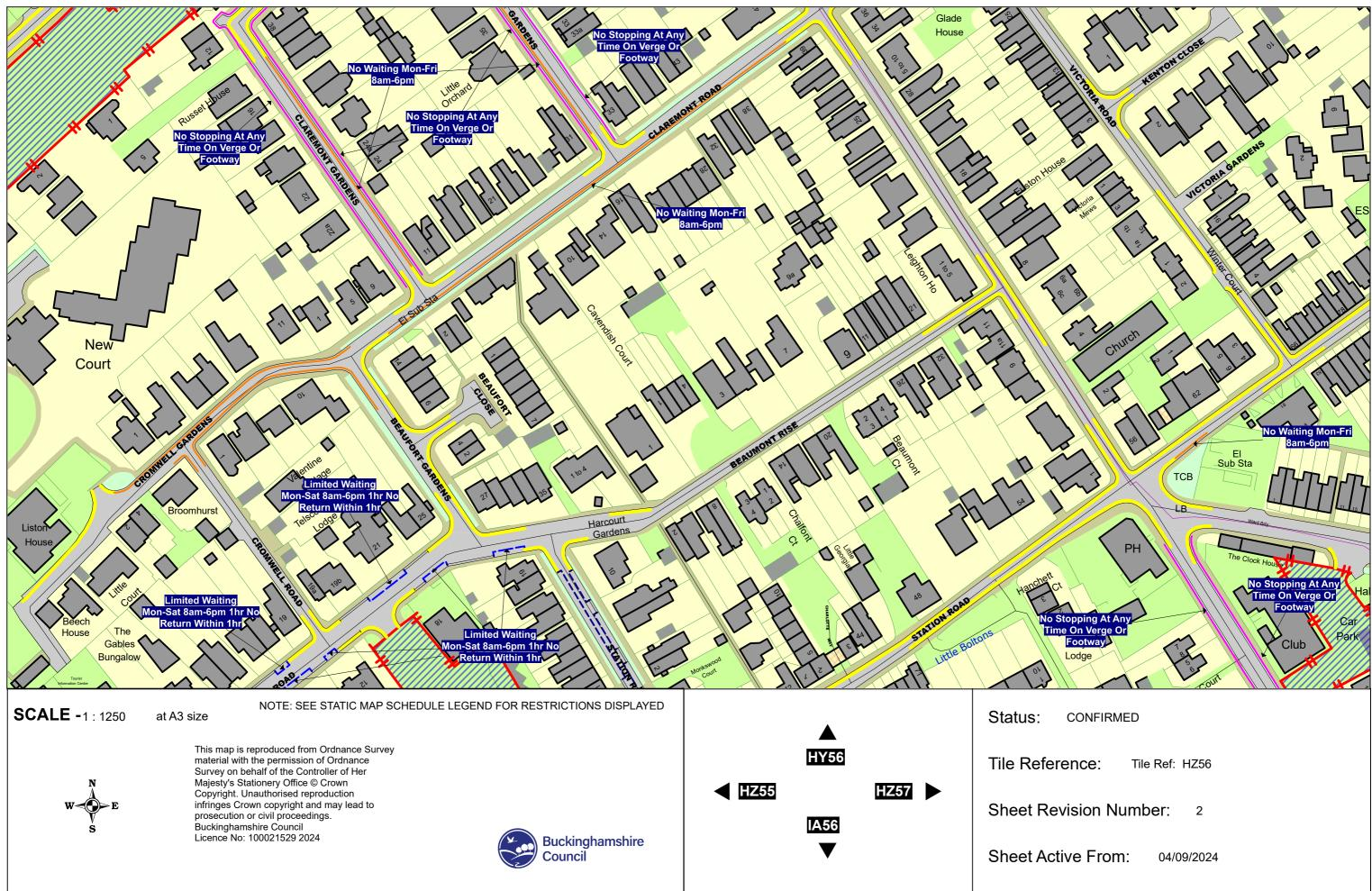


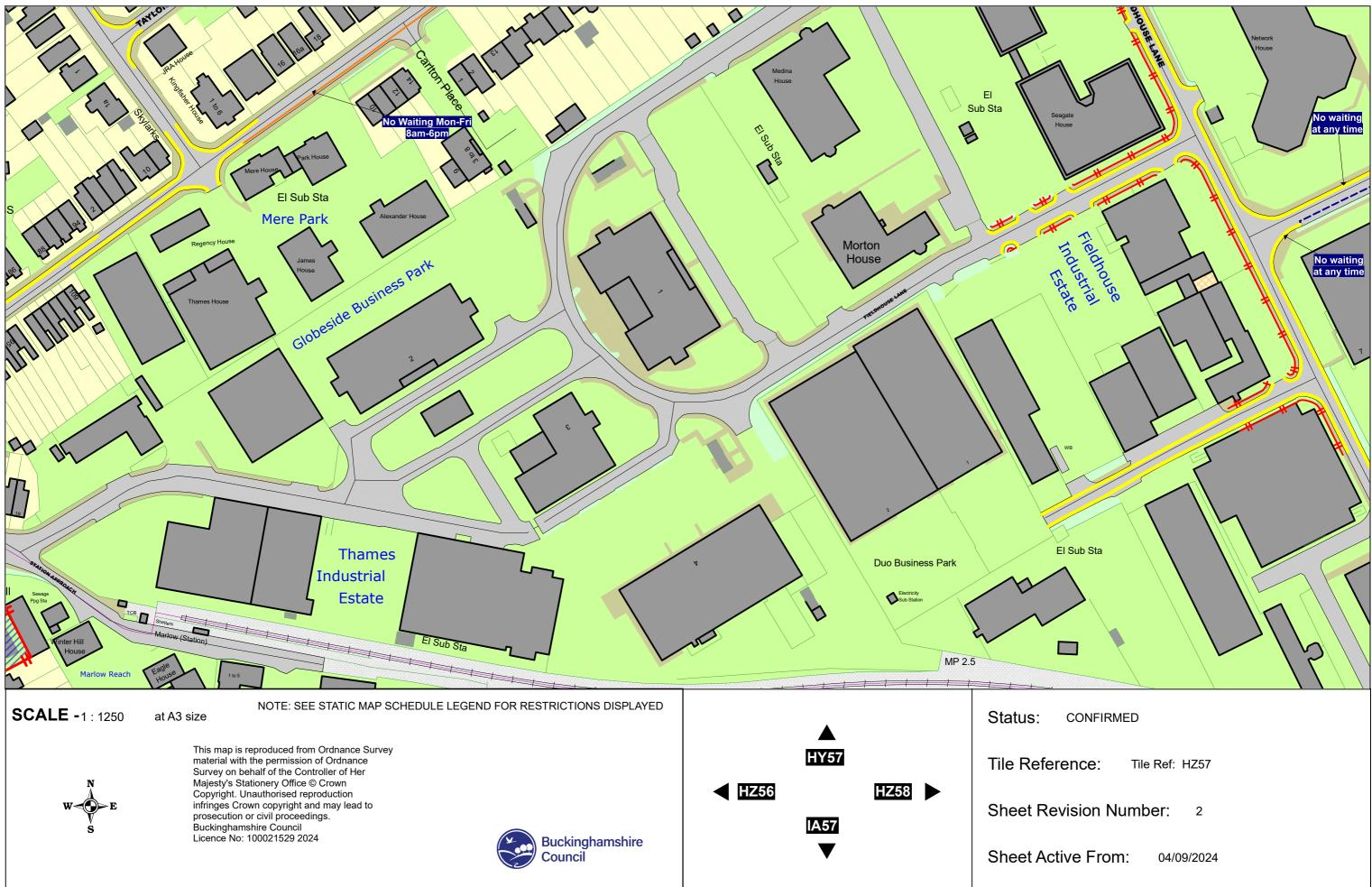




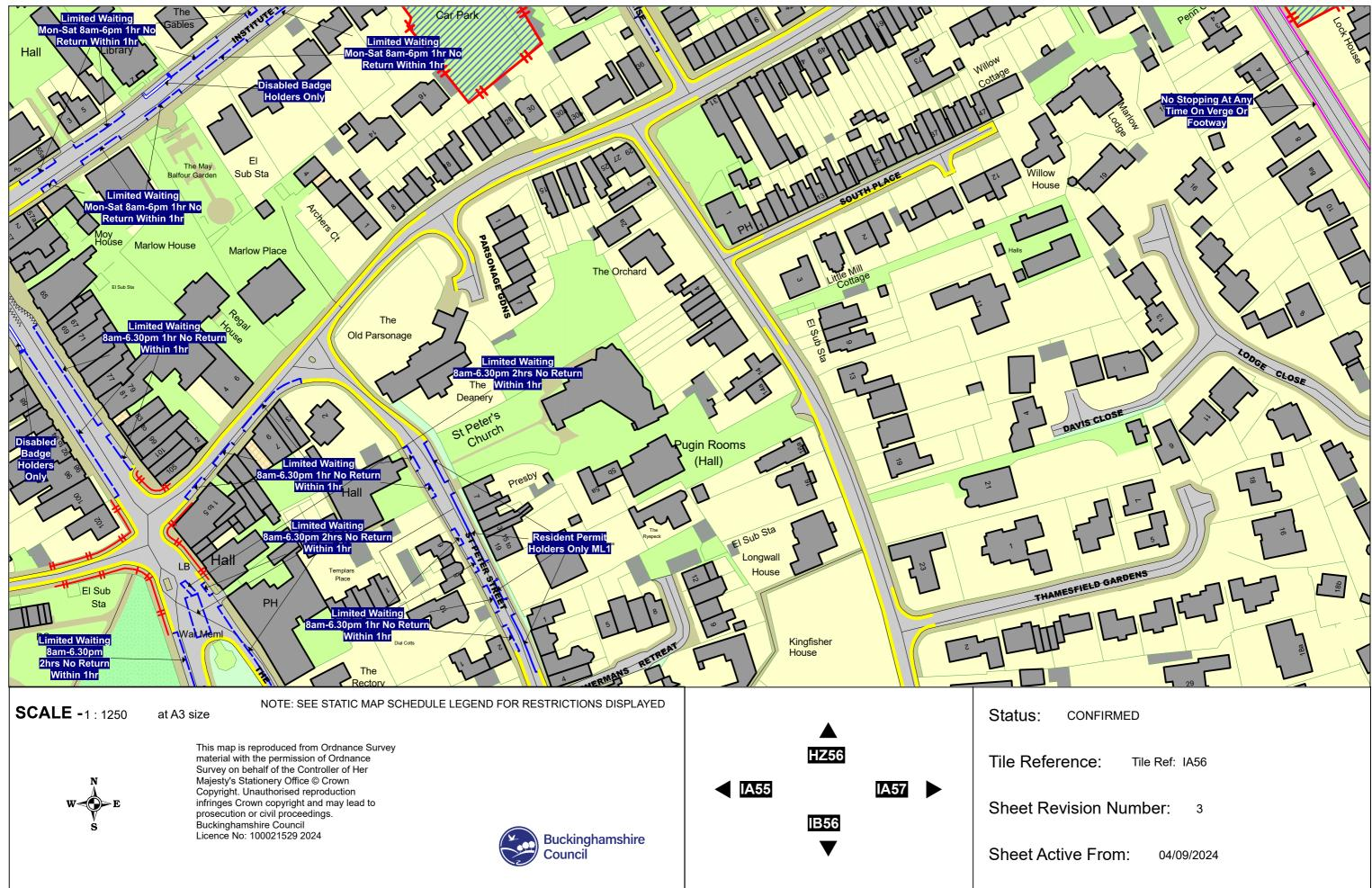


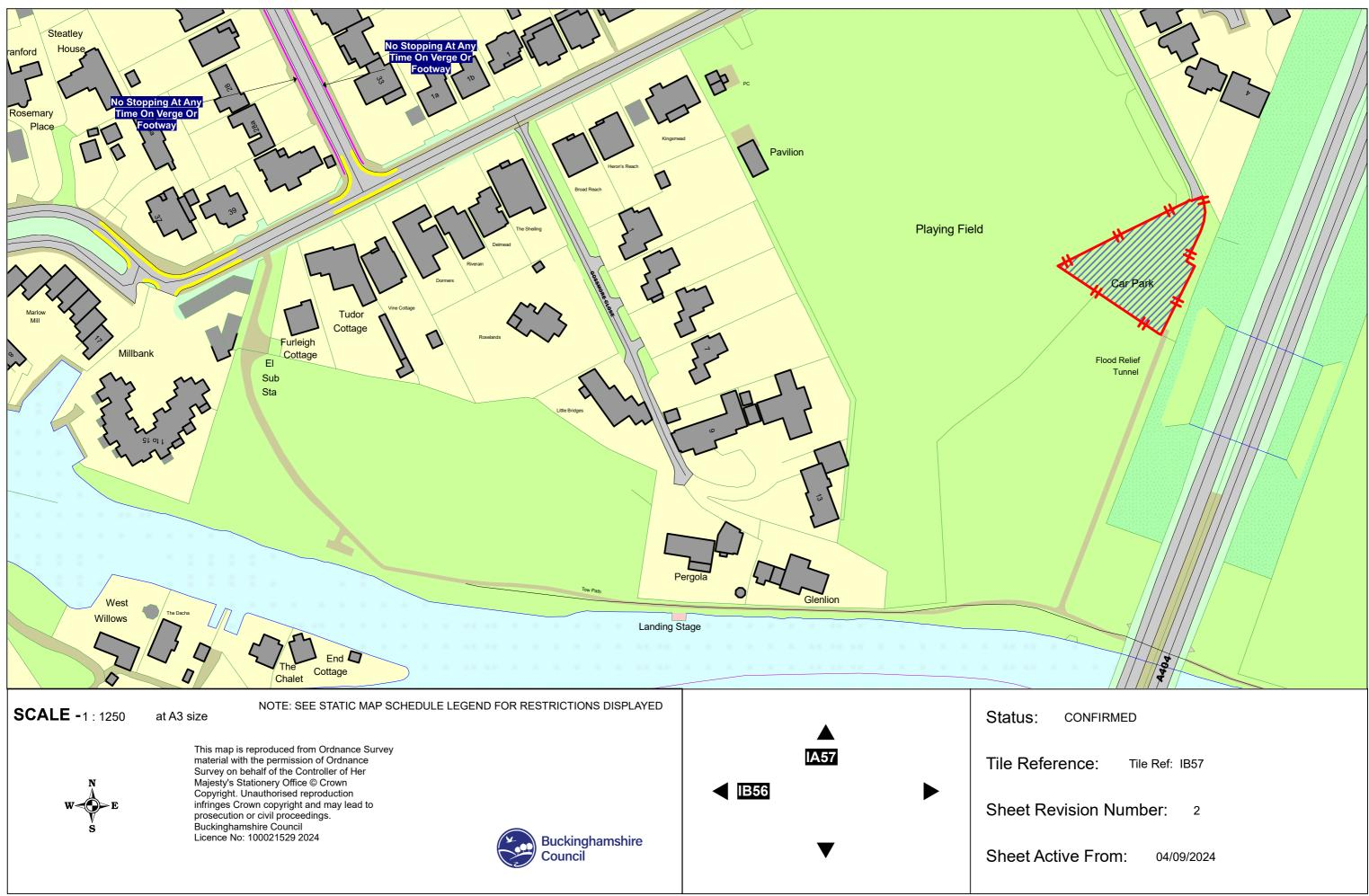


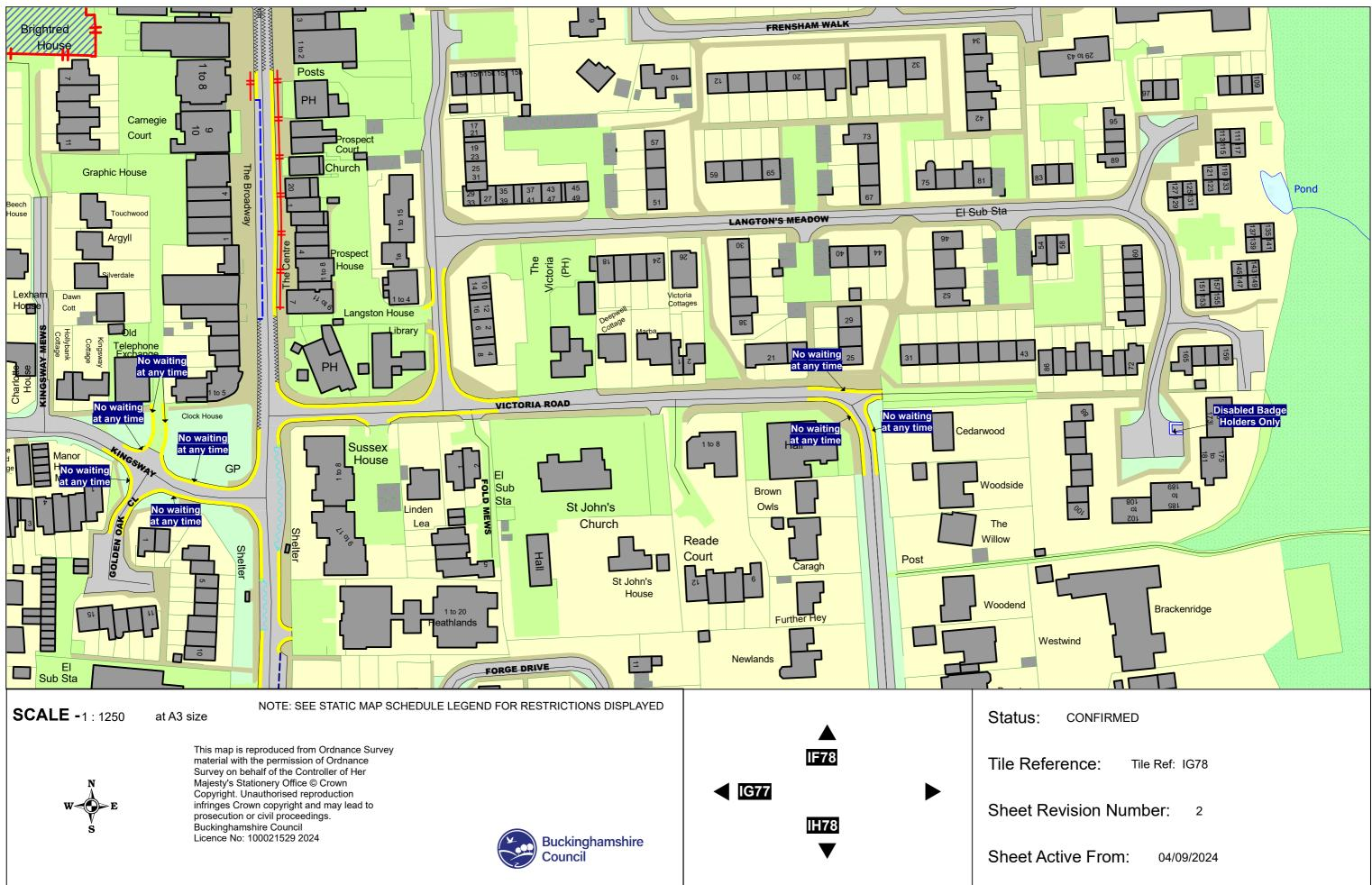






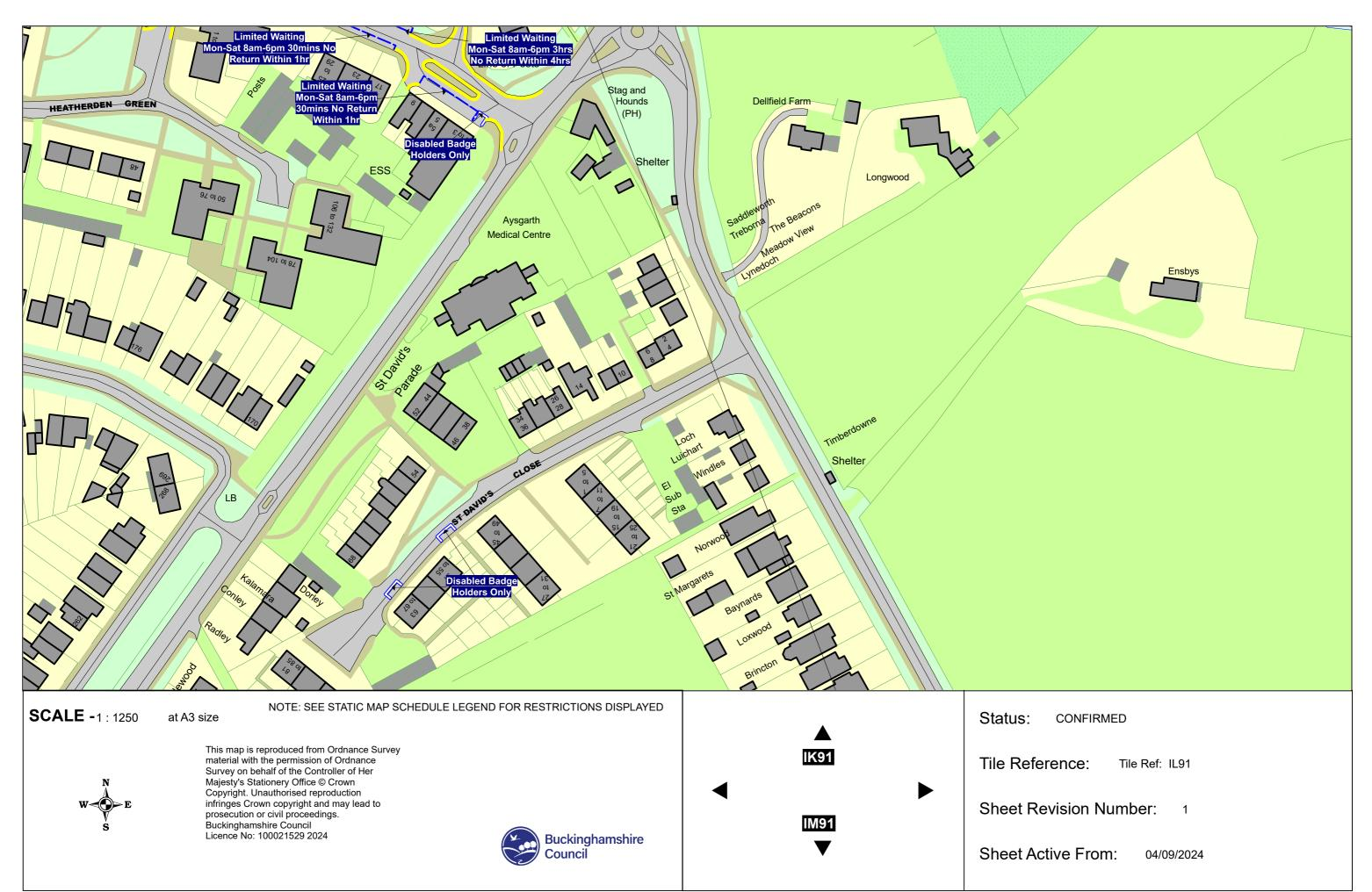


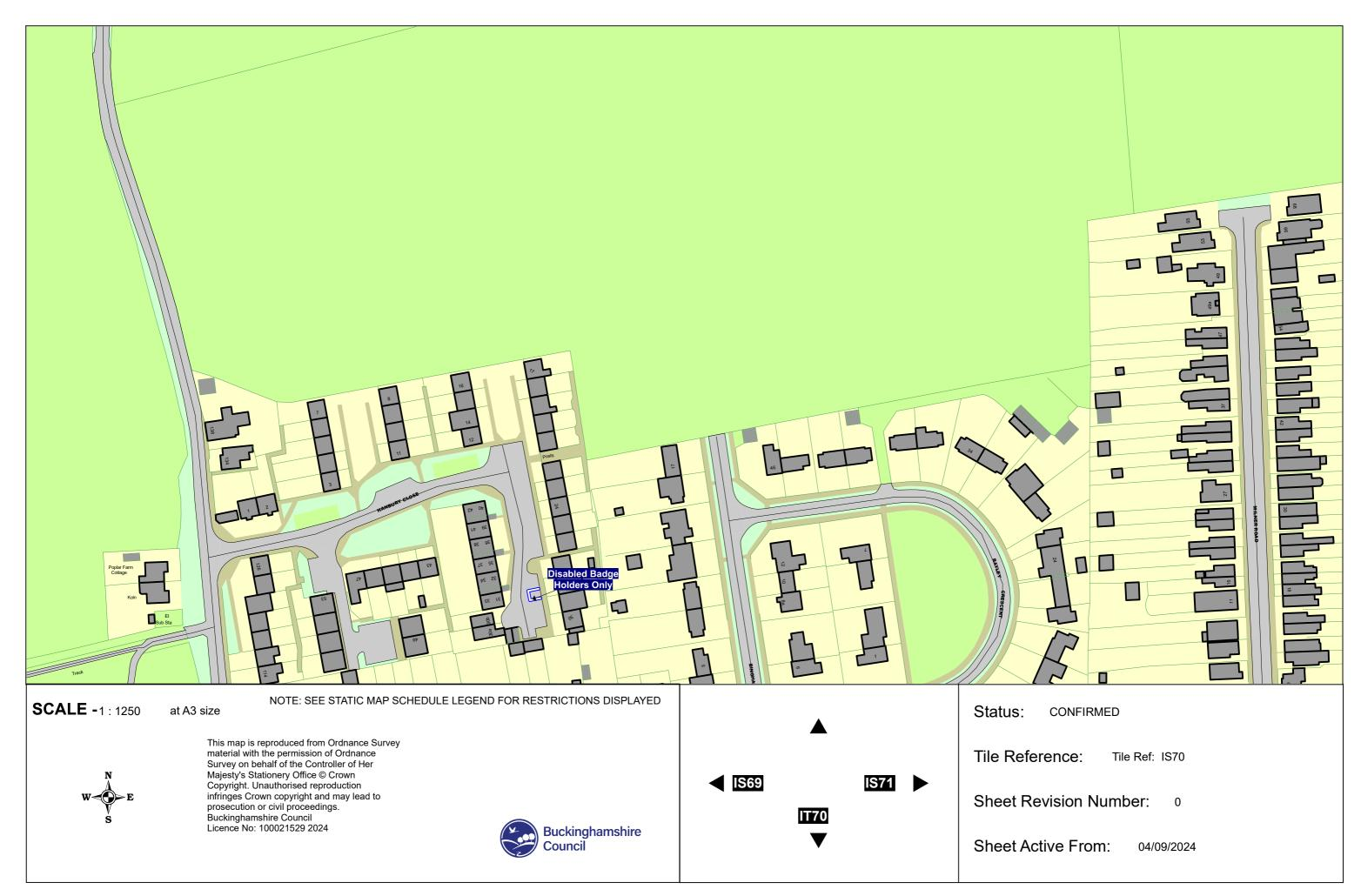




20 \Box 0 Spring Path (um) pain (um) \Diamond No Stopping On Main Carriageway ŔΒ Issues 1> 2 Wheel Paven 2 Wheel Pavemer Parking Limited Waiting Mon-Sat 8am-6pm 3hrs No Return Within 4hrs Furze Limited Waiting Ion-Sat 8am-6pm mins No Return Within 1hr NOTE: SEE STATIC MAP SCHEDULE LEGEND FOR RESTRICTIONS DISPLAYED **SCALE -**1 : 1250 at A3 size Status: This map is reproduced from Ordnance Survey IJ91 material with the permission of Ordnance Tile Reference: Survey on behalf of the Controller of Her Majesty's Stationery Office © Crown Copyright. Unauthorised reproduction infringes Crown copyright and may lead to prosecution or civil proceedings. Buckinghamshire Council Licence No: 100021529 2024 IL91 Buckinghamshire ▼ Council







BARN FIELD R 17 Π Croft House 32 33 P P 28 Milrose 0 Griffith House ROAD Cape Villas Whitelodge WIDECROFT Iver Village R Π Junior School Widecroft The Old Vicarage Little Woodle Orchard Bourne Cote Holmlea House $|\square$ ROAD 1 Ashlea П Fernlea Blue EI Elmlea STONECROFT AVENUE 138 Sub Sta Cedars L. 134 The Leas NOTE: SEE STATIC MAP SCHEDULE LEGEND FOR RESTRICTIONS DISPLAYED **SCALE -**1 : 1250 at A3 size Status: This map is reproduced from Ordnance Survey IT92 material with the permission of Ordnance

The Buckinghamshire Council (Prohibition of Waiting, Loading and Stopping) and (On-Street Parking Places) Order 2021

Copyright. Unauthorised reproduction infringes Crown copyright and may lead to prosecution or civil proceedings. Buckinghamshire Council Licence No: 100021529 2024

Survey on behalf of the Controller of Her Majesty's Stationery Office © Crown

Buckinghamshire Council

< IU91

IV92

Tile Reference:

IU93

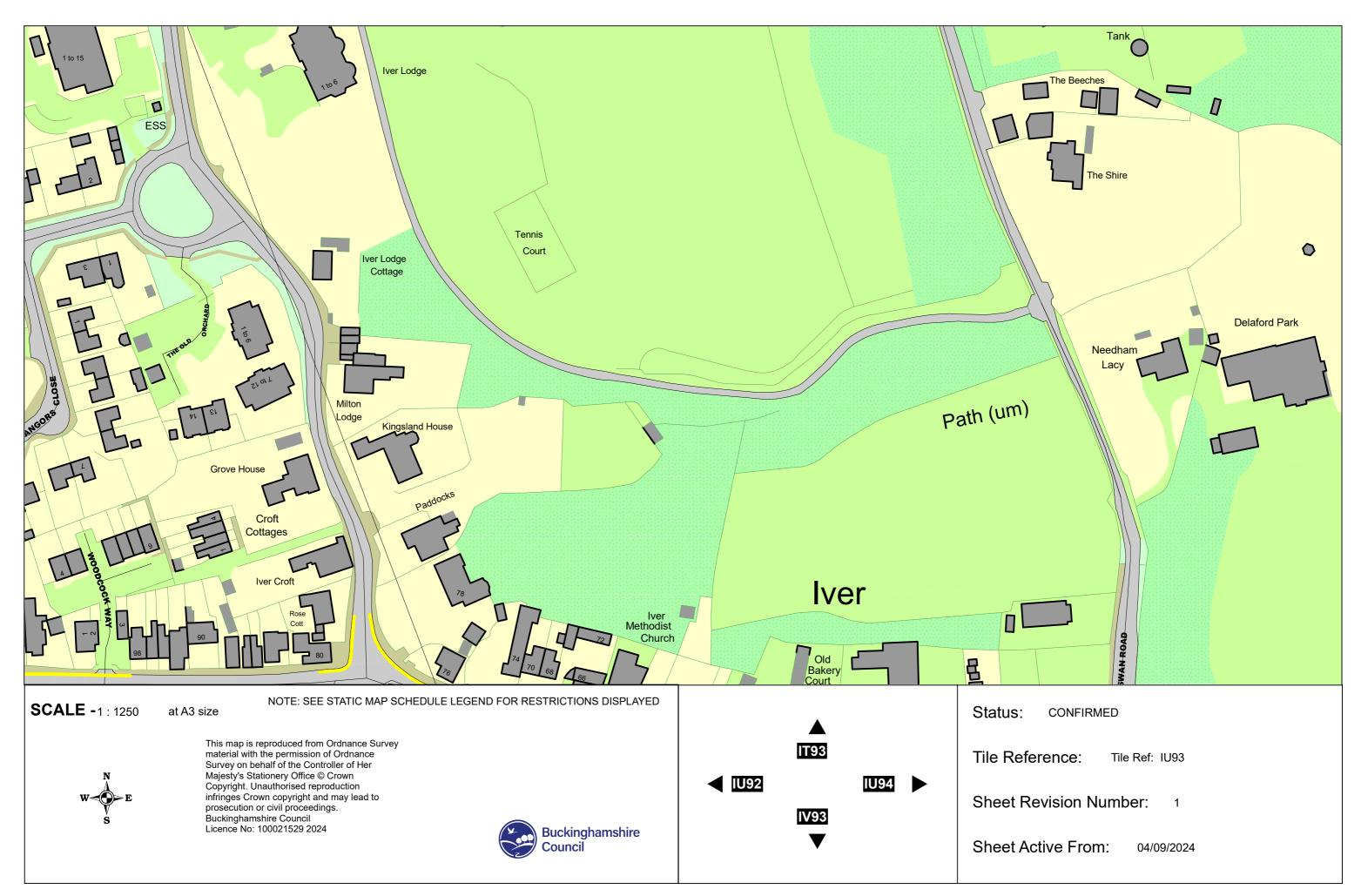
Sheet Revision Number: 1

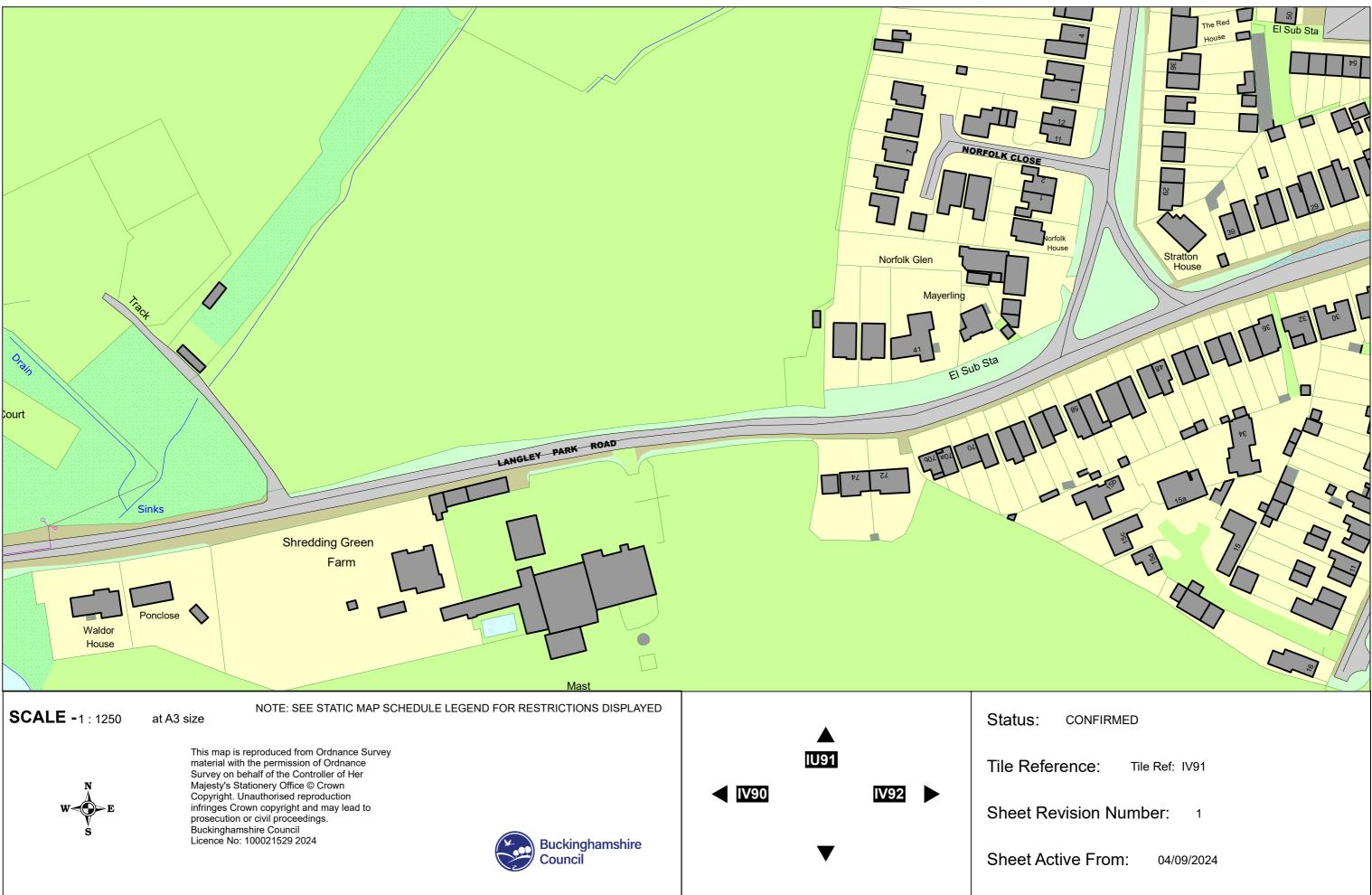




Tile Ref: IU92

Sheet Active From: 04/09/2024









The list of Map Tiles, which in conjunction with the Map Schedule Legend comprise the Map Schedule to this Order:

Tile Number	Revision Number
AB19	1
AB30	0
AC19	0
AC27	0
AC28	0
AC30	0
AC31	0
AC6	0
AD27	0
AD28	0
AD31	0
AE26	0
AE27	0
AE31	0
AE32	0
AE40	0
AF14	0
AF31	0
AF32	0
AF40	0
AG14	0
AG31	0
AG32	0
AG40	0
AG5	0
AH14	0
AH40	0
AH41	0
AH5	0
AH6	0
AH7	0
AH8	1
AI14	1
AI8	1
AI9	1
AJ10	1
AJ11	1
AK23	0
AN26	0

AP25	0
AQ25	0
AR24	0
AR25	1
AR47	0
AS24	0
AS25	0
AT24	0
AT25	0
AT27	0
AU24	0
AU25	1
AW17	0
AW18	0
AW19	0
AW24	0
AW64	0
AX17	0
AX18	0
AX56	0
AX64	0
AY13	0
AY14	0
AY15	0
AY16	0
AY17	0
AY63	0
AY64	0
AZ63	0
BA21	0
BA62	0
BA63	0
BB61	0
BB62	0
BC60	0
BC61	0
BD54	0
BD55	0
BD60	0
BE60	0

BF30	0
BF60	0
BF67	1
BG60	0
BG61	0
BG67	0
BH61	0
BH66	0
BH67	0
BI61	0
BI68	0
BI69	0
BJ61	0
BJ69	0
BK61	0
BK69	0
BK70	0
BL61	0
BM61	0
BM62	0
BN49	0
BN54	0
BN62	0
BN63	0
BO39	0
BO40	0
BO62	0
BO63	0
BO64	0
BP39	0
BP63	0
BP64	0
BQ39	0
BQ40	0
BQ63	0
BQ64	0
BR38	0
BR39	0
BR40	0
BR64	0
•	•

2000	
BS39	0
BS64	0
BT25	0
BT64	0
BT65	0
BU65	0
BV18	0
BV65	0
BW18	0
BW56	0
BW65	0
BX65	0
BY65	0
BZ65	0
CA65	0
CB64	0
CB65	0
CC64	0
CD23	0
CD64	0
CE64	0
CJ15	0
CK62	0
CL62	0
CM62	0
CR44	0
CS22	0
CT22	0
CV34	0
CV35	0
CW14	0
CW15	0
CW16	0
CW17	0
CX17	0
CX18	0
CX19	0
CX20	0
CX21	0
CY21	0
	0

The list of Map Tiles, which in conjunction with the Map Schedule Legend comprise the Map Schedule to this Order:

CY22	0
CY23	0
CY58	0
CY80	0
CZ23	0
DA24	0
DB24	0
DB25	0
DC25	0
DC26	0
DD26	0
DD27	0
DE27	0
DE28	0
DF28	0
DF29	0
DF30	0
DF31	0
DF32	0
DG30	0
DG32	0
DG34	0
DG70	0
DH29	0
DH34	0
DI34	0
DI35	0
DJ34	0
DK43	0
DL43	0
DL74	0
DL75	0
DL84	0
DM43	0
DM44	0
DN41	0
DN42	0
DN54	0
DO42	0
DO43	0

DO49	0
DP46	0
DP49	0
DP51	0
DP53	0
DQ44	0
DQ45	0
DQ46	0
DQ47	0
DQ48	0
DQ49	0
DQ50	0
DQ51	0
DR47	0
DR48	1
DR49	0
DR50	0
DR51	0
DR70	0
DS44	0
DS47	1
DS48	1
DS49	0
DS50	0
D\$51	0
DS52	0
DS74	0
DT45	0
DT46	0
DT47	1
DT48	1
DT49	1
DT50	0
DT51	0
DT52	0
DT74	0
DU45	0
DU46	0
DU48	1
DU49	2
	•

DU52 DU53 DU54	0 0 0 0 0 0 0
DU53 DU54	0 0 0
DU54	0 0
	0
DU61	
	0
DV45	
DV46	0
DV47	0
DV48	0
DV49	0
DV50	1
DV51	0
DV52	0
DV53	0
DV60	0
DV61	0
DW46	0
DW47	0
DW48	0
	0
DW50	0
DW51	0
DW52	0
DW54	0
DW55	0
DW60	0
DW62	0
DW63	0
DX46	0
DX47	0
DX48	0
DX49	0
DX50	0
DX51	0
DX52	0
DX53	0
DX54	0
DX55	0
DX60	0

-	
DX61	0
DX62	0
DX63	0
DX64	0
DY46	0
DY47	0
DY48	0
DY50	0
DY51	0
DY52	0
DY58	0
DY59	0
DY60	0
DY64	0
DZ50	0
DZ51	0
DZ64	0
EA43	0
EA51	0
EA52	0
EA54	0
EA60	0
EA61	0
EA64	0
EA65	0
EB13	0
EB48	0
EB49	0
EB50	0
EB51	1
EB52	0
EB60	1
EB61	1
EB62	1
EB65	0
EC13	0
EC49	0
EC50	1
EC62	0
EC65	0
	÷

The list of Map Tiles, which in conjunction with the Map Schedule Legend comprise the Map Schedule to this Order:

EC66	0
ED50	0
ED51	0
ED53	0
ED54	0
ED65	0
ED66	0
EE50	0
EE51	0
EE66	0
EE67	0
EF33	0
EF67	0
EG54	0
EG57	0
EG63	0
EH53	0
EH54	0
EH63	0
EI52	0
EI53	0
EI63	0
EJ63	0
EJ64	0
EK64	0
EL59	0
EL64	0
EM24	0
EM56	0
EM57	0
EM58	0
EM59	0
EM64	0
EN31	0
EN56	0
EN57	0
EN64	0
EO31	0
EO32	0
EO33	0
h	

EO34	0
EO56	0
EO64	0
EO65	0
EP31	0
EP32	0
EP33	0
EP56	0
EP57	0
EP59	0
EP65	0
EQ31	0
EQ32	0
EQ33	0
EQ57	0
EQ58	0
EQ59	1
EQ60	0
EQ65	0
ER33	0
ER57	0
ER58	1
ER59	1
ER60	1
ES58	0
ES59	1
ES60	1
ET58	0
ET59	1
EU15	0
EU16	0
EU58	1
EU59	0
EU61	0
EU62	0
EU63	0
EU64	0
EV54	0
EV55	0
EV59	0

EV600EW540EW600EW740EX540EY540EZ500EZ500EZ550EZ560FA540FA550FA550FA560FA570FB570FC570FC580FC810FD430FE430FF440FF470FF480FG480FG480FI460FI470FK480FK480FK480FK460FI470FI480FI480FI460FI470FI480FI460FI470FI480FI480FI460FI470FI480FI480FI470FI480FI480FI470FI480FI480FI480FI480FI480FI480FI480FI480FI480FI480FI480FI480FI480FI480		
EW60 0 EW74 0 EX54 0 EY54 0 EZ50 0 EZ54 0 EZ55 0 EZ56 0 FA54 0 FA55 0 FA56 0 FA57 0 FB55 0 FC57 0 FC58 0 FC81 0 FC43 0 FE43 0 FE44 0 FF47 0 FF48 0 FG49 0 FI46 0 FI47 0 FI48 0 FI47 0 FI48 0		0
EW74 0 EX54 0 EY54 0 EZ50 0 EZ54 0 EZ55 0 EZ56 0 FA54 0 FA55 0 FA56 0 FA57 0 FA57 0 FB57 0 FC57 0 FC58 0 FC81 0 FC81 0 FE43 0 FF47 0 FF48 0 FG48 0 FG48 0 FG48 0 FI46 0 FH47 0 FH48 0 FI46 0 FI47 0 FK48 0 FI47 0 FI48 0 FI47 0 FI48 0 FI47 0	EW54	0
EX54 0 EY54 0 EZ50 0 EZ54 0 EZ55 0 EZ56 0 FA54 0 FA55 0 FA56 0 FA57 0 FB55 0 FB57 0 FC57 0 FC58 0 FC81 0 FD43 0 FE43 0 FE44 0 FF47 0 FF48 0 FG48 0 FG48 0 FG48 0 FG48 0 FI46 0 FI47 0 FI48 0 FI47 0 FI48 0 FI47 0 FI48 0 FI47 0 FI48 0 FI47 0	EW60	0
EY54 0 EZ50 0 EZ54 0 EZ55 0 EZ56 0 FA54 0 FA55 0 FA56 0 FA57 0 FB55 0 FB57 0 FC81 0 FC81 0 FC43 0 FF43 0 FF43 0 FF48 0 FF48 0 FF48 0 FF48 0 FG49 0 FG48 0 FI47 0 FH47 0 FI48 0 FI48 0 FI48 0 FI47 0 FI48 0 FI47 0 FI48 0 FI47 0 FI48 0 FI47 0	EW74	0
EZ50 0 EZ54 0 EZ55 0 FA54 0 FA55 0 FA56 0 FA57 0 FB55 0 FB57 0 FC57 0 FC58 0 FC81 0 FE43 0 FF47 0 FF48 0 FG48 0 FG49 0 FG48 0 FG49 0 FI46 0 FI47 0 FI48 0 FG49 0 FG49 0 FI47 0 FI48 0 FI47 0 FI48 0 FI47 0 FI48 0 FI46 0 FI47 0 FI48 0 FI47 0 FI48 0 FI47 0 <td< td=""><td>EX54</td><td>0</td></td<>	EX54	0
EZ54 0 EZ55 0 FZ56 0 FA54 0 FA55 0 FA56 0 FA57 0 FB57 0 FC57 0 FC58 0 FC81 0 FE43 0 FF47 0 FF48 0 FG48 0 FG49 0 FG47 0 FG48 0 FG49 0 FG48 0 FI47 0 FH48 0 FI46 0 FI47 0 FK48 0 FI47 0 FK48 0 FI47 0 FI48 0 FI47 0 FI48 0 FI47 0 FI48 0 FI47 0 FI48 0 FI47 0 <td< td=""><td>EY54</td><td>0</td></td<>	EY54	0
EZ55 0 EZ56 0 FA54 0 FA55 0 FA56 0 FA57 0 FB57 0 FB57 0 FC57 0 FC58 0 FC81 0 FE43 0 FE43 0 FF47 0 FF48 0 FG48 0 FG49 0 FG48 0 FG47 0 FH48 0 FI46 0 FI47 0 FK48 0 FK48 0 FK48 0 FI47 0 FI48 0 FI47 0 <td< td=""><td>EZ50</td><td>0</td></td<>	EZ50	0
EZ56 0 FA54 0 FA55 0 FA56 0 FA57 0 FB57 0 FC57 0 FC57 0 FC58 0 FC41 0 FC58 0 FC58 0 FC43 0 FC43 0 FE43 0 FF47 0 FF48 0 FG48 0 FG48 0 FG47 0 FF48 0 FG49 0 FG48 0 FG49 0 FG47 0 FH48 0 FH47 0 FH48 0 FI46 0 FI47 0 FI48 0 FI47 0 FI48 0 FI47 0 FI48 0 FK46 0 <td< td=""><td>EZ54</td><td>0</td></td<>	EZ54	0
FA54 0 FA55 0 FA56 0 FA57 0 FB55 0 FB57 0 FC57 0 FC58 0 FC41 0 FD43 0 FD43 0 FE43 0 FE44 0 FF47 0 FF48 0 FG48 0 FG48 0 FG48 0 FG48 0 FH47 0 FH48 0 FH47 0 FH48 0 FI46 0 FI47 0 FI48 0 FI47 0 FI48 0 FI47 0 FI48 0 FI47 0 FI48 0 FI48 0 FI48 0 FI48 0 FI48 0 <td< td=""><td>EZ55</td><td>0</td></td<>	EZ55	0
FA55 0 FA56 0 FA57 0 FB57 0 FB57 0 FC57 0 FC58 0 FC41 0 FD43 0 FD43 0 FE43 0 FE43 0 FF47 0 FF48 0 FG48 0 FG48 0 FG48 0 FH47 0 FH48 0 FH48 0 FH48 0 FH48 0 FH48 0 FK46 0 <td< td=""><td>EZ56</td><td>0</td></td<>	EZ56	0
FA56 0 FA57 0 FB55 0 FB57 0 FC57 0 FC58 0 FC81 0 FD43 0 FE43 0 FE43 0 FF47 0 FF48 0 FG48 0 FG48 0 FH47 0 FH47 0 FH48 0 FH47 0 FH48 0 FH47 0 FH48 0 FH47 0 FH48 0 FI46 0 FI47 0 FI48 0 FI47 0 FI48 0 FI47 0 FI48 0 FI47 0 FI48 0 FI48 0 FI48 0 FI48 0 FI48 0 <td< td=""><td>FA54</td><td>0</td></td<>	FA54	0
FA57 0 FB55 0 FB57 0 FC57 0 FC58 0 FC81 0 FD43 0 FD43 0 FE47 0 FF48 0 FG48 0 FG48 0 FG48 0 FH47 0 FH48 0 FI46 0 FI48 0 FI46 0 FI47 0 FI48 0 FI48 0 FI48 0 FI48 0 FI48 0 FI48 0 FK46 0 <td< td=""><td>FA55</td><td>0</td></td<>	FA55	0
FB55 0 FB57 0 FC57 0 FC58 0 FC81 0 FD43 0 FD58 0 FE43 0 FF47 0 FF48 0 FG49 0 FG67 0 FH47 0 FH48 0 FI46 0 FI46 0 FI47 0 FI48 0 FK48 0 FK48 0 FK48 0 FI47 0 FI48 0 FI48 0 FI48 0 FK46 0 FK47 1 FK48 0 <td< td=""><td>FA56</td><td>0</td></td<>	FA56	0
FB57 0 FC57 0 FC58 0 FC81 0 FD43 0 FD58 0 FE43 0 FF47 0 FF48 0 FG48 0 FG49 0 FG67 0 FH47 0 FH48 0 FI46 0 FI46 0 FI47 0 FI48 0 FI46 0 FI47 0 FI48 0 FI48 0 FK46 0 FK47 1 FK48 0 FK47 0 FK47 0 FK47 0 <td< td=""><td>FA57</td><td>0</td></td<>	FA57	0
FC57 0 FC58 0 FC81 0 FD43 0 FD58 0 FE43 0 FF47 0 FF48 0 FG48 0 FG49 0 FG67 0 FH47 0 FH48 0 FI46 0 FI47 0 FI48 0 FI47 0 FK48 0 FI48 0 FI47 0 FI48 0 FI47 0 FI48 0 FI47 0 FI48 0 FI47 0 FI48 0 FK46 0 FK47 1 FK48 0 FK47 0 FK48 0 FK77 0 FL45 0	FB55	0
FC580FC810FD430FD580FE430FF470FF480FG480FG670FH470FH480FG490FG490FG490FH470FH480FH480FI460FI470FI480FJ470FJ480FK460FK460FK471FK480FK770FL450	FB57	0
FC81 0 FD43 0 FD58 0 FE43 0 FF47 0 FF48 0 FG48 0 FG49 0 FG67 0 FH48 0 FH47 0 FH47 0 FH48 0 FI46 0 FI47 0 FI48 0 FI48 0 FI47 1 FK46 0 FK46 0 FK47 1 FK48 0 FK47 1 FK48 0 FK47 0 FK45 0	FC57	0
FD43 0 FD58 0 FE43 0 FF47 0 FF48 0 FG48 0 FG49 0 FG67 0 FH47 0 FH47 0 FH47 0 FH48 0 FH47 0 FH48 0 FI46 0 FI47 0 FI48 0 FI47 0 FI48 0 FI47 0 FI48 0 FK46 0 FK46 0 FK47 1 FK48 0 FK47 1 FK48 0 FK77 0 FL45 0	FC58	0
FD58 0 FE43 0 FF47 0 FF48 0 FG48 0 FG49 0 FG67 0 FH47 0 FH47 0 FH47 0 FH48 0 FH47 0 FH48 0 Fl46 0 Fl47 0 Fl48 0 FJ47 0 FJ48 0 FK46 0 FK46 0 FK47 1 FK48 0 FK47 1 FK48 0 FK47 1 FK48 0 FK45 0	FC81	0
FE43 0 FF47 0 FF48 0 FG48 0 FG49 0 FG67 0 FH47 0 FH48 0 FH47 0 FH48 0 FI46 0 FI47 0 FI48 0 FJ47 0 FJ48 0 FJ48 0 FJ48 0 FJ48 0 FK46 0 FK46 0 FK47 1 FK48 0 FK77 0 FL45 0	FD43	0
FF47 0 FF48 0 FG48 0 FG49 0 FG67 0 FH47 0 FH48 0 FI46 0 FI47 0 FI48 0 FI47 0 FI48 0 FJ47 0 FJ48 0 FJ48 0 FK46 0 FK47 1 FK48 0 FK77 0 FL45 0	FD58	0
FF480FG480FG490FG670FH470FH480FI460FI470FI480FJ470FJ480FJ480FK460FK460FK471FK480FK770FL450	FE43	0
FG48 0 FG49 0 FG67 0 FH47 0 FH48 0 FI46 0 FI47 0 FI48 0 FJ47 0 FJ48 0 FJ48 0 FK46 0 FK48 0 FK47 1 FK48 0 FK77 0 FL45 0	FF47	0
FG49 0 FG67 0 FH47 0 FH48 0 Fl46 0 Fl47 0 Fl48 0 FJ47 0 FJ48 0 FJ47 0 FJ48 0 FK46 0 FK47 1 FK48 0 FK77 0 FL45 0	FF48	0
FG670FH470FH480FI460FI470FI480FJ470FJ470FJ480FK460FK471FK480FK770FL450	FG48	0
FH470FH480Fl460Fl470Fl480FJ470FJ470FK460FK460FK471FK480FK770FL450	FG49	0
FH480FI460FI470FI480FJ470FJ480FK460FK460FK471FK480FK770FL450	FG67	0
FI46 0 FI47 0 FI48 0 FJ47 0 FJ48 0 FK46 0 FK47 1 FK48 0 FK47 0 FK48 0 FK48 0 FK48 0 FK45 0	FH47	0
FI47 0 FI48 0 FJ47 0 FJ48 0 FK46 0 FK47 1 FK48 0 FK47 0 FK48 0 FK47 0 FK48 0 FK47 0 FK45 0	FH48	0
FI48 O FJ47 O FJ48 O FK46 O FK47 1 FK48 O FK77 O FL45 O	FI46	0
FJ47 0 FJ48 0 FK46 0 FK47 1 FK48 0 FK77 0 FL45 0	FI47	0
FJ48 O FK46 O FK47 1 FK48 O FK77 O FL45 O	-	0
FK46 0 FK47 1 FK48 0 FK77 0 FL45 0	FJ47	0
FK47 1 FK48 0 FK77 0 FL45 0	FJ48	0
FK48 0 FK77 0 FL45 0		0
FK77 0 FL45 0	FK47	1
FL45 0	FK48	0
	FK77	0
FL46 0		0
	FL46	0

FL47	1
FL48	0
FL76	0
FL77	0
FL78	0
FM45	0
FM46	0
FM40 FM47	0
FM76	1
FM77	1
FM78	0
FM79	0
FM80	0
FN46	0
FN46 FN47	0
	0
FN76	-
FN77	0
FN78	1
FN79	0
FO45	0
FO46	0
F077	0
F078	0
F079	0
FP64	0
FP76	0
FP77	0
FP78	1
FP79	0
FP83	0
FQ63	0
FQ64	0
FQ77	0
FQ78	0
FQ79	0
FR63	0
FR64	0
FR65	0
FR77	0
FR78	0

The list of Map Tiles, which in conjunction with the Map Schedule Legend comprise the Map Schedule to this Order:

FS63	0
FS64	0
FS65	0
FS77	0
FS78	0
FT60	0
FT63	0
FT64	0
FT65	1
FT77	0
FT78	0
FU60	0
FU61	0
FU64	0
FU65	0
FU78	0
FU79	0
FV60	0
FV65	0
FV78	0
FV79	0
FW50	0
FW72	0
FW79	0
FX50	0
FX77	0
FY50	0
FY51	0
FY77	0
FY79	0
FZ51	0
FZ53	0
FZ77	0
FZ79	0
GA77	0
GA79	0
GB77	0
GB78	0
GB79	0
GC51	0

GC52	0
GC65	0
GC77	0
GC78	0
GC79	0
GC80	0
GC81	1
GD77	0
GD78	0
GD79	0
GD80	1
GD81	0
GE77	0
GE78	0
GE79	0
GE80	1
GE81	0
GE84	0
GE89	0
GF48	1
GF78	0
GF79	0
GF80	0
GF81	0
GF83	0
GF84	0
GF85	0
GG77	0
GG78	0
GG79	0
GG80	0
GG81	0
GG83	1
GG84	0
GG85	0
GG86	0
GH45	0
GH76	0
GH77	1
GH78	0

GH79	0
GH80	0
GH81	0
GH83	0
GH84	0
GH85	0
GH86	0
GI58	0
GI65	0
GI67	0
GI76	0
GI77	1
GI78	0
GI79	0
GI80	0
GI84	0
GI85	0
GJ54	0
GJ65	0
GJ66	0
GJ77	0
GJ78	0
GJ79	0
GJ80	0
GJ83	0
GJ84	0
GJ85	0
GK60	0
GK76	0
GK77	0
GK84	0
GK85	0
GL43	0
GL63	0
GL76	0
GL84	0
GL85	0
GM36	0
GM63	0
GM64	0

	T
GM70	0
GM71	0
GM76	0
GN36	0
GN38	0
GN64	0
GP64	0
GQ43	0
GQ64	0
GR43	0
GR44	0
GR55	1
GR56	0
GR61	0
GR64	0
GR65	0
GS51	0
GS55	0
GS56	0
GS61	1
GS65	0
GT51	0
GT52	0
GT53	0
GT55	1
GT56	1
GT60	0
GT61	0
GT62	0
GT65	0
GT66	0
GU47	0
GU53	0
GU54	0
GU55	0
GU58	1
GU59	1
GU60	0
GU61	1
GU62	0
	~

The list of Map Tiles, which in conjunction with the Map Schedule Legend comprise the Map Schedule to this Order:

GU63	0
GV47	0
GV48	0
GV49	0
GV54	0
GV55	0
GV57	0
GV58	1
GV59	1
GV60	0
GV61	1
GV62	0
GV63	0
GV67	0
GW54	0
GW55	1
GW56	0
GW57	0
GW58	1
GW59	0
GW60	0
GW61	0
GW65	0
GW67	0
GW84	0
GX53	1
GX54	1
GX55	1
GX56	1
GX57	0
GX58	1
GX59	0
GX60	0
GX62	1
GX63	1
GX67	0
GX83	0
GX84	0
GY53	0
GY54	1

GY55	0
GY56	0
GY57	0
GY58	0
GY59	0
GY60	0
GY61	0
GY62	1
GY64	1
GY82	0
GY83	0
GY84	0
GZ52	0
GZ53	0
GZ54	1
GZ55	0
GZ56	1
GZ57	1
GZ58	0
GZ59	0
GZ60	0
GZ61	0
GZ62	0
GZ63	0
GZ64	1
GZ82	0
GZ84	0
HA53	0
HA54	0
HA55	0
HA57	0
HA58	0
HA59	0
HA60	0
HA61	0
HA62	0
HA63	0
HA64	0
HB53	1
HB54	0

HB55 0 HB56 1 HB57 1 HB58 0 HB60 0 HB61 0 HB62 0 HB63 0 HC53 0 HC54 0 HC55 0 HC56 0 HC57 0 HC61 0 HC62 0 HC63 0 HC63 0 HC63 0 HC63 0 HC55 0 HC63 0 HC73 0 HC86 0 HD55 0 HD56 0 HD58 0 HD61 1 HD62 1 HD63 1 HD73 0 HD73 0 HE47 0 HE48 0 HE55 0 HE56 0 HE57 1 <td< th=""><th></th><th></th></td<>		
HB57 1 HB58 0 HB59 0 HB60 0 HB61 0 HB62 0 HB63 0 HC53 0 HC54 0 HC55 0 HC56 0 HC57 0 HC61 0 HC62 0 HC63 0 HC63 0 HC55 0 HC63 0 HC63 0 HD54 1 HD55 0 HD56 0 HD58 0 HD61 1 HD62 1 HD63 1 HD73 0 HD73 0 HE47 0 HE48 0 HE55 0 HE56 0 HE57 1 HE58 0 HE59 0 HE59 0 <td>HB55</td> <td>0</td>	HB55	0
HB58 0 HB59 0 HB60 0 HB61 0 HB62 0 HB63 0 HC53 0 HC53 0 HC55 0 HC56 0 HC57 0 HC61 0 HC62 0 HC63 0 HC63 0 HC73 0 HC86 0 HD55 0 HD54 1 HD55 0 HD56 0 HD53 1 HD62 1 HD63 1 HD63 1 HD73 0 HD73 0 HE47 0 HE48 0 HE55 0 HE56 0 HE57 1 HE58 0 HE59 0	HB56	1
HB59 0 HB60 0 HB61 0 HB62 0 HB63 0 HC53 0 HC54 0 HC55 0 HC56 0 HC57 0 HC61 0 HC62 0 HC63 0 HC63 0 HC55 0 HC63 0 HC73 0 HC86 0 HD55 0 HD56 0 HD53 1 HD62 1 HD63 1 HD73 0 HD73 0 HE47 0 HE48 0 HE55 0 HE56 0 HE57 1 HE58 0 HE59 0 HE59 0	HB57	1
HB60 0 HB61 0 HB62 0 HB63 0 HC53 0 HC54 0 HC55 0 HC56 0 HC57 0 HC61 0 HC62 0 HC63 0 HC63 0 HC55 0 HC63 0 HC73 0 HC86 0 HD55 0 HD56 0 HD53 1 HD62 1 HD63 1 HD73 0 HD73 0 HE47 0 HE48 0 HE55 0 HE56 0 HE57 1 HE58 0 HE59 0 HE59 0	HB58	0
HB61 0 HB62 0 HB63 0 HC53 0 HC54 0 HC55 0 HC56 0 HC57 0 HC58 0 HC61 0 HC62 0 HC63 0 HC63 0 HC73 0 HC86 0 HD55 0 HD56 0 HD53 1 HD61 1 HD62 1 HD63 1 HD73 0 HE47 0 HE48 0 HE55 0 HE56 0 HE57 1 HE58 0 HE59 0 HE59 0	HB59	0
HB62 0 HB63 0 HC53 0 HC54 0 HC55 0 HC56 0 HC57 0 HC58 0 HC61 0 HC62 0 HC63 0 HC63 0 HC73 0 HC86 0 HD55 0 HD56 0 HD53 1 HD61 1 HD63 1 HD73 0 HE47 0 HE47 0 HE55 0 HE56 0 HE57 1 HE58 0 HE59 0 HE59 0	HB60	0
HB63 0 HC53 0 HC54 0 HC55 0 HC56 0 HC57 0 HC58 0 HC61 0 HC62 0 HC63 0 HC63 0 HC73 0 HC86 0 HD54 1 HD55 0 HD56 0 HD58 0 HD61 1 HD62 1 HD63 1 HD73 0 HE47 0 HE48 0 HE55 0 HE56 0 HE57 1 HE58 0 HE59 0 HE59 0	HB61	0
HC53 0 HC54 0 HC55 0 HC56 0 HC57 0 HC58 0 HC61 0 HC62 0 HC63 0 HC73 0 HC86 0 HD54 1 HD55 0 HD56 0 HD61 1 HD62 1 HD63 1 HD73 0 HE47 0 HE48 0 HE55 0 HE56 0 HE57 1 HE58 0 HE59 0	HB62	0
HC54 0 HC55 0 HC56 0 HC57 0 HC58 0 HC61 0 HC62 0 HC63 0 HC73 0 HC86 0 HD54 1 HD55 0 HD56 0 HD61 1 HD62 1 HD63 1 HD73 0 HE47 0 HE48 0 HE55 0 HE56 0 HE57 1 HE58 0 HE59 0	HB63	0
HC55 0 HC56 0 HC57 0 HC58 0 HC61 0 HC62 0 HC63 0 HC73 0 HC86 0 HD54 1 HD55 0 HD56 0 HD58 0 HD61 1 HD62 1 HD63 1 HD73 0 HD79 0 HE47 0 HE55 0 HE56 0 HE57 1 HE58 0 HE59 0	HC53	0
HC56 0 HC57 0 HC58 0 HC61 0 HC62 0 HC63 0 HC73 0 HC86 0 HD54 1 HD55 0 HD56 0 HD61 1 HD62 1 HD63 1 HD73 0 HE47 0 HE55 0 HE56 0 HE55 0 HE56 0 HE57 1 HE58 0 HE59 0 HE59 0	HC54	0
HC57 0 HC58 0 HC61 0 HC62 0 HC63 0 HC73 0 HC86 0 HD54 1 HD55 0 HD56 0 HD58 0 HD61 1 HD62 1 HD63 1 HD73 0 HD74 0 HE47 0 HE55 0 HE56 0 HE57 1 HE58 0 HE59 0 HE59 0	HC55	0
HC57 0 HC58 0 HC61 0 HC62 0 HC63 0 HC73 0 HC86 0 HD54 1 HD55 0 HD56 0 HD58 0 HD61 1 HD62 1 HD63 1 HD73 0 HD74 0 HE47 0 HE55 0 HE56 0 HE57 1 HE58 0 HE59 0 HE59 0	HC56	0
HC58 0 HC61 0 HC62 0 HC63 0 HC73 0 HC86 0 HD54 1 HD55 0 HD56 0 HD61 1 HD62 1 HD63 1 HD73 0 HD79 0 HE47 0 HE55 0 HE55 0 HE56 0 HE57 1 HE58 0 HE59 0		0
HC62 0 HC63 0 HC73 0 HC86 0 HD54 1 HD55 0 HD56 0 HD58 0 HD61 1 HD62 1 HD63 1 HD73 0 HD86 0 HE47 0 HE55 0 HE55 0 HE56 0 HE57 1 HE58 0 HE59 0		0
HC63 0 HC73 0 HC86 0 HD54 1 HD55 0 HD56 0 HD58 0 HD61 1 HD62 1 HD63 1 HD73 0 HE47 0 HE48 0 HE55 0 HE56 0 HE57 1 HE58 0 HE59 0	HC61	0
HC73 0 HC86 0 HD54 1 HD55 0 HD56 0 HD58 0 HD61 1 HD62 1 HD63 1 HD73 0 HD79 0 HE47 0 HE55 0 HE54 0 HE55 0 HE56 0 HE57 1 HE58 0 HE59 0	HC62	0
HC86 0 HD54 1 HD55 0 HD56 0 HD58 0 HD61 1 HD62 1 HD63 1 HD73 0 HD79 0 HE47 0 HE55 0 HE55 0 HE56 0 HE57 1 HE58 0 HE59 0	HC63	0
HD54 1 HD55 0 HD56 0 HD58 0 HD61 1 HD62 1 HD63 1 HD73 0 HD79 0 HE47 0 HE55 0 HE55 0 HE57 1 HE58 0 HE59 0	HC73	0
HD55 0 HD56 0 HD58 0 HD61 1 HD62 1 HD63 1 HD73 0 HD79 0 HE47 0 HE55 0 HE56 0 HE57 1 HE58 0 HE59 0	HC86	0
HD56 0 HD58 0 HD61 1 HD62 1 HD63 1 HD63 0 HD73 0 HD79 0 HD86 0 HE47 0 HE55 0 HE56 0 HE57 1 HE58 0 HE59 0	HD54	1
HD58 0 HD61 1 HD62 1 HD63 1 HD73 0 HD79 0 HD86 0 HE47 0 HE54 0 HE55 0 HE56 0 HE57 1 HE58 0 HE59 0	HD55	0
HD61 1 HD62 1 HD63 1 HD73 0 HD79 0 HD86 0 HE47 0 HE54 0 HE55 0 HE57 1 HE58 0 HE59 0	HD56	0
HD62 1 HD63 1 HD73 0 HD79 0 HD86 0 HE47 0 HE48 0 HE54 0 HE55 0 HE56 0 HE57 1 HE58 0 HE59 0	HD58	0
HD63 1 HD73 0 HD79 0 HD86 0 HE47 0 HE47 0 HE54 0 HE55 0 HE56 0 HE57 1 HE58 0 HE59 0	HD61	1
HD73 0 HD73 0 HD79 0 HD86 0 HE47 0 HE47 0 HE54 0 HE55 0 HE56 0 HE57 1 HE58 0 HE59 0	HD62	1
HD790HD860HE470HE480HE540HE550HE560HE571HE580HE590HE620	HD63	1
HD86 0 HE47 0 HE48 0 HE54 0 HE55 0 HE56 0 HE57 1 HE58 0 HE59 0 HE62 0	HD73	0
HE47 0 HE48 0 HE54 0 HE55 0 HE56 0 HE57 1 HE58 0 HE59 0 HE62 0	HD79	0
HE48 0 HE54 0 HE55 0 HE56 0 HE57 1 HE58 0 HE59 0 HE62 0	HD86	0
HE54 0 HE55 0 HE56 0 HE57 1 HE58 0 HE59 0 HE62 0	HE47	0
HE55 0 HE56 0 HE57 1 HE58 0 HE59 0 HE62 0	HE48	0
HE56 0 HE57 1 HE58 0 HE59 0 HE62 0	HE54	0
HE57 1 HE58 0 HE59 0 HE62 0	HE55	0
HE58 0 HE59 0 HE62 0	HE56	0
HE59 0 HE62 0	HE57	1
HE62 0	HE58	0
	HE59	0
HE63 0	HE62	0
•	HE63	0

HE64	0
HE72	0
HE72 HE73	0
HE74	0
HE79	0
HF47	0
HF54	0
HF55	0
HF57	1
HF58	0
HF59	0
HF63	0
HF64	0
HF65	0
HF66	0
HF72	0
HF73	0
HF74	0
HF79	0
HG53	0
HG54	1
HG55	1
HG56	0
HG57	0
HG58	0
HG63	0
HG64	0
HG65	0
HG66	0
HG71	0
HG72	0
HG73	0
HG74	0
HG75	0
HG79	0
HG84	0
HG87	0
HH53	0
HH54	0
HH55	0

The list of Map Tiles, which in conjunction with the Map Schedule Legend comprise the Map Schedule to this Order:

HH56	0
HH64	0
HH65	0
HH66	0
HH72	0
HH73	0
HH74	0
HH75	0
HH83	0
HH84	0
HH85	1
HH86	0
HI65	0
HI66	0
HI71	0
HI72	0
HI73	0
HI74	0
HI75	1
HI76	0
HI83	0
HI85	0
HI86	0
HJ65	0
HJ66	0
HJ72	0
HJ73	0
HJ74	0
HJ75	0
HJ76	0
HJ85	0
HJ86	0
НК63	0
НК66	0
НК70	0
HK73	0
НК74	1
HK75	0
НК76	0
HK85	0

НК86	0
HL64	1
HL65	1
HL68	0
HL70	0
HL71	0
HL73	0
HL74	0
HL75	0
HL76	1
HL86	1
HL93	0
HM64	0
HM65	0
HM67	0
HM70	0
HM71	0
HM72	0
HM73	0
HM74	0
HM75	0
HM76	0
HM77	0
HM78	0
HM93	0
HN65	0
HN67	0
HN68	0
HN78	0
HN79	0
HN80	0
HN85	0
HN86	0
HN93	0
HO65	1
HO68	1
HO80	0
H081	0
HO85	0
HO86	1

HO87 HO93 HP65 HP68 HP81 HP82 HP83 HP85 HP86 HP87 HP92	0 0 0 0 0 0 0 0 0
HP65 HP68 HP81 HP82 HP83 HP85 HP86 HP87 HP92	0 0 0 0 0
HP68 HP81 HP82 HP83 HP85 HP86 HP87 HP92	0 0 0 0
HP81 HP82 HP83 HP85 HP86 HP87 HP92	0 0 0
HP82 HP83 HP85 HP86 HP87 HP92	0 0
HP83 HP85 HP86 HP87 HP92	0
HP85 HP86 HP87 HP92	
HP86 HP87 HP92	0
HP87 HP92	
HP92	1
	1
	0
HP93	0
HQ68	0
HQ83	0
HQ84	0
HQ85	0
HQ86	1
HQ87	1
HQ92	0
HQ93	0
HR68	0
HR85	1
HR86	1
HR87	1
HR93	0
HR94	0
HS55	0
HS68	0
HS86	1
HS87	1
HS88	0
HS94	0
HT64	0
HT86	1
HT87	1
HT93	0
HT94	0
HU65	1
HU67	0
HU86	1

HU87	1
HU93	0
HU94	0
HV55	0
HV56	0
HV57	0
HV58	1
HV62	0
HV64	0
HV65	1
HV67	0
HV86	0
HV93	0
HV94	0
HW55	0
HW56	0
HW57	0
HW58	1
HW62	0
HW64	0
HW65	1
HW66	0
HW86	1
HW87	0
HW93	0
HX55	0
HX56	0
HX57	0
HX58	1
HX64	0
HX65	0
HX84	0
HX90	0
HX93	0
HY54	0
HY55	0
HY56	1
HY57	0
HY58	1
HY64	0
	-

The list of Map Tiles, which in conjunction with the Map Schedule Legend comprise the Map Schedule to this Order:

HY65	1
HY90	0
HY91	0
HY92	0
HY93	0
HZ55	0
HZ56	1
HZ57	1
HZ58	1
HZ74	0
HZ76	0
HZ77	0
HZ78	0
HZ87	0
HZ93	0
IA54	0
IA55	0
IA56	2
IA57	1
IA58	0
IA72	0
IA74	0
IA77	0
IA78	0
IA93	0
IA94	0
IA95	1
IB54	0
IB55	0
IB56	0
IB57	1
IB74	0
IB77	0
IB78	0
IB94	0
IB95	1
IC65	0
IC74	0
IC77	0
IC78	0

IC94	1
IC95	1
ID65	0
ID74	0
ID77	0
ID78	0
ID82	0
ID83	0
ID84	0
ID85	0
ID86	0
ID94	0
ID95	0
ID96	0
IE42	0
IE43	0
IE73	0
IE74	0
IE77	0
IE78	0
IE94	0
IE95	0
IE96	0
IF42	0
IF43	0
IF50	0
IF73	0
IF74	0
IF77	1
IF78	1
IF85	0
IF93	0
IF94	0
IF95	0
IF96	0
IG43	0
IG74	0
IG77	0
IG78	1
IG82	0

IG85	0
IG86	0
IG88	0
IG89	0
IG93	0
IG95	0
IG96	0
IH73	0
IH74	0
IH77	0
IH78	0
IH86	0
IH87	0
IH88	0
IH89	0
IH92	0
IH93	0
IH96	1
1146	0
1147	0
1173	0
1174	0
1175	0
1176	0
77	0
1182	2
1187	0
1188	0
1192	0
IJ47	0
IJ74	0
IJ75	0
IJ76	0
IJ77	0
IJ81	2
IJ82	2
IJ83	0
1386	0
IJ87	0
1507	

IJ92	0
IK47	0
IK74	0
IK75	0
IK76	0
IK77	0
IK81	2
IK83	0
IK86	0
IK87	0
IK91	0
IL47	0
IL73	0
IL74	0
IL75	0
IL76	0
IL78	0
IL85	0
IL86	0
IL91	0
IM73	0
IM74	0
IM75	0
IM83	0
IM86	0
IN77	0
IN78	0
IN83	0
IN86	0
IN87	0
IN91	0
1071	0
1072	0
1073	0
1074	0
1077	0
1078	0
1083	0
IO86	0
1087	0

The list of Map Tiles, which in conjunction with the Map Schedule Legend comprise the Map Schedule to this Order:

1089	1
1091	0
IP71	0
IP72	0
IP78	0
IP83	0
IP87	1
IP88	1
IP89	1
IQ72	0
IQ82	0
IQ83	0
IQ86	0
IQ87	1
IQ89	1
IR72	0
IR83	0
IR84	0
IR86	1
IR87	1
IR89	1
IS66	0
IS67	0
IS71	0
IS84	0
IS86	1
IS87	0
1589	1
IT66	0
IT70	0
IT71	0
IT83	0
IT84	0
IT86	1
IT87	0
IT89	1
IU66	0
IU69	0
IU70	0
IU83	0

IU85	1
IU86	1
IU89	0
IU92	0
IU93	0
IV69	0
IV70	0
IV85	0
IV86	0
IV89	0
IV91	0
IV92	0
IV93	1
IW86	0
IY68	0
IZ68	0
IZ69	0
IZ86	0
JA69	0
JA86	0
JA92	0
JA93	1
JB69	0
JB71	0
JB92	0
JB93	0
JB94	0
JC69	0
JC70	0
JC71	0
JC92	0
JC93	0
JC94	0
JD70	0
JD71	0
JD72	0
JD92	0
JD93	0
JE70	0
JE72	0
	-

JE73	0
JE92	0
JE93	0
JF72	0
JF73	0
JF74	0
JG72	0
JH72	0
JH73	0
JI73	0
K19	0
L19	0
M19	0
N19	0
019	0
P19	0
Q19	0
R19	0
S19	0

Permit Parking Zones and Areas

Column 1	Column 2	Column 3	Column 4	Column 5
Permit Identifier	Type of Parking Control	Area Name	Days of Operation	Hours of Operation (Permitted Hours)
AM1	Permit Parking Zones or Areas	Zone AM1	As specified in the Map Schedule or on sign plates in the vicinity of parking places or at the entrance and within parking areas.	As specified in the Map Schedule or on sign plates in the vicinity of parking places or at the entrance and within parking areas.
AM2	Permit Parking Zone or Area	Zone AM2	As Zone AM1	As Zone AM1
AM3	Permit Parking Zone or Area	Zone AM3	As Zone AM1	As Zone AM1
AM4	Permit Parking Zone or Area	Zone AM4	As Zone AM1	As Zone AM1
AM5	Permit Parking Zone or Area	Zone AM5	As Zone AM1	As Zone AM1
AY1	Permit Parking Zone or Area	Zone AY1	As Zone AM1	As Zone AM1
AY2	Permit Parking Zone or Area	Zone AY2	As Zone AM1	As Zone AM1
AY3	Permit Parking Zone or Area	Zone AY3	As Zone AM1	As Zone AM1
AY4	Permit Parking Zone or Area	Zone AY4	As Zone AM1	As Zone AM1
AY5	Permit Parking Zone or Area	Zone AY5	As Zone AM1	As Zone AM1
AY6	Permit Parking Zone or Area	Zone AY6	As Zone AM1	As Zone AM1
AY7	Permit Parking Zone or Area	Zone AY7	As Zone AM1	As Zone AM1
AY8	Permit Parking Zone or Area	Zone AY8	As Zone AM1	As Zone AM1
AY9	Permit Parking Zone or Area	Zone AY9	As Zone AM1	As Zone AM1
AY10	Permit Parking Zone or Area	Zone AY10	As Zone AM1	As Zone AM1
AY11	Permit Parking Zone or Area	Zone AY11	As Zone AM1	As Zone AM1
AY12	Permit Parking Zone or Area	Zone AY12	As Zone AM1	As Zone AM1
BC1	Permit Parking Zone or Area	Zone BH1	As Zone AM1	As Zone AM1
BH1	Permit Parking Zone or Area	Zone BH1	As Zone AM1	As Zone AM1
BK1	Permit Parking Zone or Area	Zone BK1	As Zone AM1	As Zone AM1
BU1	Permit Parking Zone or Area	Zone BU1	As Zone AM1	As Zone AM1
CH1	Permit Parking Zone or Area	Zone CH1	As Zone AM1	As Zone AM1
CH2	Permit Parking Zone or Area	Zone CH2	As Zone AM1	As Zone AM1
CH3	Permit Parking Zone or Area	Zone CH3	As Zone AM1	As Zone AM1
CH4	Permit Parking Zone or Area	Zone CH4	As Zone AM1	As Zone AM1
CP1	Permit Parking Zone or Area	Zone CP1	As Zone AM1	As Zone AM1
CP2	Permit Parking Zone or Area	Zone CP2	As Zone AM1	As Zone AM1
CP3	Permit Parking Zone or Area	Zone CP3	As Zone AM1	As Zone AM1
CS1	Permit Parking Zone or Area	Zone CS1	As Zone AM1	As Zone AM1
FC1	Permit Parking Zone or Area	Zone FC1	As Zone AM1	As Zone AM1
GC1	Permit Parking Zone or Area	Zone GC1	As Zone AM1	As Zone AM1
GC2	Permit Parking Zone or Area	Zone GC2	As Zone AM1	As Zone AM1
GM1	Permit Parking Zone or Area	Zone GM1	As Zone AM1	As Zone AM1
GM2	Permit Parking Zone or Area	Zone GM2	As Zone AM1	As Zone AM1
GM3	Permit Parking Zone or Area	Zone GM3	As Zone AM1	As Zone AM1
GM4	Permit Parking Zone or Area	Zone GM4	As Zone AM1	As Zone AM1
HW1	Permit Parking Zone or Area	Zone HW1	As Zone AM1	As Zone AM1
HW2	Permit Parking Zone or Area	Zone HW2	As Zone AM1	As Zone AM1

Column 1	Column 2	Column 3	Column 4	Column 5
Permit Identifier	Type of Parking Control	Area Name	Days of Operation	Hours of Operation (Permitted Hours)
HW3	Permit Parking Zone or Area	Zone HW3	As Zone AM1	As Zone AM1
HW4	Permit Parking Zone or Area	Zone HW4	As Zone AM1	As Zone AM1
HW5	Permit Parking Zone or Area	Zone HW5	As Zone AM1	As Zone AM1
HW6	Permit Parking Zone or Area	Zone HW6	As Zone AM1	As Zone AM1
HW8	Permit Parking Zone or Area	Zone HW8	As Zone AM1	As Zone AM1
HW9	Permit Parking Zone or Area	Zone HW9	As Zone AM1	As Zone AM1
HW10	Permit Parking Zone or Area	Zone HW10	As Zone AM1	As Zone AM1
LC1	Permit Parking Zone or Area	Zone LC1	As Zone AM1	As Zone AM1
LC2	Permit Parking Zone or Area	Zone LC2	As Zone AM1	As Zone AM1
ML1	Permit Parking Zone or Area	Zone ML1	As Zone AM1	As Zone AM1
PE1	Permit Parking Zone or Area	Zone PE1	As Zone AM1	As Zone AM1
PR1	Permit Parking Zone or Area	Zone PR1	As Zone AM1	As Zone AM1
PR2	Permit Parking Zone or Area	Zone PR2	As Zone AM1	As Zone AM1
RP1	Permit Parking Zone or Area	Zone RP1	As Zone AM1	As Zone AM1
WH1	Permit Parking Zone or Area	Zone WH1	As Zone AM1	As Zone AM1
Х	Permit Parking Zone or Area	Zone X	As Zone AM1	As Zone AM1

Permit Parking Zones and Areas

Column 1	Column 2	Column 3		Column 4
Permit Zones	Roads	Eligible P	Eligible Properties	
Zone AM1	Station Road, Amersham	Odd No. 115-1	Odd No. 115-123, 127 only	
Zone AM2	Pineapple Road, Amersham	All Odd	All Even	
	Orchard End Avenue, Amersham	All Odd	All Even	
	Mulberry Close, Amersham	All Odd	All Even	
	Pear Tree Clos, Amersham	All Odd	All Even	
	School Lane, Old Amersham	No. 1 to	12 only	
	White Lion Road, Amersham	No. 71 and	d 73 only	
Zone AM3	Bois Lane, Chesham Bois	No. 2, 4, 6, 8, 10, 12, 14, 16 and Anne's Corner No. 1, 3 & 5 only		
Zone AM4	Mitchell Walk, Amersham	All households and businesses		
Zone AM5	School Lane, Amersham	No. 1	to 12	
Zone AY1	Park Street, Aylesbury	South of Stocklake to the Canal		
	Stocklake, Aylesbury	From Park Street to Pembroke Road		
Zone AY2	Bicester Road, Aylesbury	From Buckingham Road to Northern Roa		
Zone AY3	Alexander Road, Aylesbury	All Odd	All Even	
	Crown Leys, Aylesbury	All Odd	All Even	

Column 1	Column 2 Column 3		ımn 3	Column 4
Permit Zones	Roads	Eligible F	Eligible Properties	
	Fleet Street, Aylesbury	All Odd	All Even	
	Havelock Street, Aylesbury	All Odd	All Even	
	New Street, Aylesbury	All Odd	All Even	
Zone AY4	Buckingham Road, Aylesbury	From New Street	to Waddon Chase	
	Dunsham Lane, Aylesbury	All properti	es excluded	
	Gowers Field, Aylesbury	All Odd	All Even	
	Lansdowne Road, Aylesbury	All Odd	All Even	
	Little Close, Aylesbury	All Odd	All Even	
Zone AY5	Davies Close, Aylesbury	All Odd	All Even	
	Friarage Road, Aylesbury	All Odd	All Even	
	Friarscroft Way, Aylesbury	All Odd	All Even	
	Gatehouse Road, Aylesbury	All Odd	All Even	
	Goodwin Road, Aylesbury	All Odd	All Even	
	Mill Way, Aylesbury	All Odd	All Even	
	Mount Street, Aylesbury	All Odd	All Even	
	Oxford Road, Aylesbury	All Odd	All Even	
	Palmer Avenue, Aylesbury	All Odd	All Even	
	Riley Close, Aylesbury	All Odd	All Even	
_		Т <u>–</u>		
Zone AY6	Bierton Road, Aylesbury		et to Tindal Road	
	Cambridge Street, Aylesbury	All Odd	All Even	
	Eastern Street, Aylesbury	All Odd	All Even	
	Mill Street, Aylesbury	All Odd	All Even	

Column 1	Column 2	Column 3		Column 4 Notes
Permit Zones	Roads	Eligible Properties		
	Norfolk Terrace, Aylesbury	All Odd	All Even	
	Park Street, Aylesbury	North from Norfolk Terrace up to Cambridge Street		
	Rothesay Close, Aylesbury	All Odd	All Even	
	St Johns Road, Aylesbury	All Odd	All Even	
	St Johns Street, Aylesbury	All Odd	All Even	
	Stirling Avenue, Aylesbury	All Odd	All Even	
Zone AY7	Albion Street, Aylesbury	All Odd	All Even	
	Beaconsfield Road, Aylesbury	All Odd	All Even	
	Brookside Terrace, Aylesbury	All Odd	All Even	
	Coronation Villas, Aylesbury	All Odd	All Even	
	Croft Road, Aylesbury	All Odd	All Even	
	High Street, Aylesbury	All Odd	All Even	
	Highbridge Road, Aylesbury	All Odd	All Even	
	Highbridge Walk, Aylesbury	All Odd	All Even	
	Hilda Wharf, Aylesbury	All Odd	All Even	
	Kings Road, Aylesbury	All Odd	All Even	
	Laural Way, Aylesbury	All Odd	All Even	
	Old Brewary Close, Aylesbury	All Odd	All Even	
	Princes Road, Aylesbury	All Odd	All Even	
	Queens park, Aylesbury	All Odd	All Even	
	Redwood Drive, Aylesbury	All Odd	All Even	
	Walton Road, Aylesbury	All Odd	All Even	
	Walton Street, Aylesbury	All Odd	All Even	

Column 1	Column 2	Colu	mn 3	Column 4
Permit Zones	Roads	Eligible Properties		Notes
	Walton Terrace, Aylesbury	All Odd	All Even	
	William Harding Close, Aylesbury	All Odd	All Even	
	Willowbridge Terrace, Aylesbury	All Odd	All Even	
Zone AY8	Bailey's Court, Aylesbury	All Odd	All Even	
	Bourbon Street, Aylesbury	All Odd	All Even	
	Castle Street, Aylesbury	All Odd	All Even	
	Church Street Aylesbury	All Odd	All Even	Including the Chantry
	Granville Place, Aylesbury	All Odd	All Even	
	Granville Street, Aylesbury	All Odd	All Even	
	Kingsbury, Aylesbury	No. 8A and 10A only.		
	Nelson Terrace, Aylesbury	All Odd	All Even	
	Parsons Fee, Aylesbury	All Odd	All Even	
	Pebble Lane, Aylesbury	All Odd	All Even	
	Rickfords Hill, Aylesbury	All Odd	All Even	
	Ripon Street, Aylesbury	All Odd	All Even	
	St Mary's Square, Aylesbury	All Odd	All Even	
	St Mary's Row, Aylesbury	All Odd	All Even	
	Silver Street, Aylesbury	All Odd	All Even	
	Temple Square, Aylesbury		es excluded	
	Temple Street, Aylesbury	All Odd	All Even	
	Whitehall Street, Aylesbury	All Odd	All Even	
Zone AY9	California, Aylesbury	All Odd	All Even	

d Street, Aylesbury borough Road, Aylesbury rdale Close, Aylesbury dent Road, Aylesbury on Road, Aylesbury eshoe Crescent, Beaconsfield e Heart Meadow, Beaconsfield	All Odd All Odd All Odd from 1 to 45 (odd No. 43 an All Odd	All Even All Even All Even All Even d numbers only) d 48 only All Even	Notes
rdale Close, Aylesbury dent Road, Aylesbury on Road, Aylesbury eshoe Crescent, Beaconsfield	All Odd All Odd from 1 to 45 (odd No. 43 an All Odd	All Even All Even d numbers only) d 48 only	
rdale Close, Aylesbury dent Road, Aylesbury on Road, Aylesbury eshoe Crescent, Beaconsfield	All Odd from 1 to 45 (odd No. 43 an All Odd	All Even d numbers only) nd 48 only	
dent Road, Aylesbury on Road, Aylesbury eshoe Crescent, Beaconsfield	from 1 to 45 (odd No. 43 an All Odd	d numbers only) nd 48 only	Including Plue Drogen Vard
dent Road, Aylesbury on Road, Aylesbury eshoe Crescent, Beaconsfield	from 1 to 45 (odd No. 43 an All Odd	d numbers only) nd 48 only	Including Plue Drogen Vard
eshoe Crescent, Beaconsfield	No. 43 an All Odd	nd 48 only	Including Plue Drogon Vard
eshoe Crescent, Beaconsfield	All Odd	-	Including Plue Drogon Vard
*		All Even	Including Plue Dragon Vard
*			
	All Odd	All Even	
·			
ch Street, Burnham	All Odd	All Even	Schedule 5, Note 3, Residents are no entitled to visitor vouchers.
end Court, Buckingham			
Macmanus Drive, Buckingham	North End Court re	etirement housing	Residents and staff only
gdon Road, Chesham	26, 30, 32, 34	, 38 & 40 only	Schedule 5, Note 3
	ch Street, Burnham end Court, Buckingham Macmanus Drive, Buckingham gdon Road, Chesham	end Court, Buckingham 9, 11, 13, 14, 15, 16 Macmanus Drive, Buckingham North End Court r	Inend Court, Buckinghamflats 1 to 18 and (numbers 1, 2, 3, 4, 5, 7, 9, 11, 13, 14, 15, 16, 17, 18, 20, 22 & 24)Macmanus Drive, BuckinghamNorth End Court retirement housing

Column 1	Column 2	Colu	mn 3	Column 4
Permit Zones	Roads	Eligible P	roperties	Notes
Zone CH2	Bellingdon Road, Chesham	77, 79, 81, 83, 106, 108, 109, 110, 111, 114, 120, 127, 128, 129, 142, 146, 148, 152, 154, 156, 158, & 162 only		Schedule 5, Note 3
	Broad Street, Chesham	22 to 32, 44 to 48, 54 to 1	to 64, 68, 74a & 76	Schedule 5, Note 3
	Higham Road, Chesham	All Odd	All Even	Schedule 5, Note 3
	Sunnyside Road, Chesham	All Odd	All Even	Schedule 5, Note 3
				·
Zone CH3	Albert Road, Chesham	No. 1	only	
	Bellingdon Road, Chesham	All Odd	All Even	
	Broad Street, Chesham	35 to 43, 55 to 77, 11		
		159, 162 & 1to 6 The Kiln		
	Franchise Street, Chesham	All Odd	All Even	
	Gladstone Road, Chesham	All Odd	All Even	
	Lindo Close, Chesham	All Odd	All Even	
	Park Road, Chesham	All Odd	All Even	
	Queens Road, Chesham	All Odd	All Even	
	Stanley Avenue, Chesham	All Odd	All Even	
	Townsend Road, Chesham	All Odd	All Even	
	Treachers Close, Chesham	All Odd	All Even	
	Upper Gladstone Road, Chesham	All Odd	All Even	
	Upper Meadow, Chesham	All Odd	All Even	
	Victoria Road, Chesham	All Odd	All Even	
	Webb Close, Chesham	All Odd	All Even	
	Wesley Hill, Chesham	All Odd	All Even	

Column 1	Column 2	Colur	nn 3	Column 4
Permit Zones	Roads	Eligible P	roperties	Notes
			· =	1
Zone CH4	Germain Street, Chesham	All Odd	All Odd All Even	
		T		
Zone CP1	Lower Road, Chalfont St Peter	No. 68 to 84 Evens only		
	Pinetree Close, Chalfont St Peter	All households		
		-		
Zone CP2	Hither Meadow	No. 1 to 15 only		
	1			
Zone CP3	Lower Road, Chalfont St Peter	No. 68 to 84A	No. 68 to 84A Evens only	
Zone CS1	Ellwood Rise, Chalfont St Giles	All households		
Zone FC1	Beeches Road, Farnham Common	No. 1 to	7 only	
	1			
Zone GC1	West Common, Gerrards Cross	No. 1 to 4 Langs	tone Villas only	Schedule 5, Note 2
				1
Zone GC2	Packhorse Road, Gerrards Cross	No. 67a, 67b, 73a, 73		
		81a o	oniy	
7		NI 00 404 400		
Zone GM1	High Street, Great Missenden	No. 99, 101, 103 Wheelers Yard and		Schedule 5, Note 3
Zone GM2	Church Street Creat Missandar	All Odd	All Even	Sobodulo 5. Noto 2
	Church Street, Great Missenden		-	Schedule 5, Note 3
	The Square, Great Missenden	All Odd	All Even	

Column 1	Column 2	Colu	mn 3	Column 4
Permit Zones	Roads	Eligible F	Properties	Notes
Zone GM3	Aylesbury Road, Great Missenden	No. 1 to 16 Mobwell Terrace only		
			· · · -	
Zone GM4	Hobbshill Road, Great Missenden	All Odd	All Even	
	Misbourne Drive, Great Missenden	All Odd	All Even	
	Whitefield Lane, Great Missenden	All Odd	All Even	
Zone HW1	Dull and Link Weamha			
	Bull Lane, High Wycombe	All Odd	All Even	
	Castle Place, High Wycombe	All Odd	All Even	
	Castle Street, High Wycombe	All Odd	All Even	
	Church Street, High Wycombe	All Odd	All Even	
	Cornmarket, High Wycombe	Falcon Pub Flat only		
	Corporation Street, High Wycombe	All Odd	All Even	
	Dovecot Road, High Wycombe	Eastern Arm only		
	Frogmoor, High Wycombe	All Odd	All Even	
	High Street, High Wycombe	All Odd	All Even	Excluding the flats of Queen Victoria Road and High Street
	Oxford Street, High Wycombe	East of A	Arch Way	
	Paul's Row, High Wycombe	All Odd	All Even	
	Priory Road, High Wycombe	From the railway	bridge southwards	
	White Hart Street, High Wycombe	All Odd	All Even	
Zone HW2	Baker Street, High Wycombe	All Odd	All Even	
	Bellfield Road, High Wycombe	All Odd	All Even	
	Bellfield Road West, High Wycombe	All Odd	All Even	

Column 1	Column 2	Colu	ımn 3	Column 4
Permit Zones	Roads	Eligible Properties		Notes
	Bridge Street, High Wycombe	All Odd	All Even	
	Bridle Gate, High Wycombe	All Odd	All Even	
	Brook Street, High Wycombe	All Odd	All Even	
	Cedar Terrace, High Wycombe	All Odd	All Even	
	Desborough Avenue, High Wycombe	From a point level with the northern edge of Colville Road to its junction with West Wycombe Road		
	Desborough Road, High Wycombe	edge of Desboroug	rith the eastern kerb h Avenue eastwards sborough Avenue	
	Desborough Street, High Wycombe	All Odd	All Even	
	Dovecot Road, High Wycombe	Western	arm only	
	East Richardson Street, High Wycombe	All Odd	All Even	
	George Street, High Wycombe	All Odd	All Even	
	Kitchener Road, High Wycombe	All Odd	All Even	
	Lily's Walk, High Wycombe	All Odd	All Even	
	Loakes Road, High Wycombe	All Odd	All Even	
	Mendy Street, High Wycombe	All Odd	All Even	
	Nutfield Lane, High Wycombe	All properti	es excluded	
	Nutfield Street, High Wycombe	All Odd	All Even	
	Oakridge Road, High Wycombe	Desborough Stree	ern kerb edge of t to its junction with ombe Road	

olumn 1	Column 2	Colur	nn 3	Column 4
Permit Zones	Roads	Eligible P	Eligible Properties	
	Oxford Road, High Wycombe	All Odd	All Even	
	Oxford Street, High Wycombe	All Odd	All Even	
	Plumer Road, High Wycombe	All Odd	All Even	
	Queen Alexandra Road, High Wycombe	All Odd	All Even	
	Rutland Street, High Wycombe	All Odd	All Even	
	Shaftsbury Street, High Wycombe	All Odd	All Even	
	Suffield Road, High Wycombe	All Odd	All Even	
	Victoria Street, High Wycombe	All Odd	All Even	
	Wendover Street, High Wycombe	All Odd	All Even	
	West End Road, High Wycombe	All Odd	All Even	
	West End Street, High Wycombe	All Odd	All Even	
	West Richardson Street, High Wycombe	All Odd	All Even	
	West Wycombe Road, High Wycombe	From a point 20 m western kerb edge of point level with the w Desborough Avenu level with the wes Desborough Avenue Oxford	Oakridge Road to a estern kerb edge of e and from a point tern kerb edge of e to its junction with	
	Westbourne Street, High Wycombe	All Odd	All Even	
Zone HW3	Abbey Way, High Wycombe	From its junction wit edge of Marlow		

olumn 1	Column 2	Colur	nn 3	Column 4
Permit Zones	Roads	Eligible P	roperties	Notes
	Amersham Hill, High Wycombe	From the northern kerb edge of Priory Road southwards		
	Aveling Road, High Wycombe	All Odd	All Even	
	Benjamin Road, High Wycombe	All Odd	All Even	
	Conegra Road, High Wycombe	All Odd	All Even	
	Crendon Street, High Wycombe	All Odd	All Even	
	Duke Street, High Wycombe	All Odd	All Even	
	Easton Street, High Wycombe	All Odd	All Even	
	Easton Terrace, High Wycombe	All Odd	All Even	
	Gordon Road, High Wycombe	From its junction with the eastern kerb edge of Slater Street westwards and western arm from its junction with Totteridge Avenue westwards		
	Hampden Road, High Wycombe	All Odd	All Even	
	Harlow Road, High Wycombe	All Odd	All Even	
	Hughenden Road, High Wycombe	Even fron	n 4 to 18	
	London Road, High Wycombe	From its junction wir edge of Queens Roa Easton Street a	d to its junction with	
	Lucas Road, High Wycombe	From its junction wi south		
	Parsonage Close, High Wycombe	All Odd	All Even	
	Peterborough Avenue, High Wycombe	All Odd	All Even	

Column 1	Column 2	Colui	nn 3	Column 4
Permit Zones	Roads	Eligible P	roperties	Notes
	Priory Avenue, High Wycombe	All Odd	All Even	
	Priory Road, High Wycombe	From the railway b	oridge northwards	
	Queen Street, High Wycombe	All Odd	All Even	
	Queens Road, High Wycombe	All Odd	All Even	
	Rectory Avenue, High Wycombe	All Odd	All Even	
	Roberts Road, High Wycombe	All Odd	All Even	
	Saffron Road, High Wycombe	All Odd	All Even	
	Slater Street, High Wycombe	All Odd	All Even	
	Station Road, High Wycombe	All Odd	All Even	
	Stuart Road, High Wycombe	All Odd	All Even	
	Temple End, High Wycombe	All Odd	All Even	
	The Greenway, High Wycombe	All Odd	All Even	
	Totteridge Avenue, High Wycombe	No. 52 to	93 only	Excluding Sovereign Court
	Totteridge Road, High Wycombe	From its junction westwards and from eastern kerb edge westw	its junction with the of Slater Street	
	Townfield Road, High Wycombe	All Odd	All Even	
Zone HW4	Fennels Road, High Wycombe	Including all the flats		
	Grapevine Close, High Wycombe	All Odd	All Even	 Residents are entitled to 50 visito vouchers per year, not per quarter
	Kings Road, High Wycombe	All Odd	All Even	- vouchers per year, not per quarte
	London Road, High Wycombe	No. 662, 664 a	ind 664a only	1

Column 1	Column 2	Colu	ımn 3	Column 4
Permit Zones	Roads	Eligible Properties		Notes
Zone HW5	Fair Ridge, High Wycombe	All Odd	All Even	
	Foxleigh, High Wycombe	All Odd	All Even	
	The Spinney, High Wycombe	All Odd	All Even	
Zone HW6	Tennyson Road, High Wycombe	All Odd	All Even	
Zone HW8	Blenheim Road, High Wycombe	Businesses with an address listed in column 2		Schedule 5, Note 4
	Coronation Road, High Wycombe			Schedule 5, Note 4
	Halifax Road, High Wycombe			Schedule 5, Note 4
	Lancaster Road, High Wycombe			Schedule 5, Note 4
	Lincoln Road, High Wycombe			Schedule 5, Note 4
	Stirling Road, High Wycombe			Schedule 5, Note 4
	Turnpike Road, High Wycombe			Schedule 5, Note 4
	Wellington Road, High Wycombe			Schedule 5, Note 4
	All Private roads on the Cressex Business Park			Schedule 5, Note 4
Zone HW9	Desborough Road, High Wycombe			Schedule 5, Note 5
		<u> </u>		
Zone HW10	Hughenden Road, High Wycombe	176,178, 180, 181, 188A, 188B, 190, 1	, 172A, 172B, 174, 182, 185, 186, 188, 92 Flats 1 to 4, 193, 197 only	

Column 1	ımn 1 Column 2 Column 3		mn 3	Column 4
Permit Zones	Roads	Eligible P	roperties	Notes
Zone LC1	Chalfont Avenue, Little Chalfont	All Odd	All Even	Schedule 5, Note 2
Zone LC2	Beel Close, Little Chalfont	No. 1 to 12 and	d 30 to 37 only	
		·		
Zone ML1	Crown Road, Marlow	All Odd	All Even	
	St Peter Street, Marlow	All Odd	All Even	
Zone PE1	Elm Road, Penn	Victoria Cottages No	0. 1, 2, 3, 4, 5, 6 & 7	
Zone PR1	Angood Close, Princes Risborough	All Odd	All Even	
	Fairway, Princes Risborough	All Odd	All Even	
	Poppy Road, Princes Risborough	All Odd	All Even	
	Station Road, Princes Risborough	All Odd	All Even	
	Willow Way, Princes Risborough	All Odd	All Even	
	Wycombe Road, Princes Risborough	No. 18, 20, 22, 24,	19, 21, 23, 38 only	
Zone PR2	Berndene Rise, Princes Risborough	No. 1 to	10 only	
	Elmdale Gardens, Princes Risborough	No. 1 to	43 only	
Zone RP1	Bathurst Walk, Iver	All Odd	All Even	
	Old Slade Lane, Iver	All Odd	All Even	
	Richings Way, Iver	All Odd	All Even	
	Somerset Way, Iver	All Odd	All Even	
	St James Walk, Iver	All Odd	All Even	

Column 1	Column 2	Column 3		Column 4
Permit Zones	Roads	Eligible Properties		Notes
	Syke Clun, Iver	All Odd All Even		
	Syke Ings, Iver	All Odd	All Even	
	Thorney Mill Road, Iver	All Odd	All Even	
	Wellesley Avenue, Iver	All Odd	All Even	
Zone WH1	Church Grove, Wexham	All Odd	All Even	
	Church Lane Service Road, Wexham	All Odd	All Even	
	Grangewood, Wexham	All Odd	All Even	
		l		
Zone X	Ellesborough Road, Wendover	National Trust maint	enance vehicles only	
Schedule 5 Not	es:			
Note 1 - Permit	eligibility and numbers of permits issued are subj	ect to the provisions of this	Order and the Councils permit sch	neme terms and conditions.
	ne permit and 200 visitor permits per household.			
Note 3 - Only tv	vo permits and 200 visitor permits per household.			
Note 4 - Busine	ss permits only.			
	ss permits only. ss permits and business visitor permits.			
Note 5 - Busines		n attending school near roa	d). Note 7 Only two permits per ho	ousehold and no visitor permit.
Note 5 - Busines Note 6 - School	ss permits and business visitor permits.	-	nd). Note 7 Only two permits per ho	ousehold and no visitor permit.